

#### **AGENDA**

**Project Background** 

Purpose of the Meeting

**Master Plan Process** 

Site Context

Site Assessment and Conditions Review

**Next Steps** 

**Questions / Comments** 



## THE PROJECT

- An important first step in considering existing and future uses of the park.
- A Master Plan has not been undertaken in over 30 years





#### WHAT IS THE PURPOSE OF A MASTER PLAN?


The Master Plan is an important planning tool for shaping our parks and provides the opportunity to:



Frame a planning vision'



 Allow ideas to be heard



 Set a direction for future works

Essentially ... A 'blueprint' for future park improvement projects and careful allocation of funding



#### PROJECT MASTER PLAN PROCESS

WE ARE HERE

MILESTONE		ANTICIPATED TIMELINE
<i>Initiate</i> the project	,	Winter 2018
<b>Compile</b> inventory / analysis, existing conditions, site history		Spring 2019
Generate criteria for success		Spring 2019
Establish vision / goals / objectives		Spring 2019
Develop and evaluate alternative design concepts		Summer 2019
Select preferred Master Plan design concept		Summer / Fall 2019
<b>Prepare</b> Master Plan report		Winter 2019
Adopt the Master Plan (Public Works Committee)		Spring 2020



## **COMMUNITY OUTREACH**



Advisory Group Meetings



Surveys



'Pop-up' Display at community

Meetings

**Public** 

events



WalkingTour



Website Updates



#### COMMUNITY OUTREACH – PRELIMINARY FEEDBACK

FEBRUARY 2019: HAMILTON BULLDOGS HOCKEY GAME; LIME RIDGE MALL WINTER WALK

Add drinking fountains **Enjoy the views** Wedding photos Use native plants Patio with a view Picnic tables Add a playground More seating areas A place to kick a ball **Pedestrian connection over Jolley Cut** Beautiful garden displays Ice skating rink **Tourist destination** Improve trail lighting **Better pathway connections** Watching fireworks Improve parking Dog park Music in the park



#### **KEY OUTCOMES**

#### The Master Plan report will include:

- Guidelines for open space planning and park management;
- Park design concept;
- Action plans to guide future capital improvements;
- High level capital project cost estimates



## STUDY AREA / PLANNING CONTEXT

- 7.53 ha (18.6 ac) in size
- City-Wide park designation
- Cultural Heritage Landscape
- Straddles Wards 7 and 8



#### PARK SPACES

# **Park Segments** Lower City – Mountain Pedestrian Linkage West Parking Lot / Open Lawn Escarpment Pathways / Display Gardens / Open Lawn **Grass Median** Pavilion / East Parking Lot / Bruce Trail Connection












**Varying Topography** 

































**ENVIRONMENTAL SERVICES – Landscape Architectural Services** 











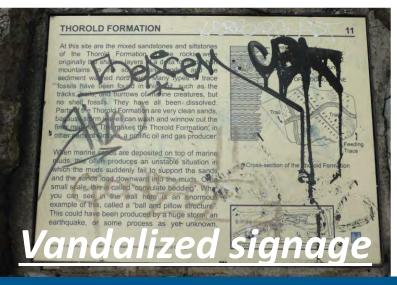


















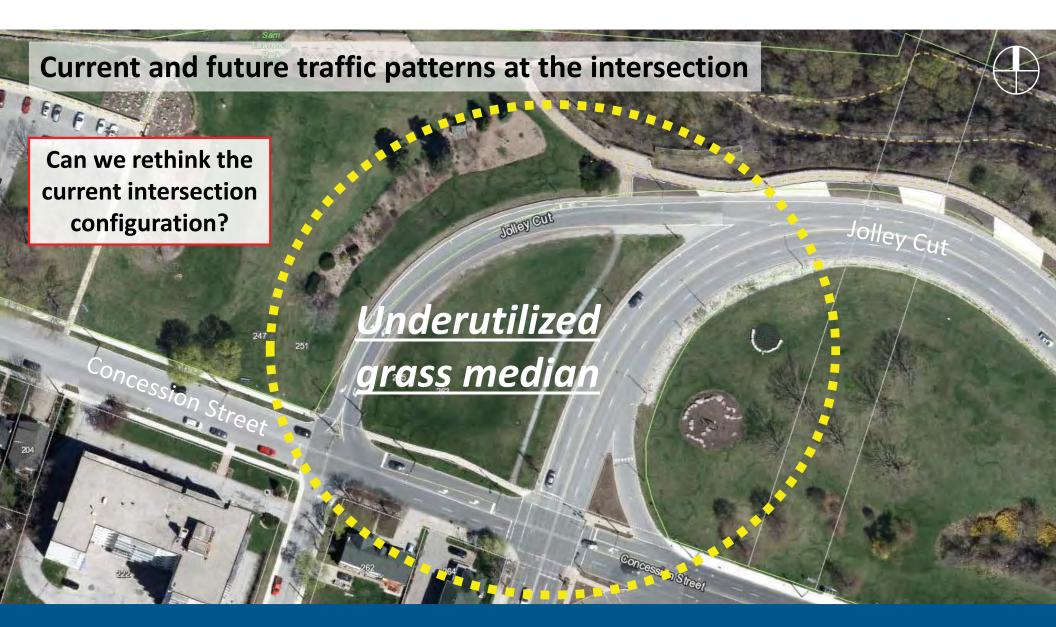














#### OTHER ISSUES AND CONCERNS

#### Other issues to address

New Facilities?

Barrier-free Design

Tourism / Tour Bus Parking?

Park Safety

Views / Vistas

Parking / Vehicular Circulation

Historic Integrity

Active /
Passive Open
Space

Wayfinding /
Pedestrian
Circulation



#### OTHER ISSUES AND CONCERNS

Others? ...

... we want to hear from you!







www.hamilton.ca/SamLawrencePark





#### **NEXT STEPS**

#### **SPRING 2019:**



- User survey
- Advisory Group meetings
- Park walking tour early May

#### **SUMMER 2019:**





- Pop-up display booth at summer festivals
  - Review park design concept alternatives
  - Select a preferred park design concept





## THANK YOU

John Vandriel, BLA, MCIP RPP Landscape Architectural Services Environmental Services Johnathan.Vandriel@hamilton.ca

#### PARK SPACES

#### **Park Segments**

Lower City – Mountain Pedestrian Linkage

West Parking Lot / Open Lawn Escarpment Pathways / Display Gardens / Open Lawn **Grass Median** Pavilion / East Parking Lot / Bruce Trail Connection



#### ISSUES / CONCERNS

#### **Discussion Topics / Questions:**

- Failure of walkways: inaccessible, safety concerns
- Escarpment slope stability: safety concerns, geotechnical concerns
- Park features (lighting, signage, furnishings) at end of life-cycle
- Does the park remain a park for 'passive' uses? Is there a need for more active uses? (playground, dog park, programmed field space?)
- Does the park need new facilities? (public washrooms, storage space, tour bus turning loop?)
- How can we better-connect spaces through pedestrian circulation?
- Can we rethink the Jolley Cut / Concession Street intersection?

