



Highway 5 – Grindstone Creek Bridge Utility Relocation Class Environmental Assessment and Conceptual Design

Appendix D – 1

Public Information Centre #1

Notice of Commencement

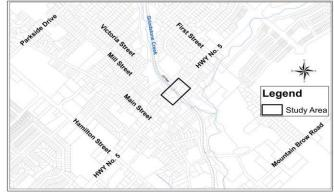
November 2015



Highway 5 Grindstone Creek Bridge Utility Relocation Schedule "B" Class Environmental Study

Project Background

The City of Hamilton has initiated a Schedule 'B' Class Environmental Assessment (EA) study for the Highway 5 Grindstone Creek Utility Relocation and Conceptual design. The purpose of this Class EA is to identify and evaluate the alternative solutions to permit the replacement and potential relocation of existing water, wastewater, hydro and telecommunications utilities as part of the future bridge rehabilitation activities. This study includes public and review agency consultation, evaluation of alternatives, assessment of the impacts of the proposed works, and identification of measures to mitigate any adverse impacts. Upon completion of the study a project File documenting the planning and decision making process followed, will be prepared and made available for public review.



The Study Process

This Study will follow the planning and design process as defined in the Municipal Engineers Association Municipal Class Environmental Assessment document (October 2000, as amended in 2007 & 2011).

Public Information Centre (PIC) No. 1

Two (2) PIC sessions will be held in association with this Study. The PIC No. 1 is scheduled for:

| Date: | November 5, 2015 | |
|--------------------|--------------------------|--|
| Time: | 6:00 pm to 8:00 pm | |
| Time: Location: | Knox Presbyterian Church | |
| | 80 Mill Street North, | |
| | Waterdown, ON LOR 2H0 | |

We would like to hear from you

We are interested in hearing any comments or concerns you may have with respect to this study. Comments received through the course of the study will be considered in selecting the preferred solution. Information will be collected in accordance with the Municipal Freedom of Information and Protection of Privacy Act. With the exception of personal information, all comments will be become part of the public record. If you would like more information or would like to be placed on the Study mailing list, please contact:

Winston Wang, M. A. Sc., P. Eng.

Project Manager City of Hamilton 77 James Street North, Suite 400 Hamilton, ON L8R 2K3 Phone: 905-546-2424 ext. 4092 Fax: 905-546-4491 Email: Winston.Wang@hamilton.ca

Please contact the Project Manager regarding disability accomodation requirements.

This Notice Issued October 29th and November 5, 2015.





Highway 5 – Grindstone Creek Bridge Utility Relocation Class Environmental Assessment and Conceptual Design

Appendix D – 2

Public Information Centre #1

Sign-in Sheet

November 2015



City of Hamilton City Hall, 71 Main Street West, Hamilton, Ontario, Canada L8P 4Y5 www.hamilton.ca Environment & Sustainable Infrastructure Division, Public Works Department Physical Address: 77James Street North, Suite 400, Hamilton ON L8R 2K3 Phone: 905.546.2424 ext. 4092 Fax: 905.546.4491 Email: winston.wang@hamilton.ca

Utility Relocation Schedule "B" Class Environmental Assessment Public Information Centre No 1

(6:00 PM ~ 8:00 PM; November 5, 2015)

SIGN IN SHEET

Thank you for attending the Public Information Centre. Please print legibly.

| Name | Address | Phone | E-mail |] |
|------|---------------|-------|--------|--------|
| | FERN | | | |
| | Jundas 8 E | 9 | | |
| | Hillerst. | | | |
| | Hillcrist. | | | |
| | DUNDAS STE. | | | |
| < | McKnight Are | | | |
| | McKnid Have | | | il-com |
| | bareas Review | 4 | | |
| | | | | - |
| | | | | |
| | | | | |
| | | | | |
| | | | | |
| | | | | |
| | | | | |
| | | | | |

Personal information on this form is collected in accordance with the Freedom of Information and Protection of Privacy Act. With the exception of personal information, all comments will become part of the public record. Questions regarding the collection of this information may be forwarded to Co-ordinator, Elections and Freedom of Information, City Clerk's Division, 2rd Floor, Hamilton City Hall, 71 Main Street West, Hamilton, ON L8P 4Y5. Phone (905) 546-2424 x 7966 Fax: (905) 546-2095 E-mail: <u>clerk@hamilton.ca</u>





Highway 5 – Grindstone Creek Bridge Utility Relocation Class Environmental Assessment and Conceptual Design

Appendix D – 3

Public Information Centre #1

Comment Sheets

November 2015



Comment Sheet Utility Relocation Municipal Class EA Public Information Centre No 1 6:00~8:00 PM, November 5, 2015; 80 Mill St N, Waterdown

The City of Hamilton is interested in your comments and suggestions regarding this project. Please take a few minutes to complete this comment sheet. All comments will be considered. For more information about this project, please contact the Project Mangers below.

PUBLIC INFORMATION CENTRE QUESTIONNAIRE

Your answers to the following questions will help ensure future meetings take into account any concerns you may have.


How did you hear about this public meeting?

[] Newspaper ad [] Notice in mail [] Other, please specify:

Please indicate your satisfaction with the following:

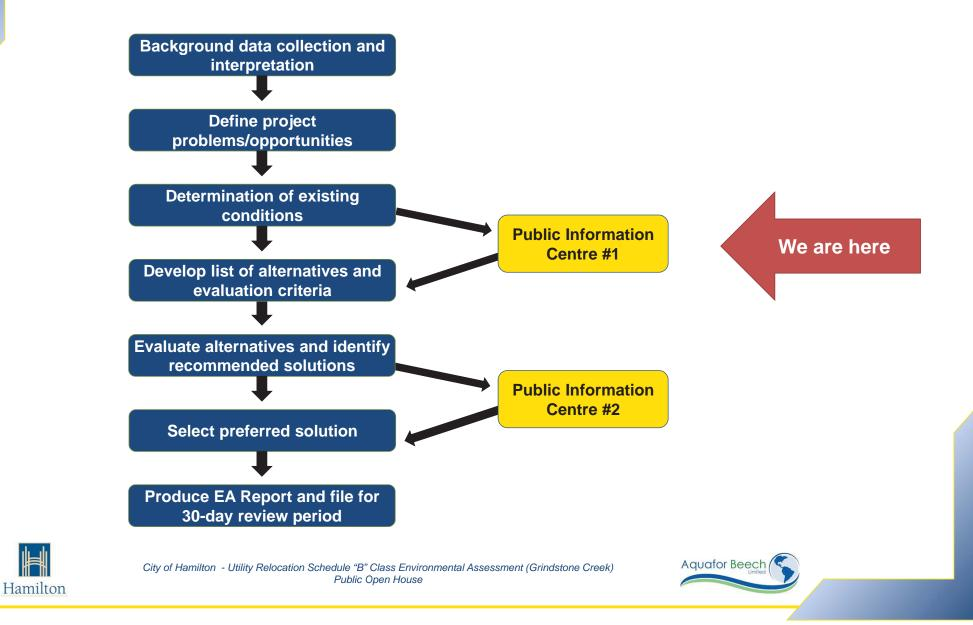
| [| Satisfied (Y/N) | If not Satisfied, please specify your preference here |
|---------------------|--------------------|--|
| Location of Meeting | | |
| Time of Meeting | | |
| Day of the Week | | |

On a scale of 1 to 5, where "1" is "very" and "5" is "not at all", please rate the following by circling the appropriate number:



Municipal Class Environmental Assessment Process

This study is being undertaken as a Schedule B project under the Municipal Class Environmental Assessment (EA) Process. The flow chart illustrates the key stapes to be undertaken as part of the Class EA process.



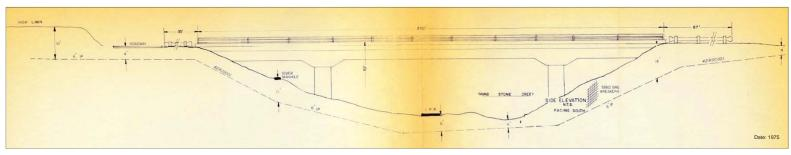
Problem and Opportunity

Definition of the Problem

Constructed in 1966, the Highway 5 Grindstone Creek bridge in Waterdown is reaching the end of its life span. The City of Hamilton will initiate reconstruction or rehabilitation of the bridge within 10 years. Prior to the commencement of work, this Class EA will identify and evaluate the alternative solutions to permit the replacement and/or potential relocation of existing utilities (water, wastewater, hydro, telephone, etc.) as part of the future bridge rehabilitation works.

Completing these options will require making potential arrangements including consultation with approval agencies, new bridge construction, and land purchasing. Current City land ownership can be seen in the figure on the right.







City of Hamilton - Utility Relocation Schedule "B" Class Environmental Assessment (Grindstone Creek) Public Open House



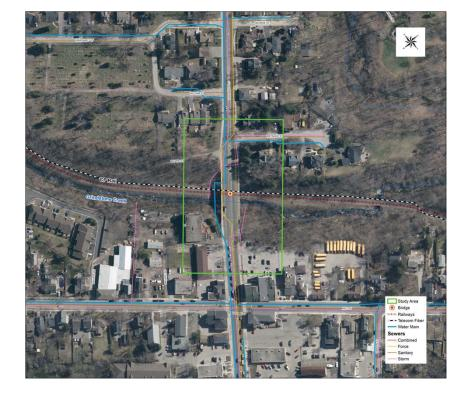
Existing Infrastructure

Existing Utilities

- 500mm Ø sanitary forcemain
- 200mm Ø insulated asbestos cement pipe watermain supported below the deck
- 250mm Ø sanitary sewer
- Bell telecommunications
 - 8 embedded 108mm diameter Bell ducts in the north sidewalk
 - 89mm diameter Bell duct supported on the southern exterior girder that was installed in 2009
- One (1) 76mm diameter electrical duct (transite) in each sidewalk

Other Infrastructure Notes

- · Existing pumping station approximately 300m upstream
- Sanitary system is relatively new
- Watermain 1 of 4 feeds to the east side of Waterdown
- CP Rail infrastructure, includes CP communications lines and Fiber-optic located approximately 5 feet from the edge of the railway tie/rail

















Existing Environmental Conditions

In 2015, Dougan and Associates completed a natural heritage feature characterization of lands within 120 metres of the bridge over Grindstone Creek. Supporting studies included surveys for breeding birds, reptiles, amphibians, odonates, vegetation communities, flora, fish, and fish habitat as well as an assessment of Significant Wildlife Habitat. In addition, available background information from the City of Hamilton, Conservation Halton, and Ministry of Natural Resources and Forestry (MNRF) were reviewed.

Key Findings

Biophysical Surveys

- 11 common species of breeding birds were recorded.
- All of the 3 vegetation communities recorded within the study area are common in Southern Ontario.
- Of the 109 species of flora documented, 4 are considered locally significant.
- Eastern Gartersnake was the only reptile species found in the study area.
- Frogs and toads are not breeding within the study area; redbacked salamanders are present in the forest north east of the bridge.
- 3 common species of odonates (dragonflies and damselflies) were recorded, indicating that minimal breeding habitat is present in the study area.
- Fish habitat in the vicinity of Bridge 451 exhibits low-medium fish diversity.

Natural Heritage Assessment

- Natural heritage features/functions associated with the study area include: Significant Wildlife Habitat, Fish Habitat, and potentially Significant Valleylands (pictured, right)
- A portion of the study area is designated as Escarpment Natural Area and is subject to the Niagara Escarpment Plan.

Recommendations and Next Steps

The preferred option under the EA will take into consideration the natural heritage features and functions of the surrounding environment and will seek to avoid, minimize, and mitigate potential impacts to the ecological form and function of natural heritage features.



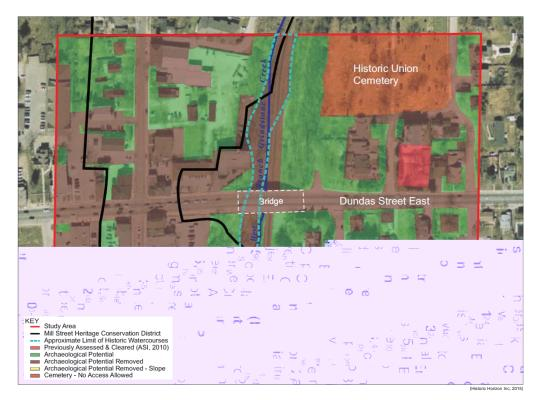
City of Hamilton - Utility Relocation Schedule "B" Class Environmental Assessment (Grindstone Creek) Public Open House





Archaeological Findings

A Stage 1: Archaeological Background Research report for the Grindstone Creek bridge study area was completed in 2015 by Historic Horizon Inc. This stage of the archaeological assessment involves background research and property inspection, in order to determine the potential for the presence of archaeological heritage resources and known cultural heritage resources.



Key Findings

- The study area has intermittent archaeological potential in part of the creek ravine, around remaining 19th century buildings, and under old parking areas (as illustrated by green shading in the figure).
- A search of the Ontario Sites Database shows 42 registered archaeological sites or findspots within a one kilometre radius of the bridge, the majority being of Aboriginal origin.
- 19th century structures include:
 - Probable mills on the islands north and south of the bridge,
 - The Vances' house and barn, and
 - A structure on the east bank of the ravine.

Recommendations and Next Steps

The proposed works will not result in subsurface impacts and therefore the Stage 2 archaeological assessment would not have to be completed before the conclusion of this study. This study will make a recommendation as to whether a Stage 2 study is required for areas that may have subsurface impacts.



City of Hamilton - Utility Relocation Schedule "B" Class Environmental Assessment (Grindstone Creek) Public Open House

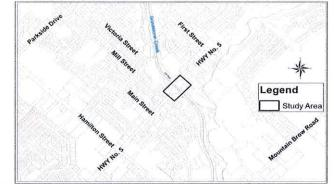




Highway 5 Grindstone Creek Bridge Utility Relocation Schedule "B" Class Environmental Study

Project Background

The City of Hamilton has initiated a Schedule 'B' Class Environmental Assessment (EA) study for the Highway 5 Grindstone Creek Utility Relocation and Conceptual design. The purpose of this Class EA is to identify and evaluate the alternative solutions to permit the replacement and potential relocation of existing water, wastewater, hydro and telecommunications utilities as part of the future bridge rehabilitation activities. This study includes public and review agency consultation, evaluation of alternatives, assessment of the impacts of the proposed works, and identification of measures to mitigate any adverse impacts. Upon completion of the study a project File documenting the planning and decision making process followed, will be prepared and made available for public review.



The Study Process

This Study will follow the planning and design process as defined in the Municipal Engineers Association Municipal Class Environmental Assessment document (October 2000, as amended in 2007 & 2011).

Public Information Centre (PIC) No. 1

Two (2) PIC sessions will be held in association with this Study. The PIC No. 1 is scheduled for:

| Date: | November 5, 2015 |
|-----------|--------------------------|
| Time: | 6:00 pm to 8:00 pm |
| Location: | Knox Presbyterian Church |
| | 80 Mill Street North, |
| | Waterdown, ON L0R 2H0 |

We would like to hear from you

We are interested in hearing any comments or concerns you may have with respect to this study. Comments received through the course of the study will be considered in selecting the preferred solution. Information will be collected in accordance with the Municipal Freedom of Information and Protection of Privacy Act. With the exception of personal information, all comments will be become part of the public record. If you would like more information or would like to be placed on the Study mailing list, please contact:

Winston Wang, M. A. Sc., P. Eng. Project Manager City of Hamilton 77 James Street North, Suite 400 Hamilton, ON L8R 2K3 Phone: 905-546-2424 ext. 4092 Fax: 905-546-4491 Email: Winston.Wang@hamilton.ca

Please contact the Project Manager regarding disability accomodation requirements.

This Notice Issued October 29th and November 5, 2015.



RESPONSE FORM City of Hamilton Municipal Class Environmental Assessment Study Highway 5 Grindstone Creek Bridge Utility Relocation And Conceptual Design

| 1. | Contact Name: |
|---------|---|
| 2. | Ministry/Agency/Office: |
| 3. | Address: |
| | Postal Code: |
| | Phone No.: |
| | Email: |
| 4. | Please note specific comments and/or concerns (please attach additional sheets if necessary): |
| | 3 |
| | |
| | |
| | |
| | s <u></u> |
| 5. | Do you wish to be notified for continued involvement in the project process, up to and including project implementation? Yes No |
| 2=020 V | |
| Signat | ture Date |
| Please | e return this form to: |
| | Winston Wang, M. A. Sc., P. Eng. Project Manager City of Hamilton 77 James Street North, Suite 400 Hamilton, ON L8R 2K3 |
| | Phone: 905-546-2424 ext. 4092 Fax: 905-546-4491 Email: <u>Winston.Wang@hamilton.ca</u> |

Thank you for your participation in this study.

| From: | Dave Maunder |
|----------|---------------------------------------|
| To: | he.s@aquaforbeech.com |
| Subject: | FW: Highway 5 Grindstone Creek bridge |
| Date: | September-26-16 13:59:58 |

From: Wang, Winston [mailto:Winston.Wang@hamilton.ca]
Sent: Friday, August 26, 2016 11:25 AM
To: 'Dave Maunder'
Subject: FW: Highway 5 Grindstone Creek bridge

FYI.....for EA Report and documentation.

Winston Wang, M. A. Sc., P. Eng. Project Manager, Water & Wastewater Planning Infrastructure Planning & Systems Design Section Hamilton Water, Public Works Department, City of Hamilton 77 James Street North, Suite 400, Hamilton, ON L8R 2K3 Tel: 905-546-2424 Ext. 4092 Fax: 905-546-4491 Email: <u>winston.wang@hamilton.ca</u>

This message is solely for the use of the intended recipient(s) named above and may contain privileged and/or confidential information. If you are not the intended recipient(s) or have received this message in error, please be advised that any retransmission, dissemination, distribution, copying, conversion to hard copies, or other use of this information without the express written permission is strictly prohibited and please delete it from your system. Please think of the environment before printing it. Thank you!

From: Mott, Nancy (MNRF) [mailto:Nancy.Mott@ontario.ca] Sent: October-30-15 10:17 AM To: Wang, Winston Subject: Highway 5 Grindstone Creek bridge

Hello Winston:

After I sent in the NEC response form, our file went missing and I could not find this EA on your website. Would you mind re-sending me the map and the notice regarding this EA?

Thank you so much,

Nancy

Nancy Mott, MCIP, RPP Senior Strategic Advisor Niagara Escarpment Commission

Tel: 905-877-8363 Fax: 905-873-7452 Cell: 289-839-0106 Email: <u>nancy.mott@ontario.ca</u>

Visit the Niagara Escarpment Commission

Good Morning,

Please see attached, Conservation Halton's comments regarding the Highway 5 Grindstone Creek Bridge Utility Relocation and Conceptual Design.

Best Regards,

Katie Jane Harris, B.E.S.

Environmental Planner

Conservation Halton 2596 Britannia Road West, Burlington, ON L7P 0G3 905.336.1158 ext. 2231 | Fax 905.336.7014 | kjharris@hrca.on.ca conservationhalton.ca

Please be advised Conservation Halton's new office hours are 8:30-4:00 Mon-Fri as of July 1, 2015

Thank you for thinking about the environment before printing this e-mail. If you are not an intended recipient, you must not disclose, copy, or distribute its contents or use them in any way. Please advise the sender immediately and delete this e-mail.

| Ha | RESPONSE FORM City of Hamilton Municipal Class Environmental Assessment Study Highway 5 Grindstone Creek Bridge Utility Relocation And Conceptual Design |
|----|--|
| 1. | Contact Name: Kate Jane Harris |
| 2. | Ministry/Agency/Office: Conservation Hatton |
| 3. | Address: 25910 Britania Rd W |
| | Postal Code: C63 |
| | Phone No.: 9053361158 ext 2231 |
| | Email: Kyharris Chrca.on.ca |
| 4. | Please note specific comments and/or concerns (please attach additional sheets if necessary): |
| | peace see attached letter and enclosure |
| | |
| | |
| | |
| | |

5. Do you wish to be notified for continued involvement in the project process, up to and including project implementation? Yes <u>No</u>

Signature

Please return this form to:

Winston Wang, M. A. Sc., P. Eng. Project Manager City of Hamilton 77 James Street North, Suite 400 Hamilton, ON L8R 2K3

 Phone:
 905-546-2424 ext. 4092

 Fax:
 905-546-4491

 Email:
 Winston.Wang@hamilton.ca

Date

Thank you for your participation in this study.



905.336.1158 Fax: 905.336.7014 2596 Britannia Road West Burlington, Ontario L7P 0G3 conservationhalton.ca

Protecting the Natural Environment from Lake to Escarpment

November 2, 2015

Mr. Winston Wang, M. A. Sc. P. Eng. Water & Wastewater Planning City of Hamilton 71 Main Street West Hamilton, ON L8P 4Y5

Dear. Mr. Wang:

Re: Notice of Commencement and Public Information Centre #1 Schedule 'B' Municipal Class Environmental Assessment Highway 5 Grindstone Creek Bridge Utility Relocation and Conceptual Design Conservation Halton File: MPR 686

Staff of Conservation Halton have reviewed the above noted application as per the following checklist, which includes: Conservation Halton's regulatory responsibilities; the Memorandum of Understanding (MOU) between MNRF, MMAH and Conservation Authorities with respect to providing the provincial interest comments related to natural hazards; the MOU between the City of Hamilton and Conservation Halton; and, the Hamilton Harbour Remedial Action Plan Agreement. The following comments relate strictly to this specific application. Additional items not marked as "applicable" may apply to future applications:

| | Applicable |
|--|-------------|
| Conservation Halton Regulation Ontario Regulation 162/06 | \boxtimes |
| MNR/MMAH/CA MOU Flooding Hazards Erosion Hazards Dynamic Beach Hazards Unstable Soil Unstable Bedrock | |
| CA/Hamilton MOA Subwatershed/Master Drainage Planning Endangered and Threatened Species Wetlands Significant Valleylands Significant Wildlife Habitat Areas of Natural and Scientific Interest Fish and Fish Habitat Sensitive Surface Water Features Sensitive Groundwater Features Stormwater Management | |
| Hamilton Harbour RAP | \boxtimes |

Proposal Proposal

It is Conservation Halton's understanding that the purpose of this EA is to identify and evaluate the alternative solutions to permit the replacement and potential relocation of existing water, wastewater, hydro and telecommunications utilities as part of the future bridge rehabilitation activities.

Ontario Regulation 162/06

As stated within the Notice of Commencement, the bridge traverses a tributary of Grindstone Creek and the hazard lands associated with that watercourse including valleylands and floodplain. Conservation Halton's regulation limit in this area is 15 metres from the limit of the greatest hazard associated with Grindstone Creek. As such, a portion of the subject area is regulated by Conservation Halton pursuant to Ontario Regulation 162/06.

Please note, development within Conservation Halton's regulated area can be restricted and, in some cases, not permitted subject to Conservation Halton's regulatory policies as approved by the Board of Directors. For development that meets Conservation Halton's policies, Ontario Regulation 162/06 requires that a Permit be obtained from Conservation Halton prior to development, interference with wetlands or alterations to shorelines and watercourses.

MNR/MMAH/CA MOU

Conservation Halton's mandate pursuant to Ontario Regulation 162/06 includes regulating development in hazardous areas such as flooding, erosion, unstable soil and unstable bedrock (karst). Comments pertaining to these categories will be provided under the heading Ontario Regulation 162/06 upon review of the first submission.

CA/Hamilton MOA

Within Conservation Halton's Memorandum of Agreement with the City of Hamilton, staff have a responsibility to provide technical input on a number of issues. Based on a review of the brief description of works proposed, staff can confirm the following areas of interest: *Endangered and Threatened Species*, *Significant Valleylands, Significant Wildlife Habitat, Fish and Fish Habitat, Sensitive Surface Water Features* and *Stormwater Management*.

Hamilton Harbour Remedial Action Plan

Grindstone Creek is a tributary that outlets into Hamilton Harbour. As such, any proposed development is reviewed in the context of the HHRAP strategies.

Conclusion

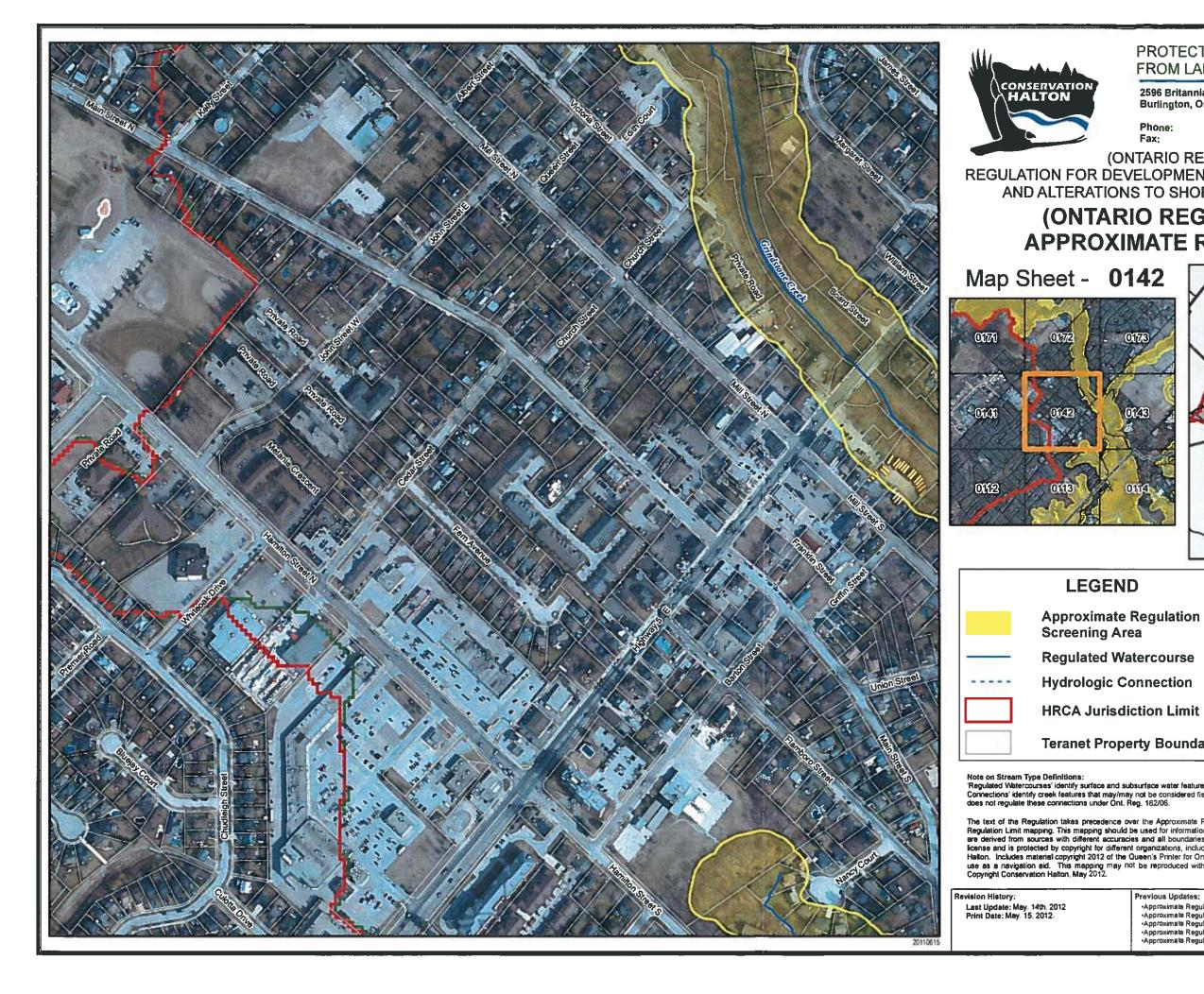
In summary, Conservation Halton looks forward to our continued involvement in the project process, up to and including project implementation.

Staff trust the above is of assistance and would be pleased to meet with the Town to discuss our comments, should that be required.

Best Regards,

Khta Ical Honny

Katie¹Jane Harris Environmental Planner Encl. 1



PROTECTING THE NATURAL ENVIRONMENT FROM LAKE TO ESCARPMENT

2596 Britannia Road West Burlington, Ontario L7P 0G3

Internet Address: www.conservationhalton.on.ca

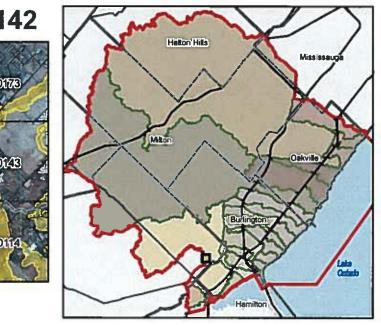
Phone: Fax:

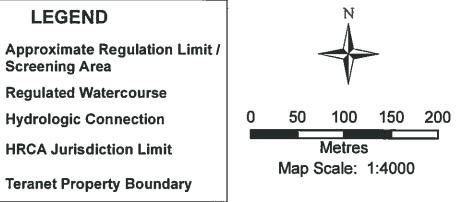
(905) 336-1158 (905) 336-7014

Email Address enserv@hrca.on.ca

(ONTARIO REGULATION 97/04) **REGULATION FOR DEVELOPMENT, INTERFERENCE WITH WETLANDS** AND ALTERATIONS TO SHORELINES AND WATERCOURSES

(ONTARIO REGULATION 162/06) **APPROXIMATE REGULATION LIMIT**






Note on Stream Type Definitions: 'Regulated Watercourses' identify surface and subsurface water features that are regulated by Conservation Halton under Ont. Reg. 162/06. Hydrologic Connections' identify creek features that may/may not be considered fish habitat (direct or indirect) as defined by the Fisheries Act. Conservation Halton does not regulate these connections under Ont. Reg. 162/06.

The text of the Regulation takes precedence over the Approximate Regulation Limit. Some regulated features may not appear on the Approximate Regulation Limit mapping. This mapping should be used for information purposes only and should not be used as a navigation aid. The data displayed are derived from sources with different accuracies and all boundaries should therefore be considered approximate. Data on this map is used under license and is protected by copyright for different organizations, including but not limited to Teranet Enterprises Inc. and The Regional Municipality of Halton. Includes material copyright 2012 of the Queen's Printer for Ontario. All rights reserved. This map is not a plan of survey, nor is it intended for use as a navigation aid. This mapping may not be reproduced without the express written consent of The Halton Region Conservation Authority. Copyright Conservation Halton, May 2012.

0142



| From: | Dave Maunder |
|--------------|--------------------------------|
| To: | he.s@aquaforbeech.com |
| Subject: | FW: Grindstone EA Newspaper Ad |
| Date: | September-26-16 13:57:34 |
| Attachments: | 20151104111533.pdf |

From: Wang, Winston [mailto:Winston.Wang@hamilton.ca]
Sent: Wednesday, November 4, 2015 11:18 AM
To: 'Dave Maunder'; 'Chris Denich'
Subject: FW: Grindstone EA Newspaper Ad

FYI.....colorful newspaper ad.....

Winston Wang, M. A. Sc., P. Eng. Project Manager, Water & Wastewater Planning Infrastructure Planning & Systems Design Section Hamilton Water, Public Works Department, City of Hamilton 77 James Street North, Suite 400, Hamilton, ON L8R 2K3 Tel: 905-546-2424 Ext. 4092 Fax: 905-546-4491 Email: <u>winston.wang@hamilton.ca</u>

This message is solely for the use of the intended recipient(s) named above and may contain privileged and/or confidential information. If you are not the intended recipient(s) or have received this message in error, please be advised that any retransmission, dissemination, distribution, copying, conversion to hard copies, or other use of this information without the express written permission is strictly prohibited and please delete it from your system. Please think of the environment before printing it. Thank you!

From: Wang, Winston Sent: November-04-15 11:15 AM To: Wang, Winston Subject:



400 Brock Road, Dundas • Ph; 905-627-0224 Fax: 905-627-1119 www.grisdale.com

Utility Relocation Schedule "B" Class Environmental Assessment

Project Background

The City of Hamilton has initiated a Schedule "B" Class Environmental Assessment (EA) for the relocation of utilities located on the Highway 5 bridge spanning Grindstone Creek and the Canadian Pacific Railway in Waterdown. The purpose of this Class EA is to identify and evaluate alternative solutions to permit the replacement and potential relocation of existing water, wastewater, hydro and telecommunications utilities to facilitate yet to be designed future bridge rehabilitation activities. This study includes public, First Nations and Aboriginal Peoples, and review agency consultation, evaluation of alternatives, assessment of the impacts of the proposed works, and identification of

measures to mitigate any adverse impacts. Upon completion of the study, a Project File documenting the planning and decision making process followed, will be prepared and made available for public review.

The Study Process

This Study will follow the planning and design process as defined in the Municipal Engineers Municipal Class Association-Environmental Assessment

document (October 2000, as amended in 2007 & 2011).

Public Information Centre (PIC) No. 1

Two (2) PIC sessions will be held in association with this study. PIC No. 1 is scheduled for:

November 5, 2015 Date:

6:00 pm to 8:00 pm Time:

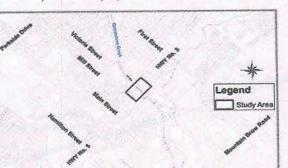
Location: Knox Presbyterian Church, 80 Mill Street North, Waterdown, ON LOR 2H0

We would like to hear from you

We are interested in hearing any comments or concerns you may have with respect to this project. Comments received through the course of the study will be considered in selecting the preferred solution. Information will be collected in accordance with the Municipal Freedom of Information and Protection of Privacy Act. With the exception of personal information, all comments will become part of the public record. If you would like more information or would like to be placed on the Study mailing list, please contact:

Winston Wang, M. A. Sc., P. Eng. Project Manager, City of Hamilton 77 James Street North, Suite 400 Hamilton, ON L8R 2K3 Phone: 905-546-2424 ext. 4092 Fax: 905-546-4491 Email: Winston.Wang@hamilton.ca

Please contact the Project Manager regarding disability accommodation requirements.



iluh

Hamilton

Police Services Board chairman welcomes ban on random checks

by Laura Lennie METROLAND WEST MEDIA GROUP

The chair of Hamilton's police services board says he "absolutely" agrees with the Minister of Community Safety and Correctional Services' plan to outlaw arbitrary, random street checks by the end of the year.

Lloyd Ferguson said the service is on the same page as Yasir Naqvi, who delivered a public statement opposing "any arbitrary or random stops by police simply to collect information when there are no grounds or reason to do so."

"There's got to be a police reason and the police are trained what to look for," Ferguson said on Oct. 23, after watching a YouTube video of Naqvi's comment in the legislature. "This is what the Hamilton police already practise."

Naqvi's declaration was made during an Oct. 22 debate in the legislature, which saw MPPs from across the province speak out against street checks, also known as carding. At the time, they were considering a private member's motion from an NDP MPP to ban arbitrary and random street checks.

"We have heard from the community that street checks, by definition, are arbitrary as well as discriminatory and therefore cannot be regulated; they must simply be ended," said Naqvi, who at the beginning of the summer started a province-wide consultation on how to regulate street checks. "The province agrees that these

types of stops must end."

Naqvi's statement also came after the Hamilton police services board unanimously passed a motion prohibiting random street checks the same day.

"The police services board does not condone

Street checks without a clear purpose are prohibited.

Mayor Fred Eisenberger


the unfounded, random and discriminatory stops and street checks of residents," member and Mayor Fred Eisenberger said in support of his motion. "Street checks without a clear policing purpose are prohibited."

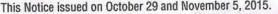
Police Chief Glenn De Caire,

who has insisted interactions with the public are critical to effective policing, "absolutely" supported the motion.

City of Hamilton

"Our police officers must not activate any of their policing authorities based on race . . . We do not train our officers to participate in the random, indiscriminate stopping of our citizens for information based on race or any of the see Police pg. 15





311 Dundas St. E., Waterdown • 905-548-3677 • www.allriskswaterdown.com

| From: | Dave Maunder |
|--------------|--|
| To: | he.s@aquaforbeech.com |
| Subject: | FW: Cultural Heritage Comments for Hwy 5 Grinstone Creek Bridge (EA) |
| Date: | September-26-16 13:58:46 |
| Attachments: | Highway 5 Grindstone Creek Bridge Utility Relocation.doc |
| | Response Form (see memo as well).pdf |

From: Wang, Winston [mailto:Winston.Wang@hamilton.ca]
Sent: Wednesday, September 7, 2016 9:20 AM
To: 'Dave Maunder'
Subject: FW: Cultural Heritage Comments for Hwy 5 Grinstone Creek Bridge (EA)

Hi Dave,

I may have forgotten to send this information as an attachment.

Thanks,

Winston Wang, M. A. Sc., P. Eng.

Project Manager, Water & Wastewater Planning
Infrastructure Planning & Systems Design Section
Hamilton Water, Public Works Department, City of Hamilton
77 James Street North, Suite 400, Hamilton, ON L8R 2K3
Tel: 905-546-2424 Ext. 4092 Fax: 905-546-4491 Email: <u>winston.wang@hamilton.ca</u>

This message is solely for the use of the intended recipient(s) named above and may contain privileged and/or confidential information. If you are not the intended recipient(s) or have received this message in error, please be advised that any retransmission, dissemination, distribution, copying, conversion to hard copies, or other use of this information without the express written permission is strictly prohibited and please delete it from your system. Please think of the environment before printing it. Thank you!

From: Tyers, Chelsey
Sent: November-04-15 4:08 PM
To: Wang, Winston
Cc: Smith, Erin
Subject: Cultural Heritage Comments for Hwy 5 Grinstone Creek Bridge (EA)

Hello Winston,

Here are cultural heritage comments for the Hwy 5 Grindstone Creek Bridge Utility Relocation EA.

Let me know if you have any questions. Thanks!

Chelsey Tyers Cultural Heritage Planner

Development Planning, Heritage and Design City of Hamilton 71 Main Street West, 5th Floor Hamilton, ON L8P 4Y5

Phone: 905.546.2424 ext. 1202 E-mail: <u>chelsey.tyers@hamilton.ca</u>



Memorandum

Planning and Economic Development Department

| То: | Winston Wang, Project Manager Water & Wastewater Planning, Infrastructu Design | ure I | Planr | ning | & | Systems |
|----------|---|-------|-------|-------|-----|----------|
| From: | Chelsey Tyers, Cultural Heritage Planner | | | | | |
| Date: | November 3, 2015 | File | e: N | /A | | |
| Subject: | Cultural Heritage Comments Regarding High Utility Relocation Class EA and Conceptual D | | | rinds | ton | e Bridge |

Archaeology:

The subject property meets five (5) of the ten criteria used by the City of Hamilton and Ministry of Tourism, Culture and Sport for determining archaeological potential:

- 1) Within 300 metres of a primary watercourse or permanent waterbody, 200 metres of a secondary watercourse or seasonal waterbody, or 300 metres of a prehistoric watercourse or permanent waterbody;
- 2) In an area of sandy soil in areas of clay or stone;
- 3) In areas of pioneer EuroCanadian settlement;
- 4) Along historic transportation routes; and
- 5) Within a property designated under the Ontario Heritage Act.

These criteria define the subject area as having archaeological potential. As such an archaeological assessment should be conducted to determine if there are any archaeological concerns.

Staff have reviewed the Stage 1 Archaeological Background Study Report (P042-0438-2015) and concur with the portions of the study area that require a Stage 2 archaeological assessment. Staff request a copy of the letter from the Ministry of Tourism, Culture and Sport when available.

Built Heritage:

The subject study area boundary includes properties that are located within the Mill Street Heritage Conservation District, designated under Part V of the *Ontario Heritage*

Subject:Cultural Heritage Comments Regarding Highway 5
Grindstone Bridge Utility Relocation Class EA and
Conceptual DesignNovember 3, 2015
Page 2 of 2

Act, and a "protected heritage property" under the Provincial Policy Statement. The heritage attributes of a Heritage Conservation District generally comprise the exterior of all buildings and structures, streetscapes and landscapes.

The properties that fall within the study area boundary include:

- 5 Mill Street South
- 11 Mill Street South
- 15 Mill Street South
- 327 Dundas Street East
- 6 Mill Street north

Any impact upon these protected heritage properties should be considered during the Environmental Study and all negative impact mitigated.



RESPONSE FORM City of Hamilton Municipal Class Environmental Assessment Study Highway 5 Grindstone Creek Bridge Utility Relocation And Conceptual Design

- 1. Contact Name: Chelsey Tyers, cultural Hevitage Planner
- 2. Ministry/Agency/Office: Development Planning Hevitage & Design
- 3. Address: 71 Main St West, 5th floor

Hamilton Postal Code: L8P4Y5

Phone No .: 905-546-2424 ext. 1202

Email: <u>chelsey</u> tyers @ hamilton ca

 Please note specific comments and/or concerns (please attach additional sheets if necessary):

see attached memo. Do you wish to be notified for continued involvement in the project process, up to and 5. including project implementation? Yes V Date Moul 3/15 Signature

Please return this form to?

Winston Wang, M. A. Sc., P. Eng. Project Manager City of Hamilton 77 James Street North, Suite 400 Hamilton, ON L8R 2K3

 Phone:
 905-546-2424 ext. 4092

 Fax:
 905-546-4491

 Email:
 Winston.Wang@hamilton.ca

From:Dave MaunderTo:he.s@aquaforbeech.comSubject:FW: Grindstone EA - Horizon CommentsDate:September-26-16 13:57:16Attachments:20151105115746.pdf

From: Wang, Winston [mailto:Winston.Wang@hamilton.ca]
Sent: Thursday, November 5, 2015 12:12 PM
To: 'Dave Maunder'; 'Chris Denich'
Subject: FW: Grindstone EA - Horizon Comments

FYI.....

Winston Wang, M. A. Sc., P. Eng. Project Manager, Water & Wastewater Planning Infrastructure Planning & Systems Design Section Hamilton Water, Public Works Department, City of Hamilton 77 James Street North, Suite 400, Hamilton, ON L8R 2K3 Tel: 905-546-2424 Ext. 4092 Fax: 905-546-4491 Email: <u>winston.wang@hamilton.ca</u>

This message is solely for the use of the intended recipient(s) named above and may contain privileged and/or confidential information. If you are not the intended recipient(s) or have received this message in error, please be advised that any retransmission, dissemination, distribution, copying, conversion to hard copies, or other use of this information without the express written permission is strictly prohibited and please delete it from your system. Please think of the environment before printing it. Thank you!

From: Wang, Winston Sent: November-05-15 12:04 PM To: Wang, Winston Subject:



October 28, 2015

City of Hamilton City Hall 77 James St N, Suite 400 Hamilton, ON L8R 2K3

Attention: Winston Wang

Re: Environmental Assessment Study for the Highway 5 Grindstone Creek Bridge

In response to your correspondence(s) dated October 9, 2015, please be advised that our Engineering Design Department have reviewed the information concerning the above noted Consent Application and our comment are as follows:

- We have <u>No</u> objection(s).
- Please be advised, Horizon Utilities would like to be involved in planning for this project.

However, we would like to stipulate the following:

- Do not excavate within two metres of hydro poles and anchors.
- Excavation within one metre of underground hydro plant is not permitted unless approval is granted by a Horizon Utilities representative and is present to provide direct supervision. Cost associated with this task shall be at the owner's expense.
- Horizon Utilities must be contacted if the removal, isolation or relocation of existing plant is required, all cost associated with this work will be at the owners expense.
- CALL BEFORE YOU DIG, arrange for underground hydro cable locate(s) before beginning construction by contacting Ontario One Call @ 1-800-400-2255.
- Clearances from Overhead and Underground existing electrical distribution system must be maintained in according to:
 - Ontario Building Code (1997) Section 3.1 (3.1.18.1)
 - Electrical Safety Code Rule 75-312
 - Occupational Health and Safety Act (OH&SA) Construction Projects (Electrical Hazards)
 - CAN/CSA-C22.3 No. 1-10, Overhead System
 - C22.3 No. 7- 10 Underground Systems

We trust that you will find this information satisfactory and that the information contained within will be provided to the owner of this project. Should you have any questions regarding this response, please contact Paul Wardell at 905-522-6611 ext 4724 in our Engineering Design Department.

Sincerely,

Scott Beaudrie Supervisor,Engineering Design

| From: | <u>Slattery, Barbara (MOECC)</u> |
|--------------|---|
| То: | Wang, Winston |
| Cc: | Whitelaw, Clarissa (MOECC) |
| Subject: | Acknowledgement letter for NOC, Grindstone Bridge Utility Relocation EA |
| Date: | November-05-15 13:02:07 |
| Attachments: | image001.gif |
| | GrindstoneBridgeBacklet.docx |
| | Attachment Template Response to Notice of Commencement 2015.May.7.docx |

Attached to this email, please find an acknowledgement letter which provides some guidance for undertaking the EA study.

Best Regards,

Barb Slattery, EA/Planning Coordinator Ministry of the Environment and Climate Change West Central Region (905) 521-7864 Ministry of the Environment and Climate Change West Central Region Ministère de l'Environnement et de l'Action en matière de changement climatique Direction regionale du Centre-Quest

119 King Street West 12th Floor Hamilton, Ontario L8P 4Y7 Tel.: 905 521-7640 Fax: 905 521-7820 119 rue King Quest 12e étage Hamilton (Ontario) L8P 4Y7 Tél. : 905 521-7640 Téléc. : 905 521-7820



November 5, 2015

Mr. W. Wang Water and Wastewater Planning Hamilton Water Division, Public Works Department 77 James Street North, Suite 400 Hamilton, Ontario L8R 2K3

Dear Mr. Wang:

Re: Response to Notice of Commencement Schedule "B" MEA Study Highway 5 Grindstone Creek Bridge Utility Relocation

This letter is our response to the Notice of Commencement for the above noted project. This response acknowledges that the City of Hamilton has indicated that its study is following the Schedule "B" process under the MEA Class EA in order to identify, evaluate and determine the preferred alternative for addressing the state of this bridge and associated infrastructure. Thank you for the opportunity to comment on this project.

Based on the information submitted, we have identified the following key project details with respect to the proposed undertaking:

As this is a water crossing, the following may be relevant:

- If the construction involves any dewatering, storage or diversion of water in excess of 50,000 litres per day a Permit to Take Water is required from this office. This could include dewatering behind coffer dams, diversion of creek flow to allow work in the dry, or creation of a settling pond.
- Guidance on nearshore construction and dredging may be obtained from this Ministry's *Guidelines for Evaluating Construction Activities Impacting on Water Resources* dated January 1995 and *Evaluating Construction Activities Impacting on Water Resources, Part III A, Part III B, and Part III C* dated February 1994. Where dredging is required, consideration should be given to appropriate storage, handling, dewatering and disposal of excavated material.
- Appropriate mitigation measures should be considered prior to construction. For example: machinery should not operate directly in a watercourse; refuelling of all vehicles and equipment should be done away from watercourses; adequate

erosion and sedimentation controls must be incorporated into the planning and construction for the project; the time of excavation to restoration must be kept to a minimum; disturbed shoreline should be stabilized as soon as possible; removal of vegetation from the right-of-way should be kept to a minimum; materials removed and stockpiled such as excavated soil, sediment and backfill material must be placed above the high water mark and contained in a manner to ensure sediment does not enter the waterway; all fill must be composed of clean, coarse material acceptable for open water disposal. Long term erosion and water quality impairment must not occur as a result of this project.

- Tarpaulins, traps or enclosures should be used during bridge demolition to prevent debris from entering the watercourse. Any debris inadvertently dropped in the water must be collected and deposited onshore in an approved location expeditiously. Cutting or drilling fluids must be prevented from entering the watercourse and must be properly disposed of.
- Any fill must be in accordance with this Ministry's *Fill Quality Guidelines for Lakefilling in Ontario*.
- Waste materials generated during the course of construction must be handled in accordance with this Ministry's *Protocol for the Management of Excess Materials in Road Construction and Maintenance*. The principles of this protocol are included in OPSS 180.
- All spills that could potentially cause damage to the environment should be reported to the Spills Action Centre of the Ministry of Environment and Energy at 1-800-268-6060.

Also, depending upon the bridge's age, it is strongly recommended that you ensure that a Notice of Commencement has been sent to the Ministry of Tourism, Culture and Sport to ensure that you are advised of any requirements that may be triggered due to age, for the assessment of heritage and cultural resource value.

Consultation with First Nation and Métis Communities

Your proposed project may have the potential to affect Aboriginal communities who hold or claim Aboriginal or treaty rights protected under Section 35 of Canada's *Constitution Act* 1982. The Crown has a duty to consult First Nation and Métis communities when it knows about established or credibly asserted Aboriginal or treaty rights, and contemplates decisions or actions that may adversely affect them.

Although the Crown remains responsible for ensuring the adequacy of consultation with potentially affected Aboriginal communities, it may delegate procedural aspects of the consultation process to project proponents.

The environmental assessment process requires proponents to consult with interested persons and government agencies, including those potentially affected by the proposed project. This includes a responsibility to conduct adequate consultation with First Nation and Métis communities. The Ministry relies on consultation conducted by proponents when it assesses the Crown's obligations and directs proponents during the regulatory process. Where the Crown's duty to consult is triggered in relation to your proposed project, the Ontario Ministry of the Environment is delegating the procedural aspects of rights-based consultation to you through this letter.

Steps that you may need to take in relation to Aboriginal consultation for your proposed project are outlined in the attached "Aboriginal Consultation Information" document. Please complete the checklist contained there, and keep related notes as part of your consultation record. Doing so will help you assess your project's potential adverse effects on Aboriginal or treaty rights.

You must contact the Director, Environmental Approvals Branch if you have reason to believe that your proposed project may **adversely affect an Aboriginal or treaty right**, **consultation has reached an impasse**, or if a **Part II Order request** is anticipated. The Ministry will then assess the extent of any Crown duty to consult in the circumstances, and will consider whether additional steps should be taken and what role you will be asked to play in them.

Should you or any members of your project team have any questions regarding the material above, please contact me at (905) 521-7864 or at Barbara.slattery@ontario.ca

Yours truly,

Barbara Mattery

Barbara Slattery EA/Planning Coordinator

Attachment

cc. Clarissa Whitelaw, HDO

ABORIGINAL CONSULTATION INFORMATION

Consultation with Interested Persons under the Ontario Environmental Assessment Act

Proponents subject to the Ontario *Environmental Assessment Act* are required to consult with interested persons, which may include First Nations and Métis communities. In some cases, special efforts may be required to ensure that Aboriginal communities are made aware of the project and are afforded opportunities to provide comments. Direction about how to consult with interested persons/communities is provided in the Code of Practice: Consultation in Ontario's Environmental Assessment Process available on the Ministry's website:

https://www.ontario.ca/environment-and-energy/consultation-ontarios-environmentalassessment-process

As an early part of the consultation process, proponents are required to contact the Ontario Ministry of Aboriginal Affairs' Consultation Unit and visit Aboriginal Affairs and Northern Development Canada's Aboriginal and Treaty Rights Information System (ATRIS) to help identify which First Nation and Métis communities may be interested in or potentially impacted by their proposed projects.

ATRIS can be accessed through the Aboriginal Affairs and Northern Development Canada website:

http://sidait-atris.aadnc-aandc.gc.ca/atris_online/

For more information in regard Aboriginal consultation as part of the Environmental Assessment process, refer to the Ministry's website:

www.ontario.ca/government/environment-assessments-consulting-aboriginal-communities

You are advised to provide notification directly to all of the First Nation and Métis communities who may be interested in the project. You should contact First Nation communities through their Chief and Band Council, and Metis communities through their elected leadership.

Rights-based consultation with First Nation and Métis Communities

Proponents should note that, in addition to requiring interest-based consultation as described above, certain projects may have the potential to adversely affect the ability of First Nation or Métis communities to exercise their established or credibly asserted Aboriginal or treaty rights. In such cases, Ontario may have a duty to consult those Aboriginal communities.

Activities which may restrict or reduce access to unoccupied Crown lands, or which could result in a potential adverse impact to land or water resources in which harvesting rights are exercised, may have the potential to impact Aboriginal or treaty rights. For assistance in determining whether your proposed project could affect these rights, please refer to the attached "Preliminary Assessment Checklist: First Nation and Métis Community Interest."

If there is likely to be an adverse impact to Aboriginal or treaty rights, accommodation may be required to avoid or minimize the adverse impacts. Accommodation is an outcome of consultation and includes any mechanism used to avoid or minimize adverse impacts to Aboriginal or treaty rights and traditional uses. Solutions could include mitigation such as v.1.1.4.0

adjustments in the timing or geographic location of the proposed activity. Accommodation may in certain circumstances involve the provision of financial compensation, but does not necessarily require it.

For more information about the duty to consult, please see the Ministry's website at:

www.ontario.ca/government/duty-consult-aboriginal-peoples-ontario

The proponent must contact the Director, Environmental Approvals Branch if a project may adversely affect an Aboriginal or treaty right, consultation has reached an impasse, or if a Part II Order or an elevation request is anticipated; the Ministry will then determine whether the Crown has a duty to consult.

The Director of the Environmental Approvals Branch can be notified either by email with the subject line "Potential Duty to Consult" to <u>EAASIBgen@ontario.ca</u> or by mail or fax at the address provided below:

| Email: | EAASIBGen@ontario.ca Subject: Potential Duty to Consult |
|----------|--|
| Fax: | 416-314-8452 |
| Address: | Environmental Approvals Branch 135 St. Clair Avenue West, 1 st Floor Toronto, ON, M4V 1P5 |

Delegation of Procedural Aspects of Consultation

Proponents have an important and direct role in the consultation process, including a responsibility to conduct adequate consultation with First Nation and Métis communities as part of the environmental assessment process. This is laid out in existing environmental assessment codes of practice and guides that can be accessed from the Ministry's environmental assessment website at

www.ontario.ca/environmentalassessments

The Ministry relies on consultation conducted by proponents when it assesses the Crown's obligations and directs proponents during the regulatory process. Where the Crown's duty to consult is triggered, various additional procedural steps may also be asked of proponents as part of their delegated duty to consult responsibilities. In some situations, the Crown may also become involved in consultation activities.

Ontario will have an oversight role as the consultation process unfolds but will be relying on the steps undertaken and information you obtain to ensure adequate consultation has taken place. To ensure that First Nation and Métis communities have the ability to assess a project's potential to adversely affect their Aboriginal or treaty rights, Ontario requires proponents to undertake certain procedural aspects of consultation.

The proponent's responsibilities for procedural aspects of consultation include:

• Providing notice to the elected leadership of the First Nation and/or Métis communities (e.g., First Nation Chief) as early as possible regarding the project;

- Providing First Nation and/or Métis communities with information about the proposed project including anticipated impacts, information on timelines and your environmental assessment process;
- Following up with First Nation and/or Métis communities to ensure they received project information and that they are aware of the opportunity to express comments and concerns about the project. If you are unable to make the appropriate contacts (e.g. are unable to contact the Chief) please contact the Environmental Assessment and Planning Coordinator at the Ministry's appropriate regional office for further direction.
- Providing First Nation and/or Métis communities with opportunities to meet with appropriate proponent representatives to discuss the project;
- Gathering information about how the project may adversely impact the relevant Aboriginal and/or Treaty rights (for example, hunting, fishing) or sites of cultural significance (for example, burial grounds, archaeological sites);
- Considering the comments and concerns provided by First Nation and/or Métis communities and providing responses;
- Where appropriate, discussing potential mitigation strategies with First Nation and/or Métis communities;
- Bearing the reasonable costs associated with these procedural aspects of consultation, which may include providing support to help build communities' capacity to participate in consultation about the proposed project.
- Maintaining a Consultation Record to show evidence that you, the proponent, completed all the steps itemized above or at a minimum made meaningful attempts to do so.
- Upon request, providing copies of the Consultation Record to the Ministry. The Consultation Record should:
 - summarize the nature of any comments and questions received from First Nation and/or Métis communities
 - \circ describe your response to those comments and how their concerns were considered
 - \circ include a communications log indicating the dates and times of all communications; and
 - o document activities in relation to consultation.

Successful consultation depends, in part, on early engagement by proponents with First Nation and Métis communities. Information shared with communities must be clear, accurate and complete, and in plain language where possible. The consultation process must maintain sufficient flexibility to respond to new information, and we trust you will make all reasonable efforts to build positive relationships with all First Nation and Métis communities contacted. If you need more specific guidance on Aboriginal consultation steps in relation to your proposed project, or if you feel consultation has reached an impasse, please contact the Environmental Assessment and Planning Coordinator at the Ministry's appropriate regional office.

Preliminary Assessment Checklist: First Nation and Métis Community Interests and Rights

In addition to other interests, some main concerns of First Nation and Métis communities may pertain to established or asserted rights to hunt, gather, trap, and fish – these activities generally occur on Crown land or water bodies. As such, projects related to Crown land or water bodies, or changes to how lands and water are accessed, may be of concern to Aboriginal communities.

Please answer the following questions and keep related notes as part of your consultation record. "Yes" responses will indicate a potential adverse impact on Aboriginal or treaty rights.

Where you have identified that your project may trigger rights-based consultation through the following questions, you should arrange for a meeting between you and the Environmental Assessment and Planning Coordinator at the Ministry's appropriate regional office to provide an early opportunity to confirm whether Ontario's duty to consult is triggered and to discuss roles and responsibilities in that event.

| | | YES | NO |
|----|---|-----|----|
| 1. | Are you aware of concerns from First Nation and Métis communities about your project or a similar project in the area? | | |
| | The types of concerns can range from interested inquiries to environmental complaints, and even to land use concerns. You should consider whether the interest represents on-going, acute and/or widespread concern. | | |
| 2. | Is your project occurring on Crown land, or is it close to a water body? Might it change access to either? | | |
| 3. | Is the project located in an open or forested area where hunting or trapping could take place? | | |
| 4. | Does the project involve the clearing of forested land? | | |
| 5. | Is the project located away from developed, urban areas? | | |
| 6. | Is your project close to, or adjacent to, an existing reserve? | | |
| | Projects in areas near reserves may be of interest to the First Nation and Métis communities living there. | | |
| 7. | Will the project affect First Nations and/or Métis ability to access areas of significance to them? | | |
| 8. | Is the area subject to a land claim? | | |
| | Information about land claims filed in Ontario is available from the Ministry of Aboriginal Affairs; information about land claims filed with the federal government is available from Aboriginal Affairs and Northern Development Canada. | | |
| 9. | Does the project have the potential to impact any archaeological sites? | | |

| From: | Dave Maunder |
|--------------|---|
| To: | he.s@aquaforbeech.com |
| Subject: | FW: Notice of Commencement and Public Information Centre 1 for Highway 5 Grindstone Bridge Utility Relocation Class EA and Conceptual Design |
| Date: | September-26-16 13:56:32 |
| Attachments: | image001.jpg |

From: Wang, Winston [mailto:Winston.Wang@hamilton.ca]
Sent: Friday, November 6, 2015 11:55 AM
To: 'Dave Maunder'; 'Chris Denich'
Subject: FW: Notice of Commencement and Public Information Centre 1 for Highway 5 Grindstone Bridge Utility Relocation Class EA and Conceptual Design

FYI.....

Winston Wang, M. A. Sc., P. Eng.

Project Manager, Water & Wastewater Planning Infrastructure Planning & Systems Design Section Hamilton Water, Public Works Department, City of Hamilton 77 James Street North, Suite 400, Hamilton, ON L8R 2K3 Tel: 905-546-2424 Ext. 4092 Fax: 905-546-4491 Email: <u>winston.wang@hamilton.ca</u>

This message is solely for the use of the intended recipient(s) named above and may contain privileged and/or confidential information. If you are not the intended recipient(s) or have received this message in error, please be advised that any retransmission, dissemination, distribution, copying, conversion to hard copies, or other use of this information without the express written permission is strictly prohibited and please delete it from your system. Please think of the environment before printing it. Thank you!

From: Mark LaForme [mailto:Mark.LaForme@newcreditfirstnation.com]
Sent: November-06-15 11:48 AM
To: Wang, Winston
Cc: Megan DeVries
Subject: RE: Notice of Commencement and Public Information Centre 1 for Highway 5 Grindstone Bridge Utility Relocation Class EA and Conceptual Design

Hello Winston, it was a pleasure speaking with you.

Would you please sent the Phase 1 Archaeological Report Regarding this project to: Megan DeVries, MNCFN Department of Consultation and Accommodation Archaeological Coordinator. Her email is: megan.devries@newcreditfirstnation.com

Thank you Winston,

Mark

From: Wang, Winston [mailto:Winston.Wang@hamilton.ca]
Sent: Friday, October 09, 2015 11:31 AM
Cc: 'Dave Maunder'
Subject: Notice of Commencement and Public Information Centre 1 for Highway 5 Grindstone Bridge Utility Relocation Class EA and Conceptual Design

To Whom It May Concern,

The City of Hamilton has initiated a Schedule 'B' Municipal Class Environmental Assessment (Class EA) study for the Highway 5 Grindstone Creek Bridge Utility Relocation and Conceptual Design. The purpose of this Class EA is to identify and evaluate the alternative solutions to permit the replacement and potential relocation of existing water, wastewater, hydro and telecommunications utilities as part of future bridge rehabilitation activities.

We have enclosed for your information a copy of the Notice of Commencement and Public Information Centre (PIC) 1, which will appear in the Flamborough Review on October 29 and November 5, 2015. If you or your office has any comments or input regarding this project, we invite you to complete and return the attached Response Form by **November 5, 2015**.

Thanks,



Winston Wang, M.A.Sc., P. Eng.

Project Manager, Water & Wastewater Planning Infrastructure Planning & Systems Design City of Hamilton | Public Works Department 77 James Street North, Suite 400 Hamilton, ON L8R 2K3 T: 905.546.2424 ext. 4092 winston.wang@hamilton.ca

| From: | Dave Maunder |
|--------------|---|
| To: | he.s@aquaforbeech.com |
| Subject: | FW: Stage 1 Archaeological Study Report for Highway 5 Grindstone Bridge Utility Relocation Class EA |
| Date: | September-26-16 13:55:39 |
| Attachments: | image001.jpg |

From: Wang, Winston [mailto:Winston.Wang@hamilton.ca]
Sent: Friday, August 26, 2016 11:17 AM
To: 'Dave Maunder'
Subject: FW: Stage 1 Archaeological Study Report for Highway 5 Grindstone Bridge Utility Relocation Class EA

FYI.....for EA Report appendix.

Winston Wang, M. A. Sc., P. Eng.

Project Manager, Water & Wastewater Planning Infrastructure Planning & Systems Design Section Hamilton Water, Public Works Department, City of Hamilton 77 James Street North, Suite 400, Hamilton, ON L8R 2K3 Tel: 905-546-2424 Ext. 4092 Fax: 905-546-4491 Email: <u>winston.wang@hamilton.ca</u>

This message is solely for the use of the intended recipient(s) named above and may contain privileged and/or confidential information. If you are not the intended recipient(s) or have received this message in error, please be advised that any retransmission, dissemination, distribution, copying, conversion to hard copies, or other use of this information without the express written permission is strictly prohibited and please delete it from your system. Please think of the environment before printing it. Thank you!

From: Megan DeVries [mailto:Megan.DeVries@newcreditfirstnation.com]
Sent: November-06-15 11:58 AM
To: Wang, Winston
Subject: RE: Stage 1 Archaeological Study Report for Highway 5 Grindstone Bridge Utility Relocation Class EA

Thank you!

Megan DeVries, M.A. Archaeological Coordinator Department of Consultation and Accommodation Mississaugas of the New Credit First Nation

Phone: (905) 768-4260
Cell: (289) 527-2763
Email: megan.devries@newcreditfirstnation.com

This e-mail and any files transmitted with it are confidential and intended solely for the use of the individual or entity to whom they are addressed. If you are not the intended recipient, you are notified that disclosing, copying, distributing or taking any action in reliance on the contents of this information is strictly prohibited. Please note that any views or opinions presented in this e-mail are

solely those of the author and do not necessarily represent those of the Mississaugas of the New Credit First Nation.

From: Wang, Winston [mailto:Winston.Wang@hamilton.ca]
Sent: Friday, November 06, 2015 11:54 AM
To: Megan DeVries
Subject: Stage 1 Archaeological Study Report for Highway 5 Grindstone Bridge Utility Relocation Class EA

Good Morning Megan,

Please find the attached Stage 1 Archaeological Study Final Report for Highway 5 Grindstone Bridge Utility Relocation Class Environmental Assessment (EA). If you have any concerns, please let me know.

Thanks,



Winston Wang, M.A.Sc., P. Eng.

Project Manager, Water & Wastewater Planning Infrastructure Planning & Systems Design City of Hamilton | Public Works Department 77 James Street North, Suite 400 Hamilton, ON L8R 2K3 T: 905.546.2424 ext. 4092 winston.wang@hamilton.ca
 From:
 Minkin, Dan (MTCS)

 To:
 Wang, Winston

 Subject:
 Highway 5 Grindstone Creek Bridge Utility Relocation and Conceptual Design - MTCS Comments

 Date:
 November-20-15 11:08:22

 Attachments:
 2015-11-19 - Highway 5 Grindstone Creek Bridge Utility Relocation and Conceptual Design - MTCS Coments.pdf

Please see attached.

Dan Minkin

Heritage Planner Ministry of Tourism, Culture and Sport Culture Division | Programs and Services Branch | Culture Services Unit 401 Bay Street, Suite 1700 Toronto, Ontario M7A 0A7 Tel. 416.314.7147 | Fax. 416.314.7175 Ministry of Tourism, Culture and Sport

Culture Services Unit Programs and Services Branch 401 Bay Street, Suite 1700 Toronto ON M7A 0A7 Tel: 416 314 7147 Fax: 416 212 1802

November 19, 2015 (EMAIL ONLY)

Winston Wang, M. A. Sc., P. Eng. Project Manager City of Hamilton 77 James Street North, Suite 400 Hamilton, ON P0P 0P0 E: Winston.Wang@hamilton.ca

Ministère du Tourisme, de la Culture et du Sport



Unité des services culturels Direction des programmes et des services 401, rue Bay, Bureau 1700 Toronto ON M7A 0A7 Tél: 416 314 7147 Téléc: 416 212 1802

| RE: | MTCS file #: | 0003811 |
|-----|--------------|--|
| | Proponent: | City of Hamilton |
| | Subject: | Notice of Commencement |
| | - | Highway 5 Grindstone Creek Bridge Utility Reocation and Conceptual |
| | | Design |
| | Location: | City of Hamilton, Ontario |

Dear Mr. Wang:

Thank you for providing the Ministry of Tourism, Culture and Sport (MTCS) with the Notice of Commencement for your project. MTCS's interest in this EA project relates to its mandate of conserving Ontario's cultural heritage, which includes:

- Archaeological resources, including land-based and marine;
- Built heritage resources, including bridges and monuments; and,
- Cultural heritage landscapes.

Under the EA process, the proponent is required to determine a project's potential impact on cultural heritage resources.

While some cultural heritage resources may have already been formally identified, others may be identified through screening and evaluation. Aboriginal communities may have knowledge that can contribute to the identification of cultural heritage resources, and we suggest that any engagement with Aboriginal communities includes a discussion about known or potential cultural heritage resources that are of value to these communities. Municipal Heritage Committees, historical societies and other local heritage organizations may also have knowledge that contributes to the identification of cultural heritage resources.

Archaeological Resources

Your EA project may impact archaeological resources and you should screen the project with the MTCS <u>Criteria for Evaluating Archaeological Potential</u> to determine if an archaeological assessment is needed. MTCS archaeological sites data are available at <u>archaeologicalsites @ontario.ca</u>. If your EA project area exhibits archaeological potential, then an archaeological assessment (AA) should be undertaken by an archaeologist licenced under the *OHA*, who is responsible for submitting the report directly to MTCS for review.

Built Heritage and Cultural Heritage Landscapes

The MTCS <u>Criteria for Evaluating Potential for Built Heritage Resources and Cultural Heritage</u> <u>Landscapes</u> should be completed to help determine whether your EA project may impact cultural heritage resources. The Clerk for the City of Hamilton can provide information on property registered or designated under the Ontario Heritage Act. Municipal Heritage Planners can also provide information that will assist you in completing the checklist.

If potential or known heritage resources exist, MTCS recommends that a Heritage Impact Assessment (HIA), prepared by a qualified consultant, should be completed to assess potential project impacts. Our Ministry's *Info Sheet #5: Heritage Impact Assessments and Conservation Plans* outlines the scope of HIAs. Please send the HIA to MTCS for review, and make it available to local organizations or individuals who have expressed interest in heritage.

Environmental Assessment Reporting

All technical heritage studies and their recommendations are to be addressed and incorporated into EA projects. Please advise MTCS whether any technical heritage studies will be completed for your EA project, and provide them to MTCS before issuing a Notice of Completion. If your screening has identified no known or potential cultural heritage resources, or no impacts to these resources, please include the completed checklists and supporting documentation in the EA report or file.

Thank you for consulting MTCS on this project: please continue to do so through the EA process, and contact me for any questions or clarification.

Sincerely,

Dan Minkin Heritage Planner Dan.Minkin@Ontario.ca

It is the sole responsibility of proponents to ensure that any information and documentation submitted as part of their EA report or file is accurate. MTCS makes no representation or warranty as to the completeness, accuracy or quality of the any checklists, reports or supporting documentation submitted as part of the EA process, and in no way shall MTCS be liable for any harm, damages, costs, expenses, losses, claims or actions that may result if any checklists, reports or supporting documents are discovered to be inaccurate, incomplete, misleading or fraudulent.

Please notify MTCS if archaeological resources are impacted by EA project work. All activities impacting archaeological resources must cease immediately, and a licensed archaeologist is required to carry out an archaeological assessment in accordance with the Ontario Heritage Act and the Standards and Guidelines for Consultant Archaeologists.

If human remains are encountered, all activities must cease immediately and the local police as well as the Cemeteries Regulation Unit of the Ministry of Government and Consumer Services must be contacted. In situations where human remains are associated with archaeological resources, MTCS should also be notified to ensure that the site is not subject to unlicensed alterations which would be a contravention of the Ontario Heritage Act. Dear Mr. Wang,

Please find letter attached.

Regards,

RHIYA SINGH

Ontario Region l Région de l'Ontario •

Canadian Environmental Assessment Agency I Agence canadienne d'évaluation environnementale •

55 St. Clair Avenue East, Suite 907 Toronto ON M4T 1M2 I 55 avenue St. Clair Est pièce 907 Toronto ON M4T 1M2 •

Government of Canada | Gouvernement du Canada •



Canadian Environmental Assessment Agency

55 St. Clair Avenue East, Room 907 Toronto ON M4T 1M2 Agence canadienne d'évaluation environnementale

> 55, avenue St. Clair Est, pièce 907 Toronto ON M4T 1M2

November 19, 2015

Sent by e-mail

Mr. Winston Wang, M.A. Sc., P. Eng. Project Manager City of Hamilton 77 James Street North, Suite 400 Hamilton, ON L8R2K3 Winston.wang@hamilton.ca

Dear Mr. Wang,

Re: Information on the Canadian Environmental Assessment Act, 2012

Thank you for your correspondence regarding Highway 5 Grindstone Creek Bridge Utility Relocation and Conceptual Design.

The Canadian Environmental Assessment Act, 2012 (CEAA 2012) focuses federal environmental reviews on projects that have the potential to cause significant adverse environmental effects in areas of federal jurisdiction and applies to physical activities described in the *Regulations Designating Physical Activities* (the Regulations). Based on the information provided, your project does not appear to be described in the Regulations. **Kindly review the Regulations to confirm applicability to the proposed project.**

According to section 25 (c) of the Regulations the construction, operation, decommissioning and abandonment of a new all-season public highway that requires a total of 50 km or more of new right of way may require a Federal Environmental Assessment.

If you believe the project is not subject to a federal environmental assessment, and do not submit a project description, we kindly request that you remove the Agency from your distribution list. If you have questions, please get in touch with our office through the switchboard at 416-952-1576. The attachment that follows provides web links to useful legislation, regulation, and guidance documents.

Sincerely,

Anjala Puvananathan Director, Ontario Region Canadian Environmental Assessment Agency

Attachment – Useful Legislation, Regulation, and Guidance Documents

Attachment – Useful Legislation, Regulation, and Guidance Documents

For more information on CEAA 2012, please access the following links on the Canadian Environmental Assessment Agency's (the Agency) website:

Overview of CEAA 2012 http://www.ceaa.gc.ca/default.asp?lang=En&n=16254939-1

Regulations Designating Physical Activities, and Prescribed Information for a Description of a Designated Project Regulations http://www.ceaa.gc.ca/default.asp?lang=En&n=9EC7CAD2-1

If your project is in a federally designated wildlife area or migratory bird sanctuary please check section 1 of the Regulations, which details the designated projects specific to those locations.

If it appears that CEAA 2012 may apply to your proposed project, you must provide the Agency with a description of the proposed project. Please see the link below to the Agency's guide to preparing a project description.

Guide to Preparing a Description of a Designated Project <u>http://www.ceaa.gc.ca/63D3D025-2236-49C9-A169-</u> <u>DD89A36DA0E6/Guide to Preparing a Description of a Designated Project</u> under CEAA 2012.pdf



City of Hamilton City Hall, 71 Main Street West Hamilton, Ontario, Canada L8P 4Y5 www.hamilton.ca Hamilton Water Division, Public Works Department Physical Address: 77 James Street North, Suite 400, Hamilton, Ontario, L8R 2K3 Phone: 905-546-2424 ext. 2087 Fax: 905-546-4491 Email: Sharon.MacPherson-Nemeth@hamilton.ca

October 9, 2015

Ms. Louise Knox Canadian Environmental Assessment Agency 55 St. Clair Ave. E., Room 907 Toronto, ON M4T 1M2

Re: Notice of Commencement and Public Information Centre (PIC) #1 Schedule 'B' Municipal Class Environmental Assessment Study for the Highway 5 Grindstone Creek Bridge Utility Relocation and Conceptual Design

Dear Ms. Knox:

The City of Hamilton has initiated a Schedule 'B' Municipal Class Environmental Assessment study (Class EA) for the Highway 5 Grindstone Creek Bridge Utility Relocation and Conceptual Design. The purpose of this Class EA is to identify and evaluate the alternative solutions to permit the replacement and potential relocation of existing water, wastewater, hydro and telecommunications utilities as part of future bridge rehabilitation activities.

We have enclosed for your information a copy of the Notice of Commencement, which will appear in the Flamborough Review on October 29 and November 5, 2015. If your agency/office has any comments or input regarding this project, we invite you to complete and return the attached Response Form by **November 5, 2015**.

For further information or if you wish to provide input regarding this project, please contact the undersigned at 905-546-2424 ext. 4092 or via email at (winston.wang@hamilton.ca).

Yours truly,

Winston Wang, M. A. Sc., P. Eng. Project Manager, Water & Wastewater Planning

| Ha | milton | RESPONSE F City of Hamil Municipal Class Environmenta Highway 5 Grindstone Creek Br And Conceptual | ton al Assessment Study idge Utility Relocation |
|------|-----------------------------------|--|---|
| 1. | Contact | Name: | |
| 2. | Ministry/ | Agency/Office: | |
| 3. | | | |
| | | Postal Code: | |
| | Phone N | lo.: | |
| | Email: _ | | |
| 4. | Please n necessa | ote specific comments and/or concer ry): | ns (please attach additional sheets if |
| | | | 1. |
| | | | |
| | | | |
| | | a the second | |
| 5. | Do you v including | vish to be notified for continued involv project implementation? Yes | ement in the project process, up to and No |
| Sign | ature | | Date |
| Plea | se return th | is form to: | |
| | Project M City of H 77 Jame | | |
| | Phone: Fax: Email: | 905-546-2424 ext. 4092 905-546-4491 <u>Winston.Wang@hamilton.ca</u> | |
| | | | |
| | | | |
| | | | |

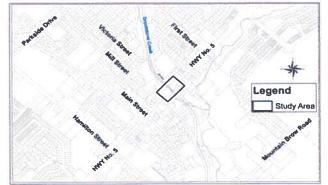
Thank you for your participation in this study.



Highway 5 Grindstone Creek Bridge Utility Relocation Schedule "B" Class Environmental Study

Project Background

The City of Hamilton has initiated a Schedule 'B' Class Environmental Assessment (EA) study for the Highway 5 Grindstone Creek Utility Relocation and Conceptual design. The purpose of this Class EA is to identify and evaluate the alternative solutions to permit the replacement and potential relocation of existing water, wastewater, hydro and telecommunications utilities as part of the future bridge rehabilitation activities. This study includes public and review agency consultation, evaluation of alternatives, assessment of the impacts of the proposed works, and identification of measures to mitigate any adverse impacts. Upon completion of the study a project File documenting the planning and decision making process followed, will be prepared and made available for public review.



The Study Process

This Study will follow the planning and design process as defined in the Municipal Engineers Association Municipal Class Environmental Assessment document (October 2000, as amended in 2007 & 2011).

Public Information Centre (PIC) No. 1

Two (2) PIC sessions will be held in association with this Study. The PIC No. 1 is scheduled for:

| Date: | November 5, 2015 |
|-----------|--------------------------|
| Time: | 6:00 pm to 8:00 pm |
| Location: | Knox Presbyterian Church |
| | 80 Mill Street North, |
| | Waterdown, ON LOR 2H0 |

We would like to hear from you

We are interested in hearing any comments or concerns you may have with respect to this study. Comments received through the course of the study will be considered in selecting the preferred solution. Information will be collected in accordance with the Municipal Freedom of Information and Protection of Privacy Act. With the exception of personal information, all comments will be become part of the public record. If you would like more information or would like to be placed on the Study mailing list, please contact:

Winston Wang, M. A. Sc., P. Eng. Project Manager City of Hamilton 77 James Street North, Suite 400 Hamilton, ON L&R 2K3 Phone: 905-546-2424 ext. 4092 Fax: 905-546-4491 Email: Winston,Wang@hamilton.ca

Please contact the Project Manager regarding disability accomodation requirements.

This Notice Issued October 29th and November 5, 2015.

| From: | Dave Maunder |
|----------|--------------------------|
| To: | he.s@aquaforbeech.com |
| Subject: | FW: Shapefiles? |
| Date: | September-26-16 13:52:44 |

From: Wang, Winston [mailto:Winston.Wang@hamilton.ca]
Sent: Friday, August 26, 2016 11:19 AM
To: 'Dave Maunder'
Subject: FW: Shapefiles?

FYI.....for EA Report appendix.

Winston Wang, M. A. Sc., P. Eng.

Project Manager, Water & Wastewater Planning Infrastructure Planning & Systems Design Section Hamilton Water, Public Works Department, City of Hamilton 77 James Street North, Suite 400, Hamilton, ON L8R 2K3 Tel: 905-546-2424 Ext. 4092 Fax: 905-546-4491 Email: <u>winston.wang@hamilton.ca</u>

This message is solely for the use of the intended recipient(s) named above and may contain privileged and/or confidential information. If you are not the intended recipient(s) or have received this message in error, please be advised that any retransmission, dissemination, distribution, copying, conversion to hard copies, or other use of this information without the express written permission is strictly prohibited and please delete it from your system. Please think of the environment before printing it. Thank you!

From: Melanie Vincent [mailto:melanievincent21@yahoo.ca] Sent: January-04-16 5:42 PM To: Wang, Winston Subject: Shapefiles?

Hi Winston, our mapping expert needs more information, can you please provide the GPS coordinates of the area? (the 4 "corners" of the area)? Thanks!

Mélanie Vincent, M.Sc.AJS Cell / SMS: (418) 580-4442

<u>melanievincent21@yahoo.ca</u> Gestion MV Management Gestion de projets / Project Management

----- Forwarded Message -----From: "Wang, Winston" <<u>Winston.Wang@hamilton.ca</u>> To: 'Melanie Vincent' <<u>melanievincent21@yahoo.ca</u>> Sent: Monday, January 4, 2016 9:57 AM Subject: RE: Shapefiles?

Hi Melanie,

Since this project lies in a big area and there is no specific boundary for such a small patch in Shapefiles, please see the attached pdf file to get a clear picture where the study area is at. Basically it is the red line boundary in the pdf file, and the green boundary is the main focus, though.

Is this OK?

Winston

From: Melanie Vincent [mailto:melanievincent21@yahoo.ca] Sent: January-04-16 9:14 AM To: Wang, Winston Subject: Re: Shapefiles?

Hi Winston, I am not very familiar with this, but basically, just a simple layer that shows the exact boundaries of the area, this would suffice. Is that possible?

Mélanie Vincent, M.Sc.AJS

Cell / SMS: (418) 580-4442 melanievincent21@yahoo.ca Gestion MV Management Gestion de projets / Project Management

From: "Wang, Winston" <<u>Winston.Wang@hamilton.ca</u>> To: 'Melanie Vincent' <<u>melanievincent21@yahoo.ca</u>> Sent: Monday, January 4, 2016 8:12 AM Subject: RE: Shapefiles?

Good Morning Melanie,

Happy New Year!

I am wondering which layer(s) of the shapefiles you are interested in for the study area. Could you please be specific as the shapefiles are too large and we can only supply files in certain size?

Regards,

Winston Wang, M. A. Sc., P. Eng.

Project Manager, Water & Wastewater Planning Infrastructure Planning & Systems Design Section Hamilton Water, Public Works Department, City of Hamilton 77 James Street North, Suite 400, Hamilton, ON L8R 2K3 Tel: 905-546-2424 Ext. 4092 Fax: 905-546-4491 Email: winston.wang@hamilton.ca

This message is solely for the use of the intended recipient(s) named above and may contain privileged and/or confidential information. If you are not the intended recipient(s) or have received this message in error, please be advised that any retransmission, dissemination, distribution, copying, conversion to hard copies, or other use of this information without the express written permission is strictly prohibited and please delete it from your system. Please think of the environment before printing it. Thank you!

From: Melanie Vincent [mailto:melanievincent21@yahoo.ca] Sent: January-02-16 3:02 PM To: Wang, Winston Subject: Shapefiles?

Good Day mr. Wang, sorry for the delay in response, we are a very small team and we are overloaded. Concerning the attached letter and further to your call a few week ago, yes we are interested to and we would like to know if the shapefiles of the study area can be sent to us so that we can determine if we have any archaeological sites in the area or its buffer zone. Can we receive them please? Thank you,

Mélanie Vincent, M.Sc.AJS Cell / SMS: (418) 580-4442

<u>melanievincent21@yahoo.ca</u> Gestion MV Management Gestion de projets / Project Management

Tina Durand Secrétaire exécutive du Conseil et du Grand Chef Conseil de la Nation huronne-wendat 255, Place Chef Michel Laveau Wendake (Québec) G0A 4V0 418-843-3767





Highway 5 – Grindstone Creek Bridge Utility Relocation Class Environmental Assessment and Conceptual Design

Appendix D – 8

Public Information Centre #1

Public Communications

November 2015

| From: | Dave Maunder | | | |
|--------------|---|--|--|--|
| To: | he.s@aquaforbeech.com | | | |
| Subject: | FW: Replace of Grindstone Bridge Dundas St. Waterdown | | | |
| Date: | September-26-16 14:03:06 | | | |
| Attachments: | ~WRD000.jpg | | | |
| | image001.jpg | | | |
| | image002.jpg | | | |
| | image003.jpg | | | |
| | image004.jpg | | | |
| | image005.jpg | | | |
| | image006.jpg | | | |
| | image007.jpg | | | |
| | image008.jpg | | | |

From: Wang, Winston [mailto:Winston.Wang@hamilton.ca]
Sent: Tuesday, October 13, 2015 1:59 PM
To: 'Dave Maunder'
Subject: FW: Replace of Grindstone Bridge Dundas St. Waterdown

FYI.....

From: Sent: October-13-15 1:55 PM To: Wang, Winston Cc: Partridge, Judi Subject: RE: Replace of Grindstone Bridge Dundas St. Waterdown

Thanks for the update Winston. I trust that all of the necessary road infrastructure outlined in Councillor Partridge's e-mail will be in place prior to the bridge replacement in 2018/2019. If this cannot be achieved, the City has a responsibility to achieve in the New 5th PIC

advise its taxpayers at the Nov. 5th PIC.

Regards,

 From: Wang, Winston [mailto:Winston.Wang@hamilton.ca]

 Sent: October-13-15 1:26 PM

 To: Partridge, Judi <<u>ludi.Partridge@hamilton.ca</u>>;

 Cc: Moore, Gary <<u>Gary.Moore@hamilton.ca</u>>; Yong-Lee, Sally <<u>Sally.Yong-Lee@hamilton.ca</u>>; Morrison, Alison <<u>Alison.Morrison@hamilton.ca</u>>;

 Subject: RE: Replace of Grindstone Bridge Dundas St. Waterdown

Hello All,

Thanks Councillor Partridge and Brad for your concerns regarding traffic mitigation during the rehabilitation of the bridge in Waterdown. This is why we are having Public Information Centre (PIC) regarding this project. We will review all the potential options for mitigating traffic issue for each alternative and during each stage of bridge rehab. Therefore, I will be working with our consultants and contacting staff who handling bypass projects for their inputs. Having said this, you are welcome to come to our first PIC on Nov. 5th at 80 Mill Street N, Waterdown, from 6:00pm to 8:00pm.

Regards,

Winston Wang, M. A. Sc., P. Eng. Project Manager, Water & Wastewater Planning Infrastructure Planning & Systems Design Section Hamilton Water, Public Works Department, City of Hamilton 77 James Street North, Suite 400, Hamilton, ON L8R 2K3 Tel: 905-546-2424 Ext. 4092 Fax: 905-546-4491 Email: <u>winston.wang@hamilton.ca</u>

This message is solely for the use of the intended recipient(s) named above and may contain privileged and/or confidential information. If you are not the intended recipient(s) or have received this message in error, please be advised that any retransmission, dissemination, distribution, copying, conversion to hard copies, or other use of this information without the express written permission is strictly prohibited and please delete it from your system. Please think of the environment before printing it. Thank you!

To:

Cc: Moore, Gary; Yong-Lee, Sally; Morrison, Alison; Wang, Winston Subject: RE: replace of Grindstone Bridge dundas St. Waterdown

Hello

Thank you for the email. I appreciate you taking the time to send your concerns regarding the timing of the replacement of the bridge on Dundas St., just east of Mill St. Waterdown. I'll ask staff on this email to review the email below and respond with how the traffic mitigation will be handled, especially with the timing of the construction of the new East West Bypass corridors, North South Bypass Corridor and upgrade to Parkside Drive. As you have indicated, closing Dundas St. to replace the bridge would create traffic chaos in Waterdown where it is already an issue.

Note, we are in the process of setting up a public meeting for the bridge replacement for a date in November. I'll ask that staff handling the Bypass projects also attend this public meeting as I know there will be lots of concerned residents.

Kind regards, Judi

Councillor Judi Partridge Ward 15 East Flamborough Waterdown, Carlisle, Millgrove West to Sydenham Rd ~ North to Conc. 14 City of Hamilton 905-546-2713 Admin Alison Morrison 905-546-3944 www.hamilton.ca www.judipartridge.ca

The city of Hamilton Lobbyist Registry is now in effect. Anyone who does not live or own a business in the Ward Councillors riding who wishes to communicate with that Councillor must first register as a Lobbyist. More information: www.hamilton.ca/lobbyistregistry

From: Sent: October-01-15 5:34 PM To: Partridge, Judi Subject: RE: Councillor Partridge's September / October 2015 E-NEWS

Hi Judy,

Hope all is well. I have just learned of the need to replace the Dundas St. bridge in 2018/2019. What assurances do the residents of Waterdown have that the proposed road infrastructure (i.e. Parkside Drive, Waterdown Rd. Mountain Brow) will be completed <u>prior</u> to the closure of Dundas Street? I would also like to know if the bridge replacement is time sensitive and whether it can be delayed until such time as 2 very large road projects are completed? Based on the timing in your newsletter, I would be very surprised if <u>both</u> projects can be completed in time.

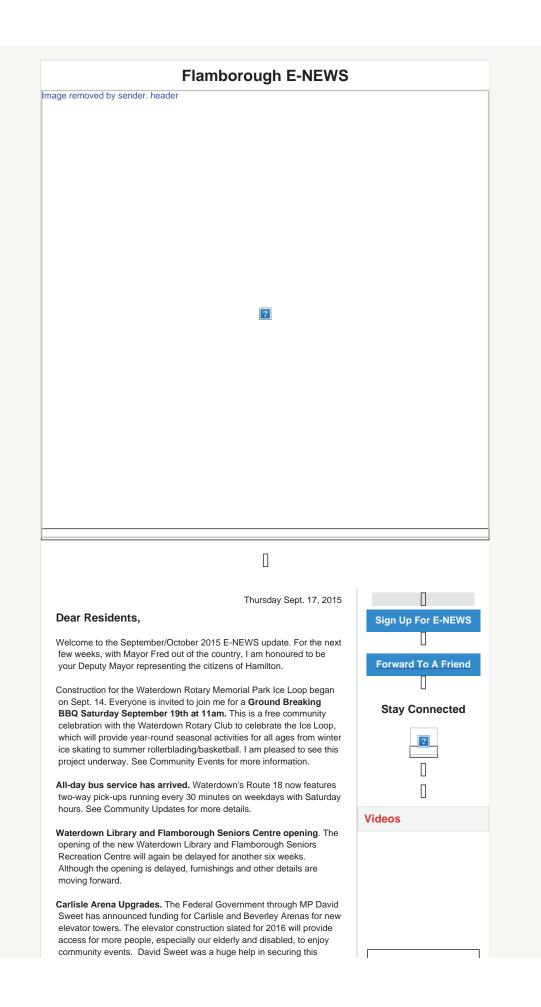
One last concern Judi, with the Dundas Street closure, how will emergency services (e.g. fire, abmbulance) can access to neighbourhoods east of the Grindstone Creek if there is an accident on Parkside Drive? How will the at-grade crossing of the CPR line be dealt with in the event that emergency vehicles need access? There are some serious potential logistical issues here that will need to addressed so that the residents can have some peace of mind moving forward. Thank you in advance for your consideration of these questions and concerns Judi.

Best regards,



From: Councillor Judi Partridge [mailto:judi.partridge@hamilton.ca] Sent: September-17-15 11:52 AM To:

Subject: Councillor Partridge's September / October 2015 E-NEWS



funding, and we are all very grateful.

New Stop Lights. A stop light is being added to the Flamborough Centre intersection of Centre Road and Concession 6. The project has a projected completion date of mid-October. It will include a fully functioning light with wide ladder crosswalks for added pedestrian safety. The next phase of improvements will include sidewalks down to the elementary school in 2016. Flamborough Centre, Parent Council, Businesses and Residents in the area have been requesting much needed safety improvements, and I am pleased to see these improvements underway. A new full functioning stop light is also being installed on Dundas St. at Riley Street, to be completed by the end of October. This will allow for the proper flow of traffic and access from Riley St. onto Dundas St. In Community Updates, you will see the upgrades to Parkside Drive coming in spring 2016, which will include additional stoplights and pedestrian crosswalks.

Rural roads being upgraded. Several rural roads will be resurfaced and upgraded, with bridge work, new stop signs and caution lights. These adjustments are being made in response to resident requests for added safety features. The upgrades to Centre Road/Carlisle Road will move forward to completion with construction to close William Street and final paving and curb work. New intersection lines will also be added to the Carlisle Road intersection at Highway 6.

Police issuing speeding tickets in rural areas. Hamilton Police are monitoring vehicle speeds on rural roads in Flamborough, Millgrove, Carlisle, and other areas of Ward 15. In meetings with police, I have expressed that speeding is a resident concern in this Ward, and should remain a priority. Speeders will be ticketed over the next several weeks - please slow down.

Flamborough Chili Festival is fast approaching. Mark your calendars for next Tuesday Sept. 22 from 4pm to 8pm to join your community for some great chili and entertainment in support of the Flamborough Women's Resource Centre. Ten local restaurants will prepare their best Chili to compete for awards, so please come and support them. All proceeds will directly support the various FWRC programs for disadvantaged women and their families in Flamborough. See Community Events for more details, and I hope to see you all there!

We have a number of exciting community developments in the works for 2015/2016, including road work, sidewalks, renovations, and new builds. For a detailed list, please click here.

With warm regards,

Councillor Judi Partridge Flamborough Ward 15 (905)-546-2713

Ward 15 Community Profile

Please select the link below to view the City of Hamilton Ward Profile for Ward 15 Flamborough.

The Profile contains an overview of the ward's features, assets and various indicators of socio-demographic characteristics.

Ward 15 Profile

Police Updates

Please select the link below to view up-to-date police reports for our community.

2015 Community Updates for Ward 15 2015 Waterdown Oh Canada Ribfest

Police Updates

Community Updates

Waterdown Transit

Tuesday Sept. 8 marked the first day Waterdown's improved all-day bus service.

The new service includes two-way pickups running every 30-minutes on Waterdown Rd., Mill St., Dundas St., Horseshoe Cres., Clappison Ave., Hollybush Dr., Parkside Dr., Spring Creek Dr., Burke St., and service to the Walmart Supercentre. Small commuter buses will be used, and Saturday daytime service times have been added.

Both routes will travel to the Aldershot GO/VIA Station, with connections to Burlington Transit for trips into Burlington and Hamilton. More information and a transit map is available <u>here.</u>

New Waterdown Library and Flamborough Seniors Recreation Centre

The grand opening of the new Waterdown Library and Flamborough Seniors Recreation Centre (163 Dundas Street East) has been delayed. Staff are currently awaiting a shipment of doors for the new facility, which could push the project's expected completion date to November 2015.

The 23,500 square foot, multi-use facility will contain:

- Flamborough Seniors Recreation Centre
- Flamborough Archives run by the Flamborough Heritage Society
- Flamborough Information and Community Service
- Flamborough Municipal Service Centre

available here.

The new Waterdown Library's facility has been described by some residents as "a jewel" with "exceptional lighting". We look forward to the grand opening! More information and pictures of the construction are

The current Waterdown Library and the Millgrove Library will remain open until the new facility is ready to open. Once Millgrove Library closes, a Bookmobile will open every Tuesday from 6-8pm outside Millgrove Public School. More information can be found here.

Road Improvements in Waterdown

| Image remo | ved by sender. | | |
|------------|----------------|---|--|
| | | | |
| | | | |
| | | | |
| | | | |
| | | | |
| | | | |
| | | | |
| | | ? | |
| | | | |
| | | | |
| | | | |
| | | | |
| | | | |
| | | | |
| | | | |
| | | | |

Parkside Drive Improvements

Construction for the Parkside Drive Improvement Plan will begin in 2015/2016. It will include a three-lane upgrade with continuous centre turning between Main Street West and Highway #6. Further updates will include new sidewalks, bike lanes, three new stoplight intersections and pedestrian crossings. Currently City staff members are designing the plan and negotiating land acquisitions. <u>Click here for more information</u>.

Waterdown East-West Corridor

Construction for the corridor will begin in 2016/2017 in phases. The corridor will run north from Dundas Street East with a new road up to Parkside Drive between Spring Creek and Evans Road. It will run west on Parkside Drive curving north behind Alexander Place, then west again over to connect with Highway #6 just south of the 5th Concession. The project is currently in the detail design phase. <u>Click here for more information</u>.

Waterdown North-South Corridor

Construction for the corridor will begin in 2016/2017. The corridor will run from Craven Avenue in Burlington to Dundas Street East in Waterdown. The project will initially widen Waterdown Road to three lanes, and will also widen Mountain Brow Road to four lanes. In order to complete the project, portions of land will need to be purchased along the corridor. <u>Click here for more information</u>.

Replacing the Dundas St. CP Pacific bridge

Construction will start in 2018/2019, and this will be the final phase of the corridor projects. Construction will require road closure, and therefore the construction above must be completed first. This project will include the resurfacing of Dundas St. from the bridge up Vinegar Hill.

Highway 5 & 6 Interchange

Twelve properties on the west side of Highway 6, south of Parkside Drive, have been purchased by the Ministry of Transportation in preparation for the future Highway 5 and 6 Interchange. The purpose of these improvements is to enhance traffic flow and address future capacity issues within the area. The project's completion is driven by the Ministry of Transportation's Provincial Budget, and therefore the City has no authority over construction timelines. The project is currently in the detail design phase. <u>Click here for more information</u>.

Keep Hamilton Warm

Fall is fast approaching, which means that cooler weather is on its way. As you go through your closets for the fall season and back to school, please keep in mind those in need.

If you have any new, gently loved or handmade clothing still in good shape that can be donated, please contact Keep Hamilton Warm. Men's clothing has been going to the Salvation Army Soup Truck. Women's and babies' clothing has been going to the Good Shepherd Women's and Family Shelters. Winter kids clothing will go to Lake Avenue School and Elizabeth Bagshaw School. Donations of wool and knitting supplies are also needed for the knitting group, who knit items for the Good Shepherd Shelters in Hamilton.

Please email <u>keephamiltonwarm@gmail.com</u> to discuss a donation, and thank you in advance for your support.

Hamilton's One-Stop for Business

Located on the first floor of City Hall (71 Main Street West), One-Stop for Business contains resources and assistance for small and mediumsized businesses looking to open and grow in Hamilton. One-Stop includes business licensing and facilitation staff, as well as the Small Business Enterprise Centre (SBEC).

The SBEC, a division of the Economic Development Department, offers guidance, programs and materials for entrepreneurs wishing to start, run or expand their businesses. Through a network of sponsors including the City of Hamilton and the Ministry of Economic Trade and Employment, the SBEC is able to offer access to professionals (lawyers, accountants, marketing consultants, etc.), free consultation sessions, business development seminars, workshops, and programs for entrepreneurs.

For more information on workshops and programs, click here.

Community Events

Millgrove School Carnival

When: Thursday September 17th, 2015

Time: 4pm - 8pm

Where: Millgrove Elementary School, 375 Concession 5 West

Everyone is invited to attend the Millgrove School Carnival on Thursday September 17th from 4 - 8pm! The school hopes to raise enough funds at the carnival for resources and school activities for the 2015- 2016 school year. The School Council will use the money for school trip subsidies, educational resources and playground maintenance and improvement. Money will also be used to fund two long held Millgrove School traditions - the annual Christmas Dinner & Skate and the annual Go-for-Green Day.

So come on out for amazing food, games and inflatable fun in support of Millgrove students!

Waterdown Farmers' Market

When: Every Saturday from May 30th to October 24th

Time: 8am - 1pm

Where: Parking lot of the Waterdown Royal Canadian Legion, 79 Hamilton Street North

The highly anticipated Waterdown Farmers' Market will be back again this spring, bringing urban and rural communities together. Local vendors bring products ranging from fruit, vegetables, artisan cheese, organic wine, free-range eggs, tea, artisan bread, pastries and ethically raised antibiotic and hormone-free meat. The market offers an even mix of organic and conventional vendors, an on-site fair trade organic coffee cafe, live music and free parking. Come one, come all!

Waterdown Rotary Memorial Park Ice Loop

When: Saturday September 19th, 2015

Time: 11am

Where: Memorial Park, 200 Hamilton Street

Everyone is invited to attend a special Ground Breaking Ceremony for the much anticipated construction of the Waterdown Rotary Memorial Park Ice Loop on **Saturday Sept. 19 at 11am** in Memorial Park.

Construction of the Waterdown Rotary Memorial Park Ice Loop is being funded in partnership by the City of Hamilton and the Waterdown Rotary Club. The artificial Ice Loop is a multi-use recreational facility, which will host various seasonal activities throughout the year including skating in the winter and rollerblading/basketball in the warmer months. Following the ground breaking ceremony, please stay and enjoy a free barbecue hosted by the Waterdown Rotary to celebrate the Ice Loop!

Waterdown Creative Crawl

When: Saturday September 19th, 2015

Time: 10am - 4pm

Where: Creativworks Art Studio - 23 Main Street South, Waterdown

Everyone is invited to tour local businesses in downtown Waterdown this Saturday as part of the Waterdown Creative Crawl! Visit participating merchants to receive a passport and stamps at each location. All passports will be entered into a draw to receive 1 of 8 free fall programs!

Participating merchants include:

-Beanermonkey chocolates - chocolate making classes -Yoga Shala - yoga classes -Bliss Restsurant- health and wellness food -The Creative Hub -Creative Hub -Creative insight pottery - pottery classes -Creativworks art studio- visual art classes -Kinstruct Health - wellness services -Waterdown Jewellers - jewelry classes -Copper Kettle Cafe - entertainment Ice cream from Laurel's freezer will be available at the Waterdown Farmers' Market. Face painting, henna, art and pottery demonstrations as well as food and refreshments will also be offered along the crawl. We hope to see you there!

Waterdown Terry Fox Run

When: Sunday September 20th, 2015

Time: Registration will begin at 7:30am and the run will commence at 9am

Where: Memorial Park, 200 Hamilton Street

Join your community and run, walk, ride or wheel for cancer research in the annual Terry Fox Run. The route will begin at 9am at Memorial Park and run through Waterdown on a 2.5km and 5km path. All are welcome, and there is no entry fee or minimum pledge. For route information, click <u>here.</u>

The Flamborough Women's Resource Centre's Annual Chili Fest

When: Tuesday Sept. 22nd, 2015 Time: 4-8pm Where: The Waterdown Legion, 79 Hamilton St N, Waterdown

Everyone is invited to join the Flamborough Women's Resource Centre for their 3rd annual Chili Fest on Tuesday September 22nd, 2015 at the Waterdown Legion. The funds raised will go directly to maintaining and advancing the resources, support, legal advocacy and counselling programs available at the FWRC for women in the Flamborough community.

Last year, over 500 people attended Chili Fest, and the FWRC received tremendous feedback about the evening. This year's event promises to be full of friendly competition and family fun. So please join us for an evening of delicious chili in support a great cause!

2015 Annual Sport Volunteer Appreciation Awards Banquet

When: Thursday September 24th, 2015

Time: 6pm

Location: Hamilton Convention Centre, 1 Summers Lane, Hamilton

The City of Hamilton and SportHamilton are very happy to recognize the many dedicated sport volunteers in the Hamilton Community, including coaches, team builders and event contributors.

More about the event, its criteria, guidelines, nomination process and nomination form for these awards are listed on the SportHamilton Website under Awards & Recognition or by the link below:

http://www.sporthamilton.com/page/show/1146367-awards-criteria

Carlisle Optimist Club's Learn to Skate Program

When: Friday September 25th from 5-7pm & Saturday September 26th from 9-11am

Where: Carlisle Arena, 1496 Centre Road

Boys and girls aged 3-12 are invited to attend the Carlisle Optimist Club's Learn to Skate Program. Please bring your health card, and we look forward to seeing you there!

Animal Adoptions of Flamborough 25th Anniversary Celebrations Fundraiser When: Saturday September 26th, 2015

Time: 6pm - 11pm

Location: Waterdown Legion Hall, 78 Hamilton St. North, Waterdown

Everyone is invited to attend the Animal Adoptions of Flamborough's 25th Anniversary Celebration Fundraiser on September 26th at the Waterdown Legion! The night will include a dinner buffet, cash bar, silent auction and lots of dancing!

Tickets are on sale for \$20 until September 1st. All Tickets purchased will be eligible to win the door prize, a diamond ring valued at \$2900.00!

FOR TICKETS: contact either <u>Anadoptflam@bell.net</u> or call 905-689-4972

So come on out and support an incredible cause!

For more information click here.

Stride for Strays 2015!

When: Saturday October 3rd, 2015

Time: Registration begins at 10:30am and the walk begins at 11am

Where: Joe Sam's Leisure Park, 752 Centre Road

Clappison Animal Hospital is hosting its annual 5km charity dog walk on Saturday October 3rd. All proceeds go to the Animal Adoptions of Flamborough. All dogs must be on a leash, and walkers without dogs are welcome. Participant bags will be given out at registration, and prizes will be awarded for several walking categories including first place, oldest dog, youngest dog, generosity award for top donor, underdog award for the last one to finish, and more.

Following the dog walk, please join Clappison Animal Hospital for their **Annual Open House from 1pm-4pm** at their clinic at 780 Hwy 6 North, Waterdown. The Open House will include raffles, pet portraits, clinic tours, agility, dancing, and advanced demonstrations from McCann's and K9 Case.

A shuttle service will be available from Clappison Animal Hospital, leaving at 10:30am to the park. It will then leave the park at 12:30pm to go back to Clappison Animal Hospital.

More information available <u>here.</u> Come on out in support of a great cause!

Roast Beef Dinner at the Millgrove United Church

When: Saturday October 3rd, 2015

Time: 6pm

Where: Millgrove United Church, 370 Concession 5 West, Millgrove

Come on out and enjoy a delicious roast beef dinner at the Millgrove United Church! Tickets cost \$18 for general admission and \$8 for children under 10 years.

Call Shirley at 905-689-8617 for tickets today!

All Candidates Federal Election Debate - Waterdown High School

When: Wednesday October 7th, 2015

Time: 7pm

Where: Waterdown District High School, 215 Parkside Drive

Everyone is invited to attend the Federal Election All Candidates Debate hosted by the Flamborough Chamber of Commerce in partnership with

COGECO Community Television and the Flamborough Review. The debate will be taped for broadcast before the October 19 election by TV COGECO in Burlington, and has been timed purposely to allow extensive coverage in the last edition of the Flamborough Review before election day.

This is a community debate, and the public is invited to attend and participate with questions for the candidates.

Flamborough Food Bank Thanksgiving Food Drive

When: Thanksgiving weekend October 9th-12th

Time: During Rockton World Fair hours (details here)

Where: Rockton World Fair - 812 Old Hwy 8, Rockton

The Flamborough Food Bank in partnership with the Rockton World Fair will be accepting food donations at the fair to support families in need. Please bring your donations to the fair in support of this great cause!

In addition, the Flamborough Food Bank is seeking volunteers for the weekend at the fair as well as a space to sort the food collected. Please call (905)-690-1036 or email <u>flamborough1@hotmail.com</u> if you can help!

Flamborough AM Rotary Club's 10th Annual Oktoberfest

When: Saturday October 17th, 2015

Time: 6pm

Where: St. Thomas Churct Hall - 715 Centre Road

Have you picked up your tickets yet for the Flamborough AM Rotary Club's 10th Annual Oktoberfest celebration? Join the Flamborough AM Rotary for great food, music and lots of fun. All funds raised go to support Rotary projects in our community and around the world.

Tickets are only \$50 and are available at Canadian Tire (11 Clappison Avenue) or call 905-689-7479. For more information, click <u>here.</u>

Flamborough Horticultural Society Annual October Meeting

When: Wednesday October 21st, 2015

Time: 7:30pm

Where: Strabane United Church Hall - 1565 Brock Rd

The Flamborough Horticultural Society meets once a month on the third Wednesday of every month except in July, August and December. They have speakers every month, bus trips, garden tours throughout the summer, and flower show contests for members. Membership is just \$12.00 a year with an Early Bird special in October and November of \$10.00. All ages over 15 are welcome - come one come all!

Waterdown - East Flamborough Heritage Society Annual Book Fair

When: Saturday November 7th, 2015

Time: 9:30 am - 2:30 pm

Where: St. James United Church Fellowship Hall, 306 Parkside Drive

Everyone is invited to attend the Waterdown-East Flamborough Heritage Society's Annual Book Fair. The event will include two seminars on Genealogy by Ruth Blair entitled 'Beginning Your Genealogy' and 'Researching Your Halton and Wentworth County Ancestors'. She will begin at 10am. Admission is free, parking is free and lunch will be made available. Hope to see you there!

Pursapalooza!

When: Thursday November 12th, 2015

Where: The Bay City Music Hall - 50 Leander Drive, Hamilton

Hamilton's Phoenix Place would like to invite everyone to attend their fabulous fundraising event - Pursapalooza! All proceeds from the event will go directly to supporting their programs for disadvantaged women and children in Hamilton. The evening will consist of amazing food, entertainment, prizes and a celebrity purse auction! Hope to see everyone out in support of a great cause! For tickets and additional details, please contact the Phoenix Place at (905) 527-2238.

Christmas Tree Lighting

When: Saturday November 21st, 2015

Time: 3pm - 7pm

Where: Sobeys Plaza, 255 Dundas Street East

Join your community and the Waterdown BIA for the annual Christmas Tree Lighting celebration outside the Sobeys plaza. More details to come!

Flamborough Santa Claus Parade

When: Saturday November 28th, 2015

Time: 6:30pm

Where: Click here for route information

Join your community for the annual Flamborough Santa Cluas Parade! The parade starts at 6:30pm on Hamilton Street at Rockhaven Lane, and will wind through beautiful downtown Waterdown, ending at the corner of Hamilton Street and Parkside Drive. Bring your family, friends and blankets, and cozy up to enjoy holiday floats, entertainment and delicious treats.

The parade is always in need of volunteers and donors. To contribute, please click here.

Flamborough Women's Resource Centre

The Flamborough Women's Resource Centre (FWRC) has a variety of services and programs for women. To begin, individual Counselling supports women in making life decisions that are good for them. Specialized counselling for women who have, or are experiencing, mental or physical abuse is also available. The Transitional Support Program is available to link women to a variety of Flamborough community resources including assistance with housing supports. Legal advocacy assists women in navigating today's complicated legal systems including police, legal aid, family law, custody issues and immigration law. All of these services are private and confidential and located at the FWRC in Waterdown.

Contact Chelsea Clark-Martin for further details at (289)-895-8580.

Flamborough Food Bank

Location: Carlisle United Church 1432 Centre Road, Carlisle

Hours: Every Wednesday from 1pm-3pm and 7pm-8:30pm

The Flamborough Food Bank (FFB) is a not-for-profit, community based organization that supplements individual and family household food and personal care needs through community donations and resources.

The FFB is open to anyone who is in need of food or personal care supplements. It also offers holiday assistance including Easter,

Thanksgiving and Christmas food hampers.

Clients can only be registered with one food bank in the Hamilton area. Clients are welcome to come in every two weeks.

To register as a client, please fill out a registration form at the Carlisle United Church. The registration process requires: Photo ID, proof of residency, proof of income and major expenses.

For more information, please click here.

Food With Grace, Waterdown Food Bank

Location: Grace Anglican Church 157 Mill Street North, Waterdown

The Waterdown Food Bank is open to those in need every Tuesday from 2-6pm or by appointment. The Waterdown Food Bank has helped many residents over the years through difficult times, and continues to be a valued community service.

To contact the organization, please call (905)-966-7900 or email foodwgrace@graceanglicanwaterdown.org

BizConX Networking

BizConX - Waterdown is a FREE business to business networking group. Every month we host a FREE business networking event that gives you the opportunity to meet other local business professionals, executives, business owners and entrepreneurs.

If you are looking to grow your business, make new connections, and meet potential new clients, then this is the MUST ATTEND event for you!

At BizConX - Waterdown our goal is to connect, promote and support local Hamilton businesses by offering a no obligation, no pressure, FREE monthly networking event.

Join our MeetUp group today and come to our next event to see why this is the place for you!

To sign-up, please click here.

For more local events, please visit:

The Flamborough Review's Events Calendar http://www.flamboroughreview.com/whats-on/events/

The Waterdown Legion Events http://www.waterdownlegion.ca/16769/Whats-Going-On.htm

Sincerely,

Councillor Judi Partridge Ward 15 (905)-546-2713 www.judipartridge.ca Building Flamborough Together

Councillor Judi Partridge | judi.partridge@hamilton.ca

Forward this email



This email was sent to <u>bbricker@cogeco.ca</u> by judi.partridge@hamilton.ca | <u>Update Profile/Email Address</u> | Rapid removal with <u>SafeUnsubscribe™</u> | <u>About our</u> <u>service provider</u>.



Councillor Judi Partridge | 71 Main Street West | Hamilton | L8P 4Y5 | Canada





Highway 5 – Grindstone Creek Bridge Utility Relocation Class Environmental Assessment and Conceptual Design

Appendix D – 9

Public Information Centre #2

Notice of Commencement

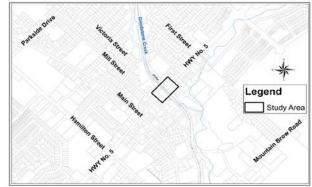
April 2016



Highway 5 Grindstone Creek Bridge Utility Relocation Schedule "B" Class Environmental Study

Project Background

The City of Hamilton has initiated a Schedule 'B' Class Environmental Assessment (EA) study for the Highway 5 Grindstone Creek Utility Relocation and Conceptual design. The purpose of this Class EA is to identify and evaluate the alternative solutions to permit the replacement and potential relocation of existing water, wastewater, hydro and telecommunications utilities as part of the future bridge rehabilitation activities. This study includes public and review agency consultation, evaluation of alternatives, assessment of the impacts of the proposed works, and identification of measures to mitigate any adverse impacts. Upon completion of the study a project File documenting the planning and decision making process followed, will



The Study Process

This Study will follow the planning and design process as defined in the *Municipal Engineers* Association *Municipal Class Environmental Assessment document* (October 2000, as amended in 2007 & 2011).

Public Information Centre (PIC) No. 2

alternative solutions and identify recommended solutions and is scheduled for:

Date: Time: Location: May 3, 2016 6:00 pm to 8:00 pm Knox Presbyterian Church 80 Mill Street North, Waterdown, ON

We would like to hear from you

We are interested in hearing any comments or concerns you may have with respect to this study. Comments received through the course of the study will be considered in selecting the preferred solution. Information will be collected in accordance with the Municipal Freedom of Information and Protection of Privacy Act. With the exception of personal information, all comments will be become part of the public record. If you would like more information or would like to be placed on the Study mailing list, please contact:

Winston Wang, M. A. Sc., P. Eng.

Project Manager City of Hamilton 77 James Street North, Suite 400 Hamilton, ON L8R 2K3 Phone: 905-546-2424 ext. 4092 Fax: 905-546-4491 Email: Winston.Wang@hamilton.ca

Please contact the Project Manager regarding disability accomodation requirements.

This Notice Issued April 21 and April 28, 2016.





Highway 5 – Grindstone Creek Bridge Utility Relocation Class Environmental Assessment and Conceptual Design

Appendix D – 10

Public Information Centre #2

Sign-in Sheet

April 2016



City of Hamilton City Hall, 71 Main Street West, Hamilton, Ontario, Canada L8P 4Y5 www.hamilton.ca Hamilton Water Division, Public Works Department Physical Address: 77James Street North, Suite 400, Hamilton ON L8R 2K3 Phone: 905.546.2424 ext. 4092 Fax: 905.546.4491 Email: winston.wang@hamilton.ca

Utility Relocation Schedule "B" Class Environmental Assessment Public Information Centre No 2

(6:00 PM ~ 8:00 PM; May 3, 2016)

SIGN IN SHEET

Thank you for attending the Public Information Centre. Please print legibly.

| Name | Address | Phone | E-mail | |
|---|------------|-------|--------|--------------|
| | Tomes St N | | | |
| | (7 | (/ | | |
| | George ST. | ł | | |
| | 55202 | | Y | |
| | anes St.N. | 9 | | |
| | ARPS St.N. | | 10 | Chreviow con |
| | EDAR SI. | | 25 | 4 |
| | MILL ST. N | 4 | | |
| ,,,,,,,,,,,,,,,,,,,,,,,,,,,,,,,,,,,,,,, | | | ~ | |
| | | | | |
| | | | | |
| | | | | |
| | | | | |
| 8 | | | | |
| | | | | |
| | | | | |
| | | | | |

Personal information on this form is collected in accordance with the Freedom of Information and Protection of Privacy Act. With the exception of personal information, all comments will become part of the public record. Questions regarding the collection of this information may be forwarded to Co-ordinator, Elections and Freedom of Information, City Clerk's Division, 2nd Floor, Hamilton City Hall, 71 Main Street West, Hamilton, ON L8P 4Y5. Phone (905) 546-2424 x 7966 Fax: (905) 546-2095 E-mail: <u>clerk@hamilton.ca</u>





Highway 5 – Grindstone Creek Bridge Utility Relocation Class Environmental Assessment and Conceptual Design

Appendix D – 11

Public Information Centre #2

Comment Sheets

April 2016



Comment Sheet Utility Relocation Municipal Class EA Public Information Centre No 2 6:00~8:00 PM, May 3, 2016; 80 Mill St N, Waterdown, ON

The City of Hamilton is interested in your comments and suggestions regarding this project. Please take a few minutes to complete this comment sheet. All comments will be considered. For more information about this project, please contact the Project Managers below.

Do you have any general comments? Please let us know your thoughts.

Thank you for participating in this study.

Comments and information regarding this study are being collected to assist the City of Hamilton in meeting the requirements of the Environmental Assessment Act. This material will be maintained on file for use during the study and may be included in project documentation. *Information will be collected in accordance with the Municipal Freedom of Information and Protection of Privacy Act. With the exception of personal information all comments will become part of the public record.*

Please provide your contact information below should you wish to be added to our Project Mailing List.

Name:

(please print)

Address:

Please return this completed **Comment Sheet** to our staff at the Registration Table or place in the *'Comment Box'*. You can also mail/fax/email your comments to the Project Managers by **June 3, 2016**:

Winston Wang, P. Eng., Project Manager City of Hamilton 77 James Street North, Suite 400 Hamilton, Ontario L8R 2K3 Phone: 905 546-2424 ext. 4092 Fax: 905 546-4491 Email: winston.wang@hamilton.ca Dave Maunder, P. Eng., Project Manager Aquafor Beech Ltd. 2600 Skymark Ave, Building 6, Suite 202 Mississauga, Ontario, L4W 5B2 Phone: 905 629-0099 ext. 290 Fax: 905 629-0089 Email: maunder.d@aquaforbeech.com



Comment Sheet Utility Relocation Municipal Class EA Public Information Centre No 1 6:00~8:00 PM, May 3, 2016; 80 Mill St N, Waterdown

The City of Hamilton is interested in hearing the community's comments, questions, concerns and suggestions regarding the Highway 5 Grindstone Creek Utility Bridge Relocation Environmental Assessment Study. Please take a few minutes to complete this brief comment sheet. All comments will be carefully considered in the Environmental Assessment Process.

1. Do you have any comments related to the evaluation process used to select the preferred alternative?

2. Are these any other alternatives (other than those shown) that should be considered?

3. Do you have any comments, concerns, questions or suggestions regarding the preferred alternative?

4. Do you have any comments, concerns, questions or suggestions related to the **potential impacts** and/or **proposed mitigation measures** to address the impacts for this project?

PUBLIC INFORMATION CENTRE QUESTIONNAIRE

Your answers to the following questions will help ensure future meetings take into account any concerns you may have.

How did you hear about this public meeting?

[] Newspaper ad [] Notice in mail [] Other, please specify:

Please indicate your satisfaction with the following:

| | Satisfied (Y/N) | If not Satisfied, please specify your preference here |
|---------------------|--------------------|--|
| Location of Meeting | | |
| Time of Meeting | | |
| Day of the Week | | |

On a scale of 1 to 5, where "1" is "very" and "5" is "not at all", please rate the following by circling the appropriate number:

How informative were the display materials?

1 (very) 2 3 (somewhat) 4 5 (not at all)

How helpful were the staff and consultants in attendance?

1 (very) 2 3 (somewhat) 4 5 (not at all)

Were all your questions answered satisfactorily?

[]Yes []No

Other comments:

Thank you for participating in this study!

Information will be collected in accordance with the Municipal Freedom of Information and Protection of Privacy Act. With the exception of personal information all comments will become part of the public record. Please return this completed **Comment Sheet** to our staff at the Registration Table or place in the "Comment Box". You can also mail/fax/email your comments to the Project Managers by **June 3, 2016**:

Winston Wang, P. Eng., Project Manager

City of Hamilton 77 James Street North, Suite 400 Hamilton, Ontario L8R 2K3 Phone: 905 546-2424 ext. 4092 Fax: 905 546-4491 Email: <u>winston.wang@hamilton.ca</u>

Dave Maunder, P. Eng., Project Manager

Aquafor Beech Ltd. 2600 Skymark Ave, Building 6, Suite 202 Mississauga, Ontario, L4W 5B2 Phone: 905 629-0099 ext. 290 Fax: 905 629-0089 Email: maunder.d@aquaforbeech.com



Comment Sheet Utility Relocation Municipal Class EA Public Information Centre No 2 6:00~8:00 PM, May 3, 2016; 80 Mill St N, Waterdown, ON

The City of Hamilton is interested in your comments and suggestions regarding this project. Please take a few minutes to complete this comment sheet. All comments will be considered. For more information about this project, please contact the Project Managers below.

Do you have any general comments? Please let us know your thoughts.

| supportive of the preferred alternative. However, consideration must be |
|---|
| on the residential streets north of Dundas St. during the construction |
| The residential streets north of Dundas St. during the construction |
| |
| |
| |
| |
| |
| |
| |
| |
| |
| |
| |
| |
| |


Thank you for participating in this study.

Comments and information regarding this study are being collected to assist the City of Hamilton in meeting the requirements of the Environmental Assessment Act. This material will be maintained on file for use during the study and may be included in project documentation. *Information will be collected in accordance with the Municipal Freedom of Information and Protection of Privacy Act. With the exception of personal information all comments will become part of the public record.*

Please provide your contact information below should you wish to be added to our Project Mailing List.

| Name: | | | |
|----------|---------------|---------|--|
| (please | print) | | |
| Address: | CEDAR ST. | | |
| | POBOX | | |
| - | WATERDOWN, ON | LOR 2HD | |

Please return this completed **Comment Sheet** to our staff at the Registration Table or place in the *'Comment Box'*. You can also mail/fax/email your comments to the Project Managers by **June 3, 2016**:



Alternative #2 – Relocation of Existing Utilities

Description:

For this alternative, all existing utilities would be relocated to a separate utility bridge in advance of the bridge rehabilitation. Relocation of the utilities will allow for a expedited rehabilitation of the bridge.



Approximate Cost: \$2.5 million



Opportunities

Constraints

during construction of

• Reduced bridge closure •Short term partial closures time during rehabilitation of Grindstone Creek Bridge

thereby minimizing impact to businesses, residents and traffic

• Ease and cost of long

- utility bridge
 Requires approval fro Conservation Halton, Be
- term operation and maintenance of utilities is improved (or reduced) •Lowest capital cost of the three alternatives
- Requires approval from Conservation Halton, Bell Utilities, Union Gas and Canadian Pacific Railway

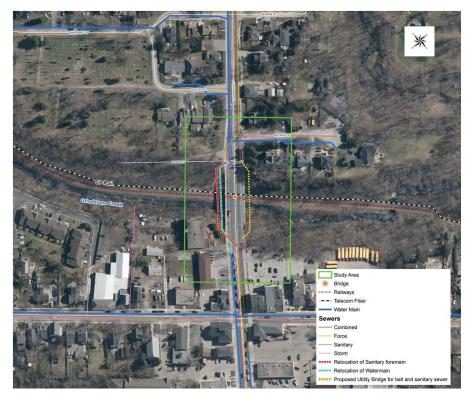




Alternative #3 - Relocation of Some of the Existing Utilities

Description:

For this alternative, the existing sanitary forcemain and watermain would be relocated subsurface (under Grindstone Creek) in advance of the bridge rehabilitation. Relocation of the other utilities (bell and sanitary sewer) would be placed on the utility bridge thus allowing for a somewhat expedited rehabilitation/replacement of the bridge.



Approximate Cost: \$3.8 million



Opportunities

- Somewhat reduced bridge closure time during rehabilitation thereby lessening impact to businesses, residents and traffic
- Ease and cost of long term operation and maintenance of utilities is improved (or reduced)

Higher Capital Cost Short term partial closures of Grindstone Creek Bridge during construction of utility bridge

Constraints

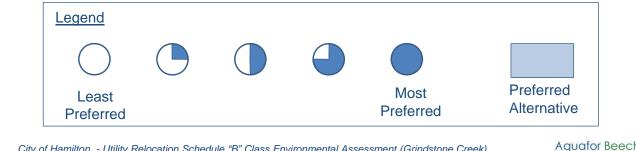
 Requires approval from Conservation Halton and Canadian Pacific Railway
 Temporary or permanent acquisition of property may be required .





Evaluation of Alternative

| Evaluation Criteria | Alternative #1 | Alternative #2 | Alternative #3 |
|--|-------------------|-------------------|-------------------|
| Natural Environment | | | |
| Impact on existing vegetation | | | |
| Impact on erosion & flooding | | | |
| Impact on fish & aquatic habitat | | | |
| Impact on wildlife & terrestrial habitat | | | |
| Impact on groundwater | | | |
| Social/Cultural | | | |
| Impact on traffic & transit | 0 | | |
| • Impact on businesses | 0 | | |
| Impact on residents (e.g. noise, disruption of services) | 0 | | |







Evaluation of Alternative

| Evaluation Criteria | Alternative #1 | Alternative #2 | Alternative #3 |
|---|-------------------|-------------------|-------------------|
| Economic/Financial | | | |
| • Estimated construction cost – including bridge rehabilitation | | | |
| Estimated operation & maintenance cost | \bigcirc | | |
| Potential cost for property acquisition | | | |
| Legal/Jurisdictional | | | |
| Need for property acquisition | | | |
| • Ease of approvals/potential for delays | | | |
| Technical | | | |
| Impact on existing utilities | | | |
| Impact on bridge rehabilitation | \bigcirc | | |
| • Ease of construction – including proposed bridge rehabilitation | \bigcirc | | |
| Construction risks (e.g. deep tunnels) | | | |
| • Ease of maintenance | | | |
| Coordination with other capital projects | | | |

 Legend

 Least

 Preferred

 Most

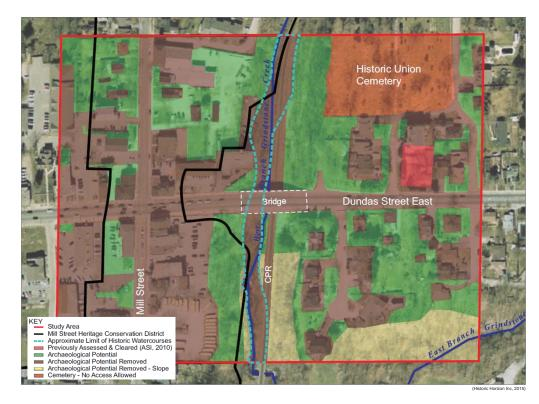
 Preferred

 Preferred

Hamilton

Archaeological Findings

A Stage 1: Archaeological Background Research report for the Grindstone Creek bridge study area was completed in 2015 by Historic Horizon Inc. This stage of the archaeological assessment involves background research and property inspection, in order to determine the potential for the presence of archaeological heritage resources and known cultural heritage resources.



Key Findings

- The study area has intermittent archaeological potential in part of the creek ravine, around remaining 19th century buildings, and under old parking areas (as illustrated by green shading in the figure).
- A search of the Ontario Sites Database shows 42 registered archaeological sites or findspots within a one kilometre radius of the bridge, the majority being of Aboriginal origin.
- 19th century structures include:
 - Probable mills on the islands north and south of the bridge,
 - The Vances' house and barn, and
 - A structure on the east bank of the ravine.

Recommendations and Next Steps

The proposed works will not result in subsurface impacts and therefore the Stage 2 archaeological assessment would not have to be completed before the conclusion of this Class EA study. This study will make a recommendation as to whether a Stage 2 study is required for areas that may have subsurface impacts.





Next Steps and Contact Information

After this Public Information Centre, the study team will consider verbal and written comments in order to refine the project problems and opportunities.

For more information on this project, or to submit your comments or feedback, and to be placed on our mailing list, please contact:

Winston Wang, M.A., Sc., P. Eng. Project Manger, Water & Wastewater Planning Infrastructure Planning & Systems Design City of Hamilton | Public Works Department 77 James Street North, Suite 400 Hamilton, Ontario L8R 2K3 T: 905.546.2424 extension 4092 winston.wang@hamilton.ca

Dave Maunder, MSc., P. Eng. Project Manager Aquafor Beech Ltd #6-202 2600 Skymark Avenue Mississauga, Ontario L4W 5B2 T: 905.629.0099 extension 290 maunder.d@aquaforbeech.com

Thank You for Participating









Highway 5 – Grindstone Creek Bridge Utility Relocation Class Environmental Assessment and Conceptual Design

Appendix D – 13

Public Information Centre #2

Agency Consultation

April 2016



City of Hamilton City Hall, 71 Main Street West Hamilton, Ontario, Canada L8P 4Y5 www.hamilton.ca

April 9, 2016

«Title» «FirstName» «LastName» «JobTitle» «Company» «Address1» «Address2» «City», «State» «PostalCode»

Re: Notice for Public Information Centre (PIC) #2 Schedule 'B' Municipal Class Environmental Assessment Study for the Highway 5 Grindstone Creek Bridge Utility Relocation and Conceptual Design

Dear «Title» «LastName»:

The City of Hamilton has initiated a Schedule 'B' Municipal Class Environmental Assessment study (Class EA) for the Highway 5 Grindstone Creek Bridge Utility Relocation and Conceptual Design. The purpose of this Class EA is to identify and evaluate the alternative solutions to permit the replacement and potential relocation of existing water, wastewater, hydro and telecommunications utilities as part of future bridge rehabilitation activities.

We have enclosed for your information a copy of the Notice for Public Information Centre #2 which will appear in the Flamborough Review on April 21 and April 28, 2016. If your agency/office has any comments or input regarding this project, we invite you to complete and return the attached Response Form by **May 25, 2016**.

For further information or if you wish to provide input regarding this project, please contact the undersigned at 905-546-2424 ext. 4092 or via email at (winston.wang@hamilton.ca).

Yours truly,

Winston Wang, M. A. Sc., P. Eng. Project Manager, Water & Wastewater Planning



RESPONSE FORM City of Hamilton Municipal Class Environmental Assessment Study Highway 5 Grindstone Creek Bridge Utility Relocation And Conceptual Design

| 1. | Contact Name: | |
|--------|---|------|
| 2. | Ministry/Agency/Office: | |
| 3. | Address: | |
| | Postal Code: | |
| | Phone No.: | |
| | Email: | |
| 4. | Please note specific comments and/or conce necessary): | |
| | | |
| | | |
| | | |
| | | |
| | | |
| 5. | Do you wish to be notified for continued invol including project implementation? Yes | |
| Signat | ature | Date |
| Please | e return this form to: | |
| | Winston Wang, M. A. Sc., P. Eng. Project Manager City of Hamilton 77 James Street North, Suite 400 Hamilton, ON L8R 2K3 | |
| | Phone: 905-546-2424 ext. 4092 Fax: 905-546-4491 Email: <u>Winston.Wang@hamilton.ca</u> | |





Highway 5 – Grindstone Creek Bridge Utility Relocation Class Environmental Assessment and Conceptual Design

Appendix D – 14

Public Information Centre #2

Agency Contact List

April 2016

| Land Manage | F ¹ | T'41 | RE SENDING OUT NOT | | 04 | 0.4 | Destal | O start late and the | L'al de Deservated | O secolat New Second Liberty and second |
|-------------|-----------------------|-------|--|--|--|----------------------|-------------------------------------|--|--|--|
| Last Name | First Name | Title | Job Title | Organization | Street Address | City and Province | Postal Code | Contact Information | Link to Documents/ Webpages | Special Notes and Instructions |
| | | | NIC COPY OF MAILOUT*** | In the second second | | | 1 | | _ | |
| Ariyo | John | Mr. | Manager, Community Initiatives | Neighbourhood and Community Initiatives | 28 James Street North, 5th Floor | Hamilton, ON | L8R 2K1 | 905-546-2424 x1564 | | To be emailed a pdf copy of the mailout |
| Barnhart | Steve | Mr. | Manager of Forestry & Horticulture | Environmental Services | 77 James Street North, Suite 400 | Hamilton, ON | L8R 2K3 | 905-546-2424 x3919 | | To be emailed a pdf copy of the mailout |
| Bradford | Anna | Ms. | Director of Tourism and Culture | Planning and Economic Development | 28 James St. N., 2nd Floor | Hamilton, ON | L8R 2K1 | 905-546-2424 x3967 | | To be emailed a pdf copy of the mailout |
| Brovac | George | Mr. | Manager, Accessible Transportation Services | Transit (HSR) | 2200 Upper James | Mount Hope, ON | LOR 1W0 | 905-679-7305 x1666 | | in charge of hiring DARTS services |
| Browett | Brent | Mr. | Director, Public Health Services | City of Hamilton | 110 King Street West | Hamilton, ON | L8P 4S6 | 905-546-2424 x2230 | | To be emailed a pdf copy of the mailout |
| Brown | Jack | Mr. | Division Director, Recreation Community & Emergency Services Department | City of Hamilton | Lister Block, 28 James St. N., 3rd Floor Mailing Address: PO Box 2040 | Hamilton, ON | L8P 4Y5 (for mailing address) | 905-546-2424 x2723 | | To be emailed a pdf copy of the mailout |
| Brown | Suzanne | Ms. | Director | Neighbourhood and Community Initiatives | 28 James Street North, 5th Floor | Hamilton, ON | L8R 2K1 | 905-546-2424 x5598 | | To be emailed a pdf copy of the mailout |
| Caterini | Rose | Ms. | City Clerk | City Managers Office | 71 Main Street West, 1st Floor | Hamilton, ON | L8P 4Y5 | 905-546-2424 x5409 | | To be emailed a pdf copy of the mailout |
| Carter | Maxine | Ms. | Manager, Access & Equity | City of Hamilton | 71 Main Street West, 2nd Floor | Hamilton, ON | L8P 4Y6 | 905-546-2424 x6419 | | To be emailed a pdf copy of the mailout |
| Chauvin | Dan | Mr. | Director of Woodward Upgrades | Public Works | 77 James St. N., Suite 400 | Hamilton, ON | L8H 6P4 | 905-546-2424 x5988 | | To be emailed a pdf copy of the mailout |
| Cunliffe | Dave | Mr. | Deputy Fire Chief | Hamilton Fire Department | 1227 Stone Church Road East | Hamilton, ON | L8W 2C6 | 905-546-2424 x3340 | | To be emailed a pdf copy of the mailout |
| DeCaire | Glen | Mr. | Commander in Charge | Hamilton Police Service | | | | gdecaire@hamiltonpolice.on.ca | | To be emailed a pdf copy of the mailout |
| DeJager | Shawn | Mr. | Senior Project Manager | Hamilton Fire Department | 1227 Stone Church Road East, 3rd Floor | Hamilton, ON | L8W 2C6 | 905-546-2424 x3378 | | To be emailed a pdf copy of the mailout |
| DiDomenico | Jennifer | Mr. | Manager of Policy and Programs | Public Works | 77 James St. N., Suite 400 | Hamilton, ON | L8R 2K3 | 905-546-2424 x5596 | | To be emailed a pdf copy of the mailout |
| Dixon | David | Mr. | Director of Transportation | Public Works | 2200 Upper James Street | Mount Hope, ON | L0R 1W0 | 905-546-2424 x1860 | | To be emailed a pdf copy of the mailout |
| Ehrenberg | Udo | Mr. | Manager of Infrastructure Planning & Systems Design | Hamilton Water | 77 James Street North, Suite 400 | Hamilton, ON | L8R 2K3 | 90-546-2424 x2499 | | To be emailed a pdf copy of the mailout |
| Eisenberger | Fred | Mr. | Mayor | City of Hamilton | 71 Main Street West, 2nd Floor | Hamilton, ON | L8P 4Y5 | 905-546-2424 x4200 | | To be emailed a pdf copy of the mailout |
| Everson | Neil | Mr. | Acting General Manager | Planning & Economic Development | 71 Main St W 7th flr | Hamilton, ON | L8P 4Y5 | 905-546-2424 x2359 | | To be emailed a pdf copy of the mailout |
| Golden | Alissa | Ms. | Cultural Heritage Planner (Urban) | Planning & Economic Development | 71 Main Street West, 5th Floor | Hamilton, ON | L8P 4Y5 | 905-546-2424 x1214 | PLANNING Development Team Boundaries 2014.pdf | Please see link for detailed map Please note for Rural, please contact both Alissa Golden and Chelsea Tyers To be emailed a pdf copy of the mailout |
| Grice | Andrew | Mr. | Director, Water & Wastewater Operations | Public Works | 77 James St. N., Suite 400 | Hamilton, ON | L8R 2K3 | 905-546-2424 x1461 | | To be emailed a pdf copy of the mailout |
| | | | Manager, Early Years System Management | Social Development & Early Childhood Services Division | Lister Block, 28 James St. N., 6th Floor | Hamilton, ON | L8R 2K3 | 905-546-2424 x3590 | | To be emailed a pdf copy of the mailout |
| Hazell | Marty | Mr. | Senior Director, Parking and By-law Services | City of Hamilton | 77 James Street North, Suite 250 | Hamilton, ON | L8R 2K3 | 905-546-2424 x4588 | | To be emailed a pdf copy of the mailout |
| Hendry | Gillian | Ms. | Director, Housing Services | Community & Emergency Services | 350 King Street East, Suite | Hamilton, ON | L8N 3Y3 | 905-546-2424 x4818 | | To be emailed a pdf copy of the mailout |
| Homerski | Philip | Mr. | Information and Business Advisor | Corporate Assets & Strategic Planning | 77 James St N, Suite 400 | Hamilton, ON | L8R 2K3 | 905-546-2424 x5620 Cell: 905-977-1494 | | To be emailed a pdf copy of the mailout |
| Janssen | Bill | Mr. | Director, Strategic & Business Planning | Planning & Economic Development | 71 Mains St W 4th Flr | Hamilton, ON | L8P 4Y5 | 905-546-2424 x1261 | | To be emailed a pdf copy of the mailout |
| Johnson | Paul | Mr. | Director of Corporate Initiatives | City Managers Office | 71 Main Street West, 2nd Floor | Hamilton, ON | L8P 4Y5 | 905-546-2424 x5639 | | To be emailed a pdf copy of the mailout |

| Kiddie | Melissa | Ms. | Natural Heritage Planner (Suburban) | Planning & Economic Development | 71 Main Street W., 5th Floor | Hamilton, ON | L8P 4Y5 | 905-546-2424 x1290 | PLANNING Development Team Boundaries 2014.pdf | Please see link for detailed map Please note for Urban, please contact both Melissa Kiddie and Cathy Plosz |
|-------------------------------------|------------|-----|--|------------------------------------|-------------------------------------|----------------|---------|--|--|---|
| Kirkpatrick | AI | Mr. | Manager, Transportation Management | Public Works | 77 James St. N., Suite 400 | Hamilton, ON | L8R 2K3 | 905-546-2424 x4173 | | To be emailed a pdf copy of the mailout To be emailed a pdf copy of the mailout |
| Lee-Morrison | Christine | Ms. | Manager, Transit Strategy and Infrastructure | Transit (HSR) | 2200 Upper James Street | Mount Hope, ON | LOR 1W0 | 905-546-2424 x6390 | | To be emailed a pdf copy of the mailout |
| Lubrick | Kerry | Ms. | Director, Employment and Income Support | Community Services | 181 Main St W 3rd floor | Hamilton, ON | L8P 4S1 | 905-546-2424 x4855 | | To be emailed a pdf copy of the mailout |
| Lukasik | Laura | Ms | Manager, Partnerships & Ourtreach | Hamilton Public Library | 55 York Boulevard, P.O. Box 2700 | Hamilton, ON | L8N 4E4 | 905-546-3200 x7861 Ilukasik@hpl.ca llukasik@hamilton.ca | | To be emailed a pdf copy of the mailout |
| Maloney | Eileen | Ms. | Co-Ordinator Business Improvement Areas | Planning & Economic Development | 71 Main St W 7th flr | Hamilton, ON | L8P 4Y5 | 905-546-2424 x2632 | | To be emailed a pdf copy of the mailout |
| | | | Administrative Assistant | Legal Services | 45 Main Street East, Suite 408 | Hamilton, ON | L8N 2B7 | | | To be emailed a pdf copy of the mailout |
| Matthews-Malone | Betty | Ms. | Director of Operations | Public Works | 77 James St. N., Suite 400 | Hamilton, ON | L8R 2K3 | 905-546-2424 x4622 | | To be emailed a pdf copy of the mailout |
| McCauley | Shane | Mr. | Manager, Customer Service and Community Outreach | Public Works | 330 Wentworth Street North | Hamilton, ON | L8L 5W2 | 905-546-2424 x1020 | | To be emailed a pdf copy of the mailout |
| McKinnon | Dan | Mr. | Director of Hamilton Water | Public Works | 77 James St. N., Suite 400 | Hamilton, ON | L8R 2K3 | 905.546.2424 x5941 | | To be emailed a pdf copy of the mailout |
| McMullen (replacing Tony Tollis) | Brian | Mr. | City Treasurer | Corporate Services | 71 Main St W 1st Flr | Hamilton, ON | L8P 4Y5 | 905-546-2424 x4549 | | To be emailed a pdf copy of the mailout |
| Murdoch | Craig | Mr. | Director of Environmental Services | Public Works | 77 James St. N., Suite 400 | Hamilton, ON | L8R 2K3 | 905-546-2424 x4490 | | To be emailed a pdf copy of the mailout |
| Norman | Robert | Mr. | Director, Strategic Planning | Public Works | 77 James St. N., Suite 400 | Hamilton, ON | L8R 2K3 | 905-546-2424 x2298 | | To be emailed a pdf copy of the mailout |
| Norton | Glen | Mr. | Manager, Urban Renewal | Planning & Economic Development | 71 Main Street West, 7th Floor | Hamilton, ON | L8P 4Y5 | 905-546-2424 x 5780 | | To be emailed a pdf copy of the mailout |
| Paparella | Guy | Mr. | Director of Growth Planning | Planning & Economic Development | 71 main St W 6th flr | Hamilton, ON | L8P 4Y5 | 905-546-2424 x5807 | | To be emailed a pdf copy of the mailout |
| Plosz | Catherine | Ms. | Natural Heritage Planner (Rural) | Planning & Economic Development | 71 Main St W 5th Flr | Hamilton, ON | L8P 4Y5 | 905-546-2424 x1231 | PLANNING Development Team Boundaries 2014.pdf | Please see link for detailed map Please note for Urban, please contact both Melissa Kiddie and Cathy Plosz To be emailed a pdf copy of the mailout |
| Posedowski | Bert | Mr. | Manager of Sustainable Initiatives | Hamilton Water | 77 James Street North, Suite 400 | Hamilton, ON | L8R 2K3 | 905-546-2424 x 3199 | | To be emailed a pdf copy of the mailout |
| Prpic | Emil | Mr. | Manager, Recycling & Waste Disposal | Public Works | 77 James Street North, Suite 400 | Hamilton, ON | L8R 2K3 | 905-546-2424 x4203 | | To be emailed a pdf copy of the mailout |
| Richardson | Elizabeth | Dr. | Medical Officer of Health | Pubic Health Services | 1 Hughson St. N., 4th Floor | Hamilton, ON | L8R 3L5 | 905-546-2424 x3502 | | To be emailed a pdf copy of the mailout |
| Robichaud | Steve | Mr. | Director of Planning | Planning & Economic Development | 71 Main Street West, 6th Floor | Hamilton, ON | L8P 4Y5 | 905-546-2424 x4281 | | To be emailed a pdf copy of the mailout |
| Seely | Le'Ann | Ms. | Manager, Landscape Architectual Services | Public Works | 77 James Street North, Suite 400 | Hamilton, ON | L8R 2K3 | | | To be emailed a pdf copy of the mailout |
| Sergi | Michelle | Ms. | Manager, Community Planning | Planning & Economic Development | 71 Main St W 6th flr | Hamilton, ON | L8P 4Y5 | 905-546-2424 x1281 | | To be emailed a pdf copy of the mailout |
| Sergi | Tony | Mr. | Senior Director, Growth Management | Planning & Economic Development | 71 Main St W 6th flr | Hamilton, ON | L8P 4Y5 | 905-546-2424 x2274 | | To be emailed a pdf copy of the mailout |
| Smith | Darrell | Mr. | Manager, Development Engineering | Planning & Economic Development | 71 Main Street West, 5th Floor | Hamilton, ON | L8P 4Y5 | 905-546-2424 x1322 | | To be emailed a pdf copy of the mailout |
| Storey | Angela | Ms. | Manager of Business and Support Services | Public Works | 77 James Street North, Suite 400 | Hamilton, ON | L8R 2K3 | 905-546-2424 x6483 | | To be emailed a pdf copy of the mailout |
| Thorne | Jason | Mr | General Manager | Planning & Economic Development | 71 Main Street West, 7th Floor | Hamilton, ON | L8P 4Y5 | 905-546-2424 x4339 | | To be emailed a pdf copy of the mailout |
| Tomasik | Helen Hale | Ms. | Executive Director Human Resources | City Managers Office | 120 King St. W 9th Flr | Hamilton, ON | L8P 4V2 | 905-546-2424 x4155 | | To be emailed a pdf copy of the mailout |

| Tyers | Chelsey | Ms. | Cultural Heritage Planner | City of Hamilton | 71 Main Street West, 5th | Hamilton, ON | L8P 4Y5 | 905-546-2424 x1202 | PLANNING Development | Please see link for detailed map |
|----------------------|---------|-----------|-----------------------------|--------------------------------------|---|----------------|----------|---|--------------------------|--|
| 1 9013 | Cheisey | 1013. | (Suburban) | Oity of Hamilton | Floor | | LOF 413 | 303-340-2424 X1202 | Team Boundaries 2014.pdf | r lease see link for detailed map |
| | | | (, | | | | | | Team Doundaries 2014.pdf | Please note for Rural, please contact both |
| | | | | | | | | | | Alissa Golden and Chelsea Tyers |
| | | | | | | | | | | |
| | | | | | | | | | | To be emailed a pdf copy of the mailout |
| White | Martin | Mr. | Manager, Traffic Operations | Public Works | 1375 Upper Ottawa St. | Hamilton, ON | L8W 3L5 | 905-546-2424 x4345 | | |
| Yong-Lee | Sally | Ms. | Manager, Infrastructure | Planning & Economic | 71 Main Street West, 7th | Hamilton, ON | L8P 4Y5 | 905-546-2424 x1428 | | To be emailed a pdf copy of the mailout To be emailed a pdf copy of the mailout |
| Tong-Lee | Cany | 1013. | Planning | Development | Floor | | LOF 413 | 303-340-2424 X1420 | | To be emailed a put copy of the manout |
| Zegarac | Mike | Mr. | General Manager, Finance | Corporate Services | 71 Main Street West, 1st | Hamilton, ON | L8P 4Y5 | 905-546-2424 x2739 | | To be emailed a pdf copy of the mailout |
| 5 | | | & Corporate Services | | Floor | | | | | , |
| Councillors | | | | - | | | | | | |
| Collins | Chad | Mr. | Councillor, Ward 5 | City of Hamilton | 71 Main Street West, 2nd | Hamilton, ON | L8P 4Y5 | 905-546-2716 | | To be emailed a pdf copy of the mailout |
| <u> </u> | | | | 0.5 (11 15 | Floor | | 1.05.0/5 | | | |
| Conley | Doug | Mr. | Councillor, Ward 9 | City of Hamilton | 71 Main Street West, 2nd Floor | Hamilton, ON | L8P 4Y5 | 905-546-2424 x 2703 | | To be emailed a pdf copy of the mailout |
| Skelly | Donna | Mrs. | Councillor, Ward 7 | City of Hamilton | 71 Main Street West, 2nd | Hamilton, ON | L8P 4Y5 | 905-546-2706 | | To be emailed a pdf copy of the mailout |
| OKelly | Donna | IVIT3. | | City of Hamilton | Floor | | LOF 413 | 905-540-2700 | | To be emailed a pur copy of the manout |
| Farr | Jason | Mr. | Councillor, Ward 2 | City of Hamilton | 71 Main Street West, 2nd | Hamilton, ON | L8P 4Y5 | 905-546-2424 x2711 | | To be emailed a pdf copy of the mailout |
| | | | | | Floor | | 201 110 | | | |
| Ferguson | Lloyd | Mr. | Councillor, Ward 12 | City of Hamilton | 71 Main Street West, 2nd | Hamilton, ON | L8P 4Y5 | 905-546-2424 x2704 | | To be emailed a pdf copy of the mailout |
| - | - | | | - | Floor | | | | | |
| Green | Matthew | Mr. | Councillor, Ward 3 | City of Hamilton | 71 Main Street West, 2nd | Hamilton, ON | L8P 4Y5 | 905-546-2424 x 2702 | | To be emailed a pdf copy of the mailout |
| | | | | | Floor | | | | | |
| Jackson | Tom | Mr. | Councillor, Ward 6 | City of Hamilton | 71 Main Street West, 2nd | Hamilton, ON | L8P 4Y5 | 905-546-2707 | | To be emailed a pdf copy of the mailout |
| | | | | <u> </u> | Floor | | | | | |
| Johnson | Aidan | Mr. | Councillor, Ward 1 | City of Hamilton | 71 Main Street West, 2nd | Hamilton, ON | L8P 4Y5 | 905-546-2424 x2416 | | To be emailed a pdf copy of the mailout |
| Johnson | Brenda | Ms. | Councillor, Ward 11 | City of Hamilton | Floor 71 Main Street West, 2nd | Hamilton, ON | L8P 4Y5 | 905-546-2424 x4513 | | To be emailed a pdf copy of the mailout |
| 301113011 | Dieliua | 1015. | Councilion, ward Th | City of Hamilton | Floor | namilion, on | LOF 413 | 905-540-2424 x4515 | | To be emailed a pur copy of the manout |
| Merulla | Sam | Mr. | Councillor, Ward 4 | City of Hamilton | 71 Main Street West, 2nd | Hamilton, ON | L8P 4Y5 | 905-546-4512 | | To be emailed a pdf copy of the mailout |
| | | | | | Floor | | | | | · · · · · · · · · · · · · · · · · · · |
| Partridge | Judi | Ms. | Councillor, Ward 15 | City of Hamilton | 72 Main Street West, 2nd | Hamilton, ON | L8P 4Y5 | 905-546-2424 x2713 | | To be emailed a pdf copy of the mailout |
| | | | | | Floor | | | | | |
| Pasuta | Robert | Mr. | Councillor, Ward 14 | City of Hamilton | 73 Main Street West, 2nd | Hamilton, ON | L8P 4Y5 | 905-546-2705 | | To be emailed a pdf copy of the mailout |
| | | | | | Floor | | | | | |
| Pearson | Maria | Ms. | Councillor, Ward 10 | City of Hamilton | 74 Main Street West, 2nd | Hamilton, ON | L8P 4Y5 | 905-546-2424 x2701 | | To be emailed a pdf copy of the mailout |
| Vander Beek | Arlene | Ms. | Councillor, Ward 13 | City of Hamilton | Floor 75 Main Street West, 2nd | Hamilton, ON | L8P 4Y5 | 905-546-2424 x 2714 | | To be emailed a pdf copy of the mailout |
| Vander Deek | Anene | 1113. | Councilion, Ward 15 | City of Hamilton | Floor | | LOF 413 | 303-340-2424 X 27 14 | | To be emailed a pur copy of the manout |
| Whitehead | Terry | Mr. | Councillor, Ward 8 | City of Hamilton | 76 Main Street West, 2nd | Hamilton, ON | L8P 4Y5 | 905-546-2424 x2712 | | To be emailed a pdf copy of the mailout |
| | , | | | | Floor | | 201 110 | 000 010 2121 / 2112 | | to so onlanda a par copy of the maneat |
| Other Municipalities | 5 | | | | | | | | | |
| | | Sir/Madam | Town Clerk | Town of Milton | 43 Brown Street | Milton, ON | L9T 5H2 | 905-878-7252 | | |
| Belanger | Dave | Mr. | Manager - Water Supply | City of Guelph | 29 Waterworks Place | Guelph, ON | N1E 6L9 | 519-837-5627 X251 | | |
| - | | | Program | | | | | Fax 519-822-8837 | | |
| | | | | | | | | dbelange@city.guelph.on.ca | | |
| Carman | Jayne | Ms. | County Clerk | Brant County | P.O. Box 160 | Burford, ON | N0E 1A0 | 519-449-2451 | | |
| | | | | | | | | Fax 519-449-2454 | | |
| Fletcher | Kris | Ms. | Regional Clerk, Clerks & | Regional Municipality of | 150 Frederick Street, 1st | Waterloo, ON | N2G 4J3 | 519-575-4561 | | |
| | 1.1. | | Administrator's Office | Waterloo | Floor | | | Fax 519-575-4481 | | |
| Hammer | John | Mr. | Director, Transportation | Regional Municipality of Waterloo | 150 Frederick Street, 1st Floor | Waterloo, ON | N2G 4J3 | 519-575-4401 Fax 905-575-4453 | | |
| Howarth | Tim | Mr. | Water Wastewater | The Corporation of | 1162 Regional Road 8 | Cayuga, ON | N0A 1E0 | 905-318-5962 x177 | | |
| nowalti | | ·vii. | Technologist | Haldimand County | 1 TOZ NEGIONAL NUAU O | Cayuya, On | NUATED | Fax 905-772-3779 | | |
| | | | . comologiot | indiamana obanty | | | | thowarth@haldimandcounty.on.ca | | |
| | | | | | | - | | , in the second s | | |
| Lancaster | Janice | Ms. | City Clerk | Haldimand County | 45 Munsee St. N. | Cayuga, ON | N0A 1E0 | | _ | |
| Langley | Carolyn | Ms. | Regional Clerk | Township of West Lincoln | P.O. Box 400 | Smithville, ON | L0R 2A0 | 800-350-3876 | | |
| | | | | | 318 Canborough St. | | | Fax 905-957-3219 | | |
| Low | Branda | Ma | Clark / Tracaurar | Tourschip of Duglingh | 7404 Wallington Rd. 34 | Qualate ON | NALLOUD | carolynlangley@westlincoln.com | | |
| Law | Brenda | Ms. | Clerk / Treasurer | Township of Puslinch | 7404 Wellington Rd. 34 - Aberfoyle RR #3 | Guelph, ON | N1H 6H9 | 519-763-1226 Fax 519-763-5846 | | |
| L | | | 1 | 1 | ADDITUTION IN #3 | 1 | 1 | 1 ax 313-703-3040 | | 1 |

| Mordue I Morgan / Prno . | Alex Rodger | | | o: | | | | | 1 | |
|---|---------------------|------------|--|---|--|--|-------------------------------|--|-------------------------------------|---|
| Morgan / | Rodger | Mr. | City Clerk | City of Cambridge | 50 Dickson Street - 2nd Floor P.O. Box 669 | Cambridge, ON | N1R 5W8 | 519-740-4680 clerks@city.cambridge.on.ca | | |
| Prno | | Mr. | CAO / Clerk | Township of North Dumfries | | Cambridge, ON | N1R 5S5 | 519-621-0340 Fax 519-623-7641 | | |
| Prno | Angela | Ms. | City Clerk | City of Burlington | | Burlington, ON | L7R 3Z6 | 905-335-7600 ext.7702 | | |
| | Angela | 1013. | City Clerk | City of Dunington | P.O. Box 5013 | Burnington, ON | 211320 | Fax 905-335-7881 | | |
| | | | Regional Clerk | Regional Municipality of | 2201 St. David's Road | Thorold, ON | L2V 4T7 | 905-685-1571 x3226 | | |
| | | | | Niagara | Box 1042 | | LZV 417 | Fax 905-687-4977 | | |
| | John | Mr. | Director, EMS | Region of Waterloo, Public | 99 Regina St. S., 6th Floor | Waterloo, ON | N2J 4V3 | 519-883-2315 | | |
| Ranian | JOHN | IVII. | Director, EWS | Health | 99 Regina St. S., 611 FI001 | waterioo, ON | NZJ 4V3 | Fax 519-880-9150 | | |
| | Kumar | Mr. | Associate Director | Niagara Region | 2201 St. David's Road | Thorold, ON | L2V 4T7 | 905-685-1571 x3226 | | |
| | | | Transportation Planning | 5 | | , . | | Fax 905-687-4977 | | |
| | | | Public Works | | | | | pam.gilroy@regional.niagara.on.ca | | |
| Robichaud | Lynn | Ms. | Environmental Co-ordinator | City of Burlington | 426 Brant St. | Burlington, ON | L7R 3Z6 | 905-335-7600 x7931 | | |
| | | | | | P.O. Box 5013 | Bannigton, ort | 2.110 020 | Fax 905-335-7880 | | |
| | | | | | | | | robichaudl@burlington.ca | | |
| Scheidel I | Keith | Mr. | Public Works | Township of North | 1171 Greenfield Road | Cambridge, ON | N1R 5S5 | 519-621-7885 | | |
| | Renar | | Superintendent | Dumfries | RR #4 | Cambridge, ON | 14110 303 | Fax 519-623-7641 | | |
| Southall | Wendy | Ms. | Chief of Police | Niagara Regional Police | | St. Catharines, ON | L2R 3C6 | | | |
| coundi | | | | Service | | ot. Jatriannes, UN | 2211 300 | | | |
| van Scheyndel | Paul | Mr. | Fire Chief | Township of North | 1171 Greenfield Road | Cambridge, ON | N1R 5S5 | 519-632-7956 | | |
| 5 | | | | Dumfries | RR #4 | 0 | | Fax 519-623-7641 | | |
| Vout I | Katherine | Ms. | Town Clerk | Town of Grimsby | 160 Livingston Avenue | Grimsby, ON | L3M 4G3 | 905-945-9634 x2003 | | |
| | | | | , | P.O. Box 159 | ,,, - | | Fax 905-945-5010 | | |
| | | | | | | | | kvout@town.grimsby.on.ca | | |
| Wallensfels | Monica | Ms. | Clerk | Region of Halton | 1151 Bronte Road | Oakville, ON | L6M 3L1 | 905-825-6000 | | |
| | Donna | Ms. | County Clerk | County of Wellington | 74 Woolwich Street | Guelph, ON | N1H 3Z9 | 800-663-0750 | | |
| | | | | g | | ouoipii, oit | | Fax 519-837-1909 | | |
| | | | | | | | | donnaw@county.wellington.on.ca | | |
| Conservation Authority | | 1 | 4 | . | | | | | • | l |
| | Brian | Mr. | Park Superintendent | Grand River Conservation | P.O. Box 729 | Cambridge, ON | N1R 5W6 | 519-621-2761x237 | | |
| | | | | Authority | 400 Clvde Road | g-, | | bhunt@grandriver.ca | | |
| McInnes | Suzanne | Ms. | Manager, Plan Review and | Niagara Peninsula | 250 Thorold Rd. W 3rd | Welland, ON | L3C 3W2 | (905) 788-3135 ext. 235 | | |
| | | | Regulation | Conservation Authority | Floor | | | smcinnes@conservation- | | |
| | | | | | | | | niagara.on.ca | | |
| Natala abau | Fred | Mr. | Manager of Watershed | Grand River Conservation | P.O. Box 729 | O subsides ON | N1R 5W6 | 519-621-2761 x2229 | | |
| Natolochny | Fred | IVIF. | Resources | Authority | 400 Clyde Road | Cambridge, ON | N1R 5W6 | Fax 519-621-4844 | | |
| | | | Resources | Authonity | 400 Ciyde Road | | | fnatolochny@grandriver.ca | | |
| Deels | 0 | 14- | Director, Watershed | Liewiker Concernation | 020 Mineral Cariana Daad | A | 100 414 | 905-525-2181 x130 | | |
| Peck | Scott | Mr. | | Hamilton Conservation | | Ancaster, ON | L9G 4X1 | | | |
| | | | Planning & Engineering | Authority | Box 81067 | | | Fax: 905-648-4622 | | |
| <u>.</u> | | | | | | | | tspeck@conservationhamilton.ca | | |
| Stone | Michael | Mr. | Manager, Watershed | Hamilton Conservation | 838 Mineral Springs Road, Box 81067 | Ancaster, ON | L9G 4X1 | (905) 525-2181 ext 133 | | |
| | D. J. | | Planning Services | Authority Conservation Halton | | | | mstone@conservationhamilton.ca | | |
| Veele | Barb | Ms. | Manager, Planning & Regulation Services | Conservation Haiton | 2596 Britannia Rd. W. | Burlington, ON | L7P 0G3 | bveale@hrca.on.ca | | |
| Veale | | | Integration dervices | | | | | | <u> </u> | ļ |
| | | Mr. | 1 | Ministry of Agriculture and | 1 Stone Rd. W., 2nd Floor | Guelph, ON | N1G 4Y2 | | | |
| Provinicial Authorities | Robert | IVII. | | | | | | | | |
| Provinicial Authorities | Robert | 1711. | | Food | | Gueiph, ON | | | | |
| Provinicial Authorities Cunningham | Robert Elizabeth | Ms. | | | | Hamilton, ON | L8P 4Y7 | 905-521-7346 | | |
| Provinicial Authorities Cunningham | | | | Food | | | L8P 4Y7 | 905-521-7346 Fax 905-521-7398 | | |
| Provinicial Authorities Cunningham | | | E/A Project Co-ordination | Food Ministry of Citizenship & Immigration | 119 King St. W., 14th Floor | | L8P 4Y7 M4V 1L5 | | | To be emailed a pdf ONLY FOR NOTICE |
| Provinicial Authorities Cunningham I Duval I | | | E/A Project Co-ordination Section | Food Ministry of Citizenship & Immigration | 119 King St. W., 14th Floor | Hamilton, ON | | Fax 905-521-7398 | | To be emailed a pdf ONLY FOR NOTICE OF PROJECT COMPLETION. (no |
| Provinicial Authorities Cunningham I Duval I Environmental | | | | Food Ministry of Citizenship & Immigration | 119 King St. W., 14th Floor | Hamilton, ON | | Fax 905-521-7398 | | |
| Provinicial Authorities Cunningham I Duval I Environmental Assessment & Approvals Branch | | | Section Regional Director - | Food Ministry of Citizenship & Immigration | 119 King St. W., 14th Floor 2 St. Clair Ave. W. 14th Floor | Hamilton, ON Toronto, ON | | Fax 905-521-7398 | | OF PROJECT COMPLETION. (no |
| Provinicial Authorities Cunningham I Duval I Environmental Assessment & Approvals Branch | Elizabeth | Ms. | Section Regional Director - Hamilton/Niagara Regional | Food Ministry of Citizenship & Immigration Ministry of the Environment | 119 King St. W., 14th Floor 2 St. Clair Ave. W. 14th Floor | Hamilton, ON | M4V 1L5 | Fax 905-521-7398 MEA.NOTICES.EAAB@ontario.ca | | OF PROJECT COMPLETION. (no |
| Provinicial Authorities Cunningham I Duval I Environmental Assessment & Approvals Branch | Elizabeth | Ms. | Section Regional Director - | Food Ministry of Citizenship & Immigration Ministry of the Environment Ministry of Community and | 119 King St. W., 14th Floor 2 St. Clair Ave. W. 14th Floor 119 King St. W. 7th Floor | Hamilton, ON Toronto, ON | M4V 1L5 | Fax 905-521-7398 MEA.NOTICES.EAAB@ontario.ca 905-521-7844 | | OF PROJECT COMPLETION. (no |
| Provinicial Authorities Cunningham I Duval I Environmental Assessment & Approvals Branch I Graham-Watson I Head - Highway | Elizabeth | Ms. | Section Regional Director - Hamilton/Niagara Regional | Food Ministry of Citizenship & Immigration Ministry of the Environment Ministry of Community and | 119 King St. W., 14th Floor 2 St. Clair Ave. W. 14th Floor 119 King St. W. 7th Floor 1201 Wilson Ave., Bldg. D., | Hamilton, ON Toronto, ON | M4V 1L5 | Fax 905-521-7398 MEA.NOTICES.EAAB@ontario.ca 905-521-7844 416-235-4540 | | OF PROJECT COMPLETION. (no |
| Provinicial Authorities Cunningham I Duval I Environmental Assessment & Approvals Branch I Graham-Watson I | Elizabeth | Ms. | Section Regional Director - Hamilton/Niagara Regional | Food Ministry of Citizenship & Immigration Ministry of the Environment Ministry of Community and Social Services | 119 King St. W., 14th Floor 2 St. Clair Ave. W. 14th Floor 119 King St. W. 7th Floor | Hamilton, ON Toronto, ON Hamilton, ON | M4V 1L5 L8P 4Y7 | Fax 905-521-7398 MEA.NOTICES.EAAB@ontario.ca 905-521-7844 | | OF PROJECT COMPLETION. (no |
| Provinicial Authorities Cunningham I Duval I Environmental Assessment & Approvals Branch I Graham-Watson I Head - Highway | Elizabeth | Ms. | Section Regional Director - Hamilton/Niagara Regional | Food Ministry of Citizenship & Immigration Ministry of the Environment Ministry of Community and Social Services | 119 King St. W., 14th Floor 2 St. Clair Ave. W. 14th Floor 119 King St. W. 7th Floor 1201 Wilson Ave., Bldg. D., | Hamilton, ON Toronto, ON Hamilton, ON | M4V 1L5 L8P 4Y7 | Fax 905-521-7398 MEA.NOTICES.EAAB@ontario.ca 905-521-7844 416-235-4540 Fax 416-235-3576 karen.law@mto.gov.on.ca | | OF PROJECT COMPLETION. (no |
| Provinicial Authorities Cunningham I Duval I Environmental Assessment & Approvals Branch Graham-Watson I Head - Highway Engineering - Hamilton & | Elizabeth | Ms. Ms. | Section Regional Director - Hamilton/Niagara Regional | Food Ministry of Citizenship & Immigration Ministry of the Environment Ministry of Community and Social Services | 119 King St. W., 14th Floor 2 St. Clair Ave. W. 14th Floor 119 King St. W. 7th Floor 1201 Wilson Ave., Bldg. D., | Hamilton, ON Toronto, ON Hamilton, ON | M4V 1L5 L8P 4Y7 | Fax 905-521-7398 MEA.NOTICES.EAAB@ontario.ca 905-521-7844 416-235-4540 Fax 416-235-3576 karen.law@mto.gov.on.ca | | OF PROJECT COMPLETION. (no |
| Provinicial Authorities Cunningham I Duval I Environmental Assessment & Approvals Branch Graham-Watson I Head - Highway Engineering - Hamilton & | Elizabeth | Ms. Ms. | Section [°] Regional Director - Hamilton/Niagara Regional Office | Food Ministry of Citizenship & Immigration Ministry of the Environment Ministry of Community and Social Services Ministry of Transportation | 119 King St. W., 14th Floor 2 St. Clair Ave. W. 14th Floor 119 King St. W. 7th Floor 1201 Wilson Ave., Bldg. D., 3rd Floor | Hamilton, ON Toronto, ON Hamilton, ON Downsview, ON | M4V 1L5 L8P 4Y7 M4V 1L5 | Fax 905-521-7398 MEA.NOTICES.EAAB@ontario.ca 905-521-7844 416-235-4540 Fax 416-235-3576 | www. Aboriginalaffairs.gov.on.ca | OF PROJECT COMPLETION. (no |

| Lienman | lan | Mr. | District Manager, Guelph | Ministry of Natural | 1 Stone Rd. W. | | 140.00 | 519-826-4931 | | |
|---|---------|-------------------|---|--|--|------------------|---------|---|---|--|
| Hagman | lan | wr. | District Manager, Gueiph District Office | Ministry of Natural Resources | 1 Stone Rd. W. | Guelph, ON | N1G 4Y2 | 519-826-4931 Fax 519-826-4929 | | |
| Slattery | Barbara | Ms. | Environmental Assessment & Planning Co-ordinator | Ministry of the Environment | 119 King St. W., 12th Floor | Hamilton, ON | L8P 4Y7 | 905-521-7864 Fax 905-521-7806 | | |
| Whalen | Rose | Mr. | Land Use and Water | Ministry of Natural | 1 Stone Rd. W. | Guelph, ON | N1G 4Y2 | barbara.ryter@ene.gov.on.ca 519-826-4910 | | Contact her for land use specific questions |
| | | | Specialist | Resources | | | | Fax 519-826-4929 | | only |
| Troje | Corwin | Mr. | Manager, Ministry Partnerships Unit | Ministry of Aboriginal Affairs Consultation Unit | 160 Bloor Street East, 9th Floor | Toronto, ON | M7A 2E6 | | | |
| Van Room | Pauline | Ms. | Highway Engineering Hamilton | Ministry of Transportation | 1201 Wilson Ave; Bldg. D. 4th Floor | Downsview, ON | M4V 1L5 | | | |
| Weeks | J. R. | Staff Sargeant | | Ontario Provincial Police, Burlington Detachment | 1160 North Shore Blvd. E., P.O. Box 5021.Stn. "A" | Burlington, ON | L7R 3Y8 | | | |
| Whitbread | Ken | Mr. | Manager | Niagara Escarpment Commission | 232 A Guelph Street | Georgetown, ON | L7G 4B1 | | | |
| Whittingham | Carlene | Ms. | Planner | Ministry of Municipal Affairs & Housing | 777 Bay St., 13th Floor | Toronto, ON | M5G 2C8 | P: 416-585-6062 | | See attachment "Local Government, Housing and One Window Planning Services (MSO) in the following folder for all Central staff: S:Public Works)Environment & Sustainable Infrastructure\EA_WORKING_GROUP\Stand ard_Mailing_List |
| Zirger | Rosi | | Heritage Planner | Ministry of Tourism, Culture | 401 Bay Street, 17th Floor | Toronto, ON | M7A 0A7 | 416-314-7159 | | |
| | | | | & Sport | | | | Fax 416-314-7175 rosi.zirger@ontario.ca | | |
| Federal Authorities | | | 1 | | | 1 | | nosi.zirger@ontano.ca | <u> </u> | |
| Environment Unit | | | | Aboriginal Affairs and Northern Development Canada | 25 St. Clair Avenue East 8th Fir | Toronto, ON | M4T 1M2 | EACoordination_ON@inac-ainc.gc.ca | | Please note that AANDC officials do not participate in environmental assessments that pertain to projects off-reserve, nor does the department track how other parties carry out their EAs. Only when a project intersects with reserve land, should the Environmental Unit of AANDC be contacted. |
| Consultation and Accommodation Unit | | | | Aboriginal Affairs and Northern Development Canada | 300 Sparks Street, Room 205 | Ottawa, ON | K1A 0H4 | UCA-CAU@aadnc-aandc.gc.ca This email will distribute any notice to appropriate staff within AANDC | http://sidait-atris.aadnc- aandc.gc.ca/atris_online/ | To facilitate a more timely response, specify in your communication that you would like an "Aboriginal Consultation Information Response" from the CIS. NOTE: bolded text should appear in subject heading of request email. |
| COSEWIC - Secretariat | | Sir/Madam | c/o Canadian Wildlife Services | Environment Canada | | Ottawa, ON | K1A 0H3 | 819-953-3215 Fax 819-994-3684 cosewic/cosepac@ec.gc.ca | | |
| Dobos | Rob | Mr. | EA Section | Environment Canada | 867 Lakeshore Blvd. | Burlington, ON | L7R 4A6 | | | |
| Hall | John | Mr. | Remedial Action Plan (RAP) | Canadian Center for Inland Waters | 867 Lakeshore Road P.O. Box 5050 | Burlington, ON | L7R 4A6 | | | |
| Knox | Louise | Ms. | Director, Ontario Region | Canadian Environmental Assessment Agency | 55 St. Clair Ave E. Room 907 | Toronto, ON | M4T 1M2 | 416-952-1575 Fax 416-952-1573 louise.knox@ceaa-acee-gc.ca | | |
| Ministry of Health & Long Term Care | | Sir/Madam | Integrated Policy & Planning Division | | 80 Grosvenor Street - 8th Floor, Hepburn Block | Toronto, ON | M7A 1R3 | | | |
| Ministry of Public Infrastructure | | Sir/Madam | | | 7 Queen's Park Crescent, 6th Floor, Frost Bldg. South | | M7A 1Y7 | 416-325-0424 Fax 416-325-8851 info@pir.gov.on.ca | | |
| Dept. of Fisheries & Oceans | | Sir/Madam | | Dept. of Fisheries & Oceans | 304 - 3027 Harvester Road | Burlington, ON | L7R 4K3 | fisheriesprotection@dfo-mpo.gc.ca 1-855-852-8320 | | EMAIL NOTICES ONLY; DFO has indicated that they would only like to receive notices or major, largescale projects |
| National Heritage Information Centre | | Sir/Madam | | | 300 Water Street | Peterborough, ON | K9J 8M4 | | | |
| Van de Valk | Jackie | Ms. | Rural Planner | Ministry of Agriculture, Food & Rural Affairs | 6484 Wellington Rd. 7, Unit 10 | Elora, ON | N0B 1S0 | | | |

| Ontario Region | | Sir/Madam | | Industry Canada | 151 Yonge St - 4th Floor | Toronto, ON | M5C 2W7 | 416-973-5000 | | |
|-----------------------|---------------|---------------|---|--|--|-----------------|------------|---|------------------------|---|
| ontano region | | Cil/Waddim | | | for ronge of same loor | | 10100 2007 | Fax 416-973-8714 | | |
| Pachoil | Carol | Ms. | Retail Business Manager | Canada Post Commercial Service Centre | 27 Legend Crt | Ancaster, ON | L9K 1J0 | 905-304-2225 | | |
| Shaw | Mike | Mr. | Environmental Assessment Projects Officer | Environment Canada | 867 Lakeshore Blvd. | Burlington, ON | L7R 4A6 | | | |
| Speller | Rachel | Ms. | Environment Officer- Environment Unit, Ontario Region | Lands and Trusts Services Env. Unit INAC | 25 St. Clair Ave. E. 8th floor | Toronto, ON | M4T 1M2 | 416-973-5899 Fax 416-954-4328 | | |
| Waters | Susan | Ms. | Director, General Land and Environment Department | Aboriginal Affairs and Northern Development Land and Environment Department | 10 Wellington St. | Gatineau, QC | K1A 0H4 | Telephone: 819-997-8883 Fax: 819-953-3201 susan.waters@aandc.gc.ca | | |
| Wood | Bruce | Mr. | Hamilton Port Authority | | 605 James St. N. | Hamilton, ON | L8L 1K1 | 905-525-4330 x237 (905)928-8872 (905)525-7258 bmatthews@hamiltonport.ca | | |
| Wright | Mark | Mr. | Navigable Waterways Program | Transport Canada | 100 South Front Street | Sarnia, ON | N7T 2M4 | | | |
| | | | Environmental Coordinator | Transport Canada | 4900 Yonge Street, 4th Floor (PHE) | North York, ON | M2N 6A5 | | | |
| | | | | Canadian Transportation Agency | 15 Eddy Street | Hull, QC | K1A 0N9 | 1-888-222-2592 Fax 819-953-8353 cta.comment@cta-toc.gc.ca | | |
| First Nations | | | | • | • • | · | | • | · | |
| Durand | Tina | Ms. | Secretary Political Sector | Huron-Wendat Nation | 255 Place Chef Michel- | Wendake, QC | G0A 4V0 | 418-843-3767 | http://www.wendake.ca/ | |
| Durand | Tina | IVIS. | Secretary Political Sector | Council | Laveau | wendake, QC | G0A 4V0 | 1-877-712-3767 Fax: 418-842-1108 | nttp://www.wendake.ca/ | |
| General | Paul | Mr. | Lands & Resources | Six Nations Eco-Centre | 1721 Chiefswood Road | Oshweken, ON | N0A 1M0 | 519-445-0330 pgeneral@sixnations.ca | | Email Notices |
| Hill | Ava | Chief | Director of Lands & Resources | Six Nations of the Grand River Territory | P.O. Box 5000, 1695 Chiefswood Road | Oshweken, ON | N0A 1M0 | 519-445-2201 Fax: 519-445-4208 | | |
| Hill | Leroy | Hohahes | Secretary to Haudenosaunee Conferacy Chiefs Council | Haudenosaunee Chiefs Council | 2634 6th Line RR2 | Oshweken, ON | NOA 1MO | 905-765-1749 Cell: (519) 717-7326 Fax: 905-765-9193 Email: jocko@sixnationsns.com | | |
| LaForme | Mark | Mr. | Director, Department of Consultation and Accomodation | Mississaugas of New Credit First Nation | 6 First Line, R.R. #6 | Hagersville, ON | N0A 1H0 | Tel: (905) 768-4260 Fax: (905) 768-9751 Cell: (289) 527-6577 Email: Mark.Laforme@Newcreditfirstnation.com m, doca@newcreditfirstnation.com | | Email Notices |
| Sault | Fawn | | Manager, Department of Consultation and Accomodation | Mississaugas of New Credit First Nation | 6 First Line, R.R. #6 | Hagersville, ON | N0A 1H0 | Fawn.sault@newcreditfirstnation.com | | 2nd point of contact for missisaugas of new credit first nation, contact if cannot reach Mark Laforme |
| First Nation's Non-Ge | overnment Org | anizations (N | | | | | | | | |
| Alleent | Ashlari | Ma | | Metis National Council | 4-340 MacLaren Street | Ottawa, ON | K2P 0M6 | 540,404,0704 | | |
| Albert | Ashley | Ms. | | Association of Iroquois and Allied Indians | 387 Princess Avenue | London, ON | N6B 2A7 | 519-434-2761 Fax 519-679-1653 aalbert@aiai.on.ca | | |
| Barberstock | Susan | | Executive Director | Hamilton Regional Indian Centre | 34 Ottawa Street North | Hamilton, ON | L8H 3Y7 | 905 548-9593 Fax: 905 545-4077 sbarberstock@hric.ca, mailunh@on.aibn.com | | |
| Alibhai | Aly | | Director of Land Resources Consultation (LRC) | | 75 Sherbourne St. Unit 311 | Toronto, ON | M5A 2P9 | 416-977-9881 ext 114 Alya@metisnation.org | | |
| Ecker-Flagg | Cindilee | Ms. | Executive Director | Native Women's Centre | Rosedale Postal Outlet, 1900 King St. East PO Box 69036 | Hamilton, ON | L8K 1W1 | ed@nativewomenscentre.com | | |
| Indigenous Studies Pr | ogram | | | McMaster University | 1280 Main Street West, Hamilton Hall Room 103 | Hamilton, ON | L8S 4K1 | 905 525-9140 ext 27426 Fax: 905-540-8443 indig@mcmaster.ca | | |

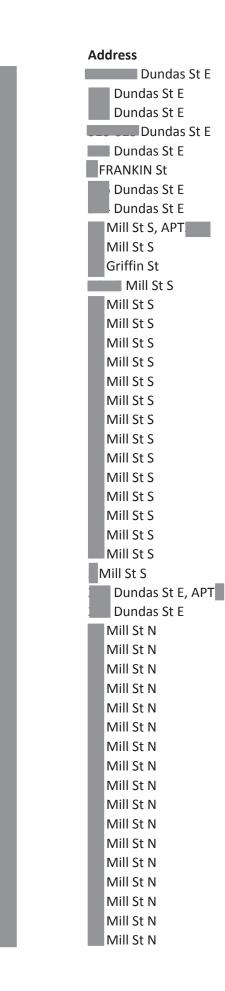
| Lannigan | Kathleen | | Employment and Training Officer | Metis Nation of Ontario Training Initiative | 445 Concession Street | Hamilton, ON | L9A 1C1 | 905 318-2336 Fax: 905 318-2207 kathleenl@metisnation.org | | Send email to kathleenl@metisnation.org who will forward to appropriate person | |
|-------------------------|--|-------------|------------------------------------|---|--------------------------------|--------------|---------|--|--|--|--|
| Lavallee | Monique | | Executive Director | Niwasa Aboriginal Early Learning Programs | 1869 Main Street East | Hamilton, ON | L8H 1G2 | 905 549-4884 ext 222 Fax: 905 549-7337 monique@niwasaheadstart.com | | | |
| Lenze | Christine | | Executive Director | Urban Native Homes Incorporated | 19 Albert Street | Hamilton, ON | L8M 2Y1 | 905 548-6974 ext 27 Fax: 905 548-6808 ed@unhinc.com | | | |
| Brown | Cassandra | Ms. | Program Manager | Hamilton Executive Directors Aboriginal Coalition | 20 Kenilworth Avenue North | Hamilton, ON | L8H 4R3 | 289-389-2076 manager@hedac-aboriginal.com | | Email Notices | |
| Maracle | Sylvia | | | Ontario Federation of Indian Friendship | 219 Front Street East | Toronto, ON | M5A 1E8 | ofifc@ofifc.org | | Email Notices | |
| McAulay | Melanie | | Executive Director | Sacajawea Non-Profit Housing Inc | 19 Albert Street | Hamilton, ON | L8M 2Y1 | 905 544-3406 Fax: 905 544-1320 sacajawea@bellnet.ca, williamsc@nativewomenscentre.com | | | |
| McKnight | Constance | Ms. | Executive Director | De dwa da dehs nye>s Aboriginal Health Centre | 678 Main St. East | Hamilton, ON | L8M 1K2 | 905 544-4320 Fax: 905 544-4247 cmcknight@dahac.com | | | |
| McLester | Ron | | Program Manager | Mohawk College - Aboriginal Student Services | Fennell & West 5th Streets | Hamilton, ON | L8N 3T2 | 905 575-1212 ext 3892 Fax: 905 575-2336 ron.mclester@mohawkcollege.ca | | | |
| Padulo | Kathleen | Ms. | Environment Coordinator | Council of Ontario Chiefs | 111 Peter Street, Suite 804 | Toronto, ON | M5V 2H1 | 416-597-1266 kathleen.padulo@coo.org | | | |
| BIAs and Neighbo | ourhood Groups/Or | ganizations | | · | | • | | | | | |
| | | | Ainslie Woo | | ociation of Resident Homeowne | ers Inc. | | | link: | | |
| | | | | Allison Park Comm | | | | | http://www.hamilton.ca/CityDepartments/PlanningEcDev/Divisions/Plan ning/CommunityPlanning/NeighbourhoodPlans/NeighbourhoodAssocia tions.htm | | |
| | | | | Ancaste Ancaster Comm | | | | | | | |
| | | | | Beasley Neighbour | | | | | uons.nun | | |
| | | | | Beasley Neighbour Berrisfield Comr | | | | | Please review the link abov | e for up to date names, and contact | |
| | | | Bonning | | utham Neighbourhood Associa | tion | | | | guestions, contact Michelle Sergi. | |
| | | | Bonning | Buchanan Park | Ų | | | | - | , 4, | |
| | | | | Central Neighbourk | | | | | - | | |
| | | | | Crown Point Commu | | | | | | | |
| | | | | Concession | Street BIA | | | | | | |
| | | | | Delta West Comm | | | | | | | |
| - | | | | Downtown Ha | | | | | _ | | |
| | | | | Dundas Comm | | | | | _ | | |
| | | | | Durand Neighbourk Eastmount Com | | | | | - | | |
| | | | | Eleanor Comm | , | | | | - | | |
| | | | | Federation of Urban Neig | , | | | | -1 | | |
| | | | | Friends of the E | , | | | | - | | |
| | | | | Flamborough Con | nmunity Council | | | | | | |
| | | | Fruitland R | | for Safe and Healthy Neighbour | rhoods | | | | | |
| | | | | Gilkson Park Comm | , | | | | _ | | |
| | Gourley Park Community Association Hamilton Beach Community Council | | | | | | | | | | |
| | Hamilton Beach Community Council Hamilton East Mountain Community Association | | | | | | | | | | |
| | International Village BIA | | | | | | | | | | |
| | | | | Keith Renewa | • | | | | - | | |
| | | | | Kirkendall Neighbou | rhood Association | | | | | | |
| | | | | Landsdale Area Neight | | | | | | | |
| | | | | Locke Str | | | | | | | |
| l | | | | Main Street Es | | | | | _ | | |
| | | | | McQuesten Commur North Central Con | | | | | - | | |
| · | | | | North Central Con | | | | | | | |

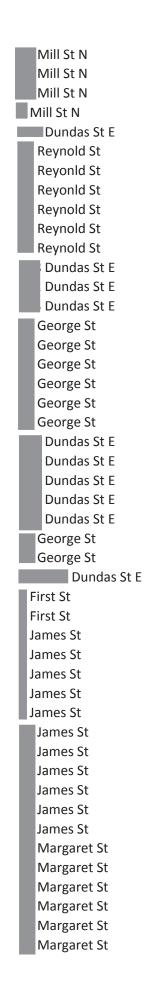
| | | | | North End N | eighbours | | | | |
|-------------------|----------------|----------|--|--|---|--------------------|------------|---|---|
| | | | | Ottawa St | | | | | |
| | | | | Pleasant View Rate F | | | | | |
| | | | | Quigley Road Area | | | | | |
| | | | | Red Hill Valley Neighbo | Ų | | | | |
| | | | | Riverdale Pla | | | | | |
| | | | | Robert Land Comm | Ų | | | | |
| | | | | | | | | | |
| | | | | | | | | | |
| | | | | Scenic Woods Neighb Spring Valley Comn | | | | | |
| | | | | South Centre Con | | | | | |
| | | | | South Sherman Comm | | | | | |
| | | | | South Stipeley Neighb | | | | | |
| | | | | Stinson Commun | | | | | |
| | | | | Stoney Cr | | | | | |
| | | | | Strathcona Com | | | | | |
| | | | | Templemead Con | , | | | | |
| | | | | The East Enders- | , | | | | |
| | | | | The Friends o | | | | | |
| | | | | The SOO | | | | | |
| | | | | Waterdown BIA (PO Box 954) | | | | | |
| | | Waterdov | wn South Residents' Associa | ation (Dimitri Benak, email: dimi | | lers Dr. Waterdown | ON LOR 2H7 | 1 | |
| | | Wateruov | | Heritage Committee (Andy Ma | | | | · | |
| | | | vvaleruuwii/iviiii Slieel | Westdale V | | entage@ymail.com | 9 | | |
| Other Related Cor | mmunity Groups | | | vvestuale v | | | | | |
| Beland | David | 1 | Chairperson | Citizens for Citizens Ward | 182 St. Clair Blvd | Hamilton, ON | L8M 2P1 | 905-549-4407 | |
| Dolaria | Davia | | ondiperson | Three Neigbourhoods | | | LOWIZI | dbeland@istar.ca | |
| Fevez | Andy | | Chair | Glanbrook Conservation | 4251 Trinity Church Rd. | Hamilton, ON | LOR 1C0 | 905-679-6668 | |
| | - | | | Committee | - | | | afevez@glanbrookconservation.on.ca | |
| Flint | Graham | | Chairman | Lawson Park Ltd | PO Box 15 R.R.1 | Freelton, ON | L0R 1K0 | 905-659-5417 info@stopthequarry.ca | |
| Langley | Scott | Mr. | Cartographer | Bruce Trail Conservancy | PO Box 857 | Hamilton, ON | L8N 3N9 | Phone: 905-529-6821 Fax: 905-529-6823 slangley@brucetrail.org | Physcial/courier address: Rasberry House Arboretum Section Royal Botanical Gardens Old Guelph Rd. Dundas, ON L9H 5Y6 |
| Lukasik | Lynda | | | Environment Hamilton | 22 Wilson Street, Unit 4 | Hamilton, ON | L8R 1G7 | 905-549-0900 contactus@environmenthamilton.org | |
| McLaughlin | Chris | 1 | Executive Director | Bay Area Restoration | LSB-B130F, McMaster | Hamilton, ON | L8S 4K1 | 905-527-7111 | |
| - | | | | Council | University | | | cmclaughlin@hamiltonharbour.ca | |
| McLean | Don | | Organizer | Citizens at City Hall (CATCH) | | | | 905-664-8796 info@hamiltoncatch.org | |
| Miller | Alison | | Community Outreach/Volunteer Coordinator | Community Action Program for Children | 150 Violet Dr. | Hamilton, ON | L8E 6B4 | 905-546-4295 capc@capc.hamilton.on.ca | |
| Moroz | Alex | | Chair | Weaver Community Hub | Cathy Weaver Elementary School, 160 Wentworth St. N. | Hamilton, ON | L8L 5V7 | 905-973-4064 amoroz@cogeco.ca | |
| Murchie | Angela | | President | Hamilton Wentworth Council of Home & School Associations | | | | hwcouncil@gmail.com | |
| Plessl | Werner | | Executive Director | Hamilton Waterfront Trust | 47 Discovery Dr. | Hamilton, ON | L8L 8K4 | 905-523-4498 x22 wplessl@hamiltonwaterfront.com | |
| Stephenson | Sandra | | Chair | Hamilton Community Foundation | 120 King St. W., Suite 700 | Hamilton, ON | L8P 4V2 | information@hcf.on.ca | |
| Utilities | | | | | | | | | |
| Ardelli | Terri | Ms. | Land Analyst, Urban Development | TransCanada Pipelines | 450-1st Street S.W. | Calgary, AB | T2P 5H1 | 403-920-7370 Fax 403-920-2329 | |
| | | | | | | | | terr_ardelli@transcanada.com | |

| Blakely | John | Mr. | Senior Right-of-Way Agent | Enbridge Pipelines Inc. | 801 Upper Canada Drive P.O Box 128 | Sarnia, ON | N7W 1A3 | (519)339-0507 Fax 905-547-5237 | | |
|-----------------------------|-----------|-----|--|--|---|-------------------|---------|---|------------------|---|
| Greco | Enzo | Mr. | Construction Project Manager | Union Gas | 918 South Service Road | Stoney Creek, ON | L8E 5M4 | Phone: (289) 649-2061 Cell: (905) 741-8395 Email: egreco@uniongas.com | www.uniongas.com | |
| Harten | Ron | Mr. | General Manager, Hamilton Community Energy | Hamilton Utilities Corporation | 79 Bay Street North | Hamilton, ON | L8R 3P8 | | | |
| Oriotis | Jim | Mr. | | Hydro One | 483 Bay Street, North Tower 15th Floor | Toronto, ON | M5G 2P5 | jim.oriotis@hydroone.com | | |
| Lane | Paul | Mr. | | Sun Canadian Pipeline | 830 Highway 6 North P.O. Box 470 | Waterdown, ON | LOR 2H0 | 905-689-6641 x136 Fax 514-395-5613 plane@sun-canadian-com | | |
| Leppert | Randy | Mr. | Planning Lead Hand Niagara/Hamilton | Cogeco Cable Inc | 7170 McLeod Rd | Niagara Falls, ON | L2G 3H5 | Phone: 289-296-6228 Cell: 905- 351-3771 randy.leppert@cogeco.com | | |
| Linder | Stefan | Mr. | Manager, Public Works Design & Construction | CN | 4 Welding Way off Administration Road | Vaughan, ON | L4K 1B9 | 905-669-3264 email: Stefan.Linder@cn.ca | | |
| Carello | Jack | Mr. | Manager - Public Works | Canadian Pacific Railway | 1290 Central Parkway West, Suite 700 | Mississauga, ON | L5C 4R3 | | | |
| Milano | Bruno | Mr. | Planner/Designer | Source Cable | 1090 Upper Wellington St | Hamilton, ON | L9A 3S6 | Work # 905-318-4663 Cell # 905-971-2762 | | |
| Mitchell | Colleen | Ms. | Land Agent - Eastern Pipeline Operations | Imperial Oil Products & Chemical Division | 100 - 5th Concession Rd. E. | Waterdown, ON | L0R 2H1 | 1-888-242-6660 x242 colleen.m.mitchell@esso.com | | |
| Newman | Ann | Ms. | Crossings Co-ordinator, Eastern Region | Enbridge Pipelines Inc. | 801 Upper Canada Drive P.O Box 128 | Sarnia, ON | N7W 1A3 | (519)339-0503 | | |
| Ontario Power Generation | Sir/Madam | | | | 700 University Avenue | Toronto, ON | M5G 1X6 | 416-592-2555 | | |
| Jakubowski | Mark | Mr. | Acting Manager of Capital Projects | Horizon Utilities Corporation | 55 John St. N., 6th Floor | Hamilton, ON | L8R 3M8 | | | |
| Sutton | Eleanor | Ms. | | Bell Canada | 20 Hunter St. W. | Hamilton, ON | L8N 3H2 | (905) 577-6093 | | |
| Winkley | John | Mr. | Regional Director - Marketing | Southern Ontario Railway | 241 Stuart St. W. | Hamilton, ON | L8N 3P9 | | | |
| Hospitals | • | | | • | - | | | • | | |
| Buxton | Alan | Mr. | Manager of Engineering | Juravinski Hospital & Cancer Centre | 711 Concession St. | Hamilton, ON | L8V 1C3 | buxton@HHSC.ca | | Call his assistant Joanne Snelling at 905-521- 2100 ext. 75379 |
| Donohue | Chuck | Mr. | Director, Facilities Management | McMaster University Medical Centre | 559 Sanatorium Road, Room # 125K | Hamilton, ON | L9C 7W8 | | | |
| Langstaff | Karen | Ms. | Director of Facilities | St. Joseph's Hospital | 50 Charlton Ave. E. | Hamilton, ON | L8N 4A6 | | | |
| MacIssac | Rob | Mr. | CEO of Hamilton Health Science | Hamilton Health Sciences | 40 Wellington Street North | Hamilton, ON | L8R 1M8 | 905-522-3863 | | |
| Ryder | Marvin | Mr. | Chair, Board of Directors | Hamilton Health Sciences | 1280 Main Street West, Hamilton Hall Room 215 | Hamilton, ON | L8S 4M4 | ryderm@mcmaster.ca | | |
| Smith | Kevin | Dr. | CEO of St. Joseph;s Health System | St. Joseph's Health System | Charlton Campus -50 Charlton Avenue East King Campus - 2757 King Street East West 5th Campus - 100 West 5th Street | Hamilton, ON | | | | |
| Schools | 1 | | • | 1 | 1 | | | | • | |
| White | Todd | Mr. | Chair | Hamilton-Wentworth District School Board | 20 Education Court | Hamilton, ON | L9A 0B9 | 289-237-1644 | | |
| Daly | Pat | | Hamilton District Catholic School Baord | 90 Mulberry Street | P.O. Box 2012 | Hamilton, ON | L8N 3R9 | | | |
| Pace | P. | | Hamilton District Catholic School Baord | 90 Mulberry Street | P.O. Box 2012 | Hamilton, ON | L8N 3R9 | | | |
| McKerrall | Dan | Mr. | Accommodation & Planning | Hamilton-Wentworth District School Board | 100 Main St. W. P.O. Box 2558 | Hamilton, ON | L8N 3L1 | | | |
| Mckerlie | Ron | Mr. | President | Mohawk College | 135 Fennell Avenue West P.O. Box 2034 | Hamilton, ON | L8N 3T2 | | | |
| Labrecque | S. | | | French Public School Board | 116 Cornelius Parkway | Toronto, ON | M6L 2K5 | | | |

| Beaudin | А. | | | French Catholic School Board | 110 Drewry Avenue | North York, ON | M2M 1c8 | | |
|----------------|--------------|----------|---|---|--|------------------|---------|---|--|
| Sullivan | Terry | Mr. | McMaster University Security and Parking Services | | 1280 Main St. W CUC-102 | Hamilton, ON | L8S 4K1 | 905.525.9140 x23372 sullivan@mcmaster.ca | |
| Cupido | Anthony | Mr. | Assistant Vice-President, Department of Facility Services | McMaster University | 1280 Main Street West Campus Services Building, Room 109 | Hamilton, ON | L8S 4M3 | | |
| Transportation | | <u> </u> | | • | | • | | · · · · · · · · · · · · · · · · · · · | |
| Best | John | Mr. | Executive Director | Southern Ontario Gateway Council | 140 King Street East, Suite 14 | Hamilton, ON | L8N 1B2 | 905-667-0317 | |
| Burke | Chris | Mr. | Acting Director of Service Planning | Metrolinx | 97 Front Street West, 4th Floor | Toronto, ON | M5J 1E6 | | |
| Ceille | Kave | Mrs. | President | Zipcar | 129 Spadina Avenue | Toronto, ON | M5V 2L3 | 416-977-9008 | |
| Chahal | Jagtar Singh | | Chairman & CEO | Hamilton Cab | 430 Cannon Street East | Hamilton, ON | L8L 2C8 | 905-522-0748 | Please note this is the general contact information |
| Leach | Dave | Mr. | President & Chief Executive Officer | Greyhound | 36 Hunter Street East | Hamilton, ON | 18N 3W8 | 905-521-3088 | Please note this is the general contact information |
| Rizzuto | Anthony F. | Mr. | President | Blue Line Taxi | 160 John Street South | Hamilton, ON | L8N 2C4 | 905-525-2788 | Please note this is the general contact information |
| Salsberg | Lisa | Mr. | Manager, Strategic Strategy and Policy | Metrolinx | 97 Front St W, 4th Floor | Toronto, ON | M5J 1E6 | 416-202-5955 ext 25955 lisa.salsberg@metrolinx.com | |
| Seymour | Mark. | Mr. | Chairman | Ontario Trucking Association | 555 Dixon Road | Toronto, ON | M9W 1H8 | 416-249-7401 | Please note this is the general contact information |
| Sir/Madam | | | | Canada Coach | 791 Webber Avenue | Peterborough, ON | K9J 7B1 | 705-748-6411 | |
| Sir/Madam | | | | Community CarShare | 175 Longwood Road South, Suite 304A | Hamilton, ON | L8P 0A1 | 905-543-4411 | |
| Sir/Madam | | | | Hamilton Cycling Committee | | | | | Email Notice to Daryl Bender (City of Hamilton contact) |
| Sir/Madam | | | | John C. Munro Hamilton International Airport | 9300 Airport Road, Suite 2206 | Mount Hope, ON | LOR 1W0 | 905-679-1999 | |
| Sir/Madam | | | | Smart Commute Hamilton | | | | smartcommute@hamilton.ca | |
| Wasik | Gene | Mr. | Executive Director | Social Bicycle (SoBi) | 126 Catherine Street North | Hamilton, ON | L8R 1J4 | 289-768-2453 | Please note this is the general contact information |
| Other | | | | | | | | | |
| Loomis | Keanin | Mr. | President & CEO | Hamilton Chamber of Commerce | 120 King St. West Suite 507, Plaza Level | Hamilton, ON | L8P 4V2 | (905) 522-1151 | |
| Platts | Megan | Ms. | Manager, Government & External Relations | REALTORS Association of Hamilton-Burlington | 505 York Blvd. | Hamilton, ON | L8R 3K4 | 905-529-8101 ext. 295 fax: 905-529-4349 email: meganp@rahb.ca | |
| Roshko | Allan J. | Mr. | President | Hamilton-Halton Home Builders Association | 1112 Rymal Road East | Hamilton, ON | L8W 3N7 | 905-575-3344 | |
| Runciman | Mark | Mr. | Chief Executive Officer | Royal Botanical Gardens | 680 Plains Rd. West | Burlington, ON | L7T 4H4 | 905.527.1158 | Website www.rbg.ca |

Owner











Highway 5 – Grindstone Creek Bridge Utility Relocation Class Environmental Assessment and Conceptual Design

Appendix D – 15

Public Information Centre #2

Agency Communications

April 2016

| From: | Dave Maunder |
|--------------|---|
| To: | he.s@aquaforbeech.com |
| Subject: | FW: Potential Dates of Public Information Center (PIC) #2 |
| Date: | September-26-16 15:42:09 |
| Attachments: | image001.jpg |

From: Wang, Winston [mailto:Winston.Wang@hamilton.ca]
Sent: Friday, August 26, 2016 11:22 AM
To: 'Dave Maunder'
Subject: FW: Potential Dates of Public Information Center (PIC) #2

FYI.....for EA Report appendix.

Winston Wang, M. A. Sc., P. Eng. Project Manager, Water & Wastewater Planning Infrastructure Planning & Systems Design Section Hamilton Water, Public Works Department, City of Hamilton 77 James Street North, Suite 400, Hamilton, ON L8R 2K3 Tel: 905-546-2424 Ext. 4092 Fax: 905-546-4491 Email: <u>winston.wang@hamilton.ca</u>

This message is solely for the use of the intended recipient(s) named above and may contain privileged and/or confidential information. If you are not the intended recipient(s) or have received this message in error, please be advised that any retransmission, dissemination, distribution, copying, conversion to hard copies, or other use of this information without the express written permission is strictly prohibited and please delete it from your system. Please think of the environment before printing it. Thank you!

From: Morrison, Alison
Sent: March-24-16 8:46 AM
To: Wang, Winston
Cc: Partridge, Judi
Subject: RE: Potential Dates of Public Information Center (PIC) #2

Good morning Winston – Councillor Partridge is available Tuesday April 26, 6-8pm for the PIC2. Thanks,

Mackenzie Boers Constituency Assistant Councillor Judi Partridge Ward 15 Flamborough

The Lobbyist Registry is effective August 1st 2015. Anyone who does not live or own a business in the Ward Councillor's riding who wishes to communicate with that Councillor must first register as a Lobbyist. More information: www.hamilton.ca/lobbyistregistry To: Partridge, JudiCc: Morrison, AlisonSubject: RE: Potential Dates of Public Information Center (PIC) #2

Hi Councillor Partridge,

The City has decided the PIC2 for Grindstone Utility Relocation Class EA will be held on April 26 (Tuesday) at Knox Church from 6:00pm to 8:00pm. Hopefully it is good for you too.

See you there!

Winston

From: Wang, Winston
Sent: March-23-16 7:25 AM
To: Partridge, Judi
Cc: Morrison, Alison
Subject: RE: Potential Dates of Public Information Center (PIC) #2

Thanks Councillor! So, will every day in the week from **April 25 to April 29** be OK for you? I would guess that time will be 6:00pm to 8:00pm as usual??

Regards, Winston

From: Partridge, Judi
Sent: March-22-16 2:01 PM
To: Wang, Winston
Cc: Morrison, Alison
Subject: RE: Potential Dates of Public Information Center (PIC) #2

Hello Winston – Knox Church is the preferred location for the PIC – thanks so much

Councillor Judi Partridge Ward 15 East Flamborough Waterdown, Carlisle, Millgrove West to Sydenham Rd ~ North to Conc. 14 City of Hamilton 905-546-2713 Admin Alison Morrison 905-546-3944 www.hamilton.ca www.judipartridge.ca

The city of Hamilton Lobbyist Registry is now in effect. Anyone who does not live or own a business in the Ward Councillors riding who wishes to communicate with that Councillor must first register as a Lobbyist. More information: <u>www.hamilton.ca/lobbyistregistry</u>

Sent: March-21-16 11:58 AM To: Partridge, Judi Subject: Potential Dates of Public Information Center (PIC) #2

Good Morning Councillor Partridge,

How are you doing?

I am touching base with you regarding the potential dates for the **second** Public Information Centre (PIC) for Grindstone Utility Relocation Class EA from **April 25 to April 29, 2016**. Please kindly let me know which date(s)/time are good for you during this last week of April. Also, please let me know which location(s) you prefer again as the PIC 2 venue as I know all PIC venues must meet **AODA requirements** according to the City's policy.

Thanks,



Winston Wang, M.A.Sc., P. Eng.

Project Manager, Water & Wastewater Planning Infrastructure Planning & Systems Design City of Hamilton | Public Works Department 77 James Street North, Suite 400 Hamilton, ON L8R 2K3 T: 905.546.2424 ext. 4092 winston.wang@hamilton.ca

| From: | Dave Maunder |
|--------------|--|
| To: | he.s@aquaforbeech.com |
| Subject: | FW: Notice of Public Information Centre 2 for Highway 5 Grindstone Bridge Utility Relocation Class EA and Conceptual Design |
| Date: | September-26-16 13:50:48 |
| Attachments: | image001.jpg |
| | Notification of PIC 2.pdf |

From: Wang, Winston [mailto:Winston.Wang@hamilton.ca]
Sent: Tuesday, April 5, 2016 3:34 PM
Cc: 'Dave Maunder'
Subject: Notice of Public Information Centre 2 for Highway 5 Grindstone Bridge Utility Relocation Class EA and Conceptual Design

To Whom It May Concern,

As you have been notified earlier, the City of Hamilton has initiated a Schedule 'B' Municipal Class Environmental Assessment (Class EA) study for the Highway 5 Grindstone Creek Bridge Utility Relocation and Conceptual Design. The purpose of this Class EA is to identify and evaluate the alternative solutions to permit the replacement and potential relocation of existing water, wastewater, hydro and telecommunications utilities as part of future bridge replacement activities.

I have enclosed for your information a copy of the second Notice of Public Information Centre (PIC), which will appear in **Flamborough Review** on **April 21 and April 28, 2016**. If you or your office has any comments or input regarding this project, we invite you to complete and return the attached Response Form by **May 6, 2016**.

Thanks,



Winston Wang, M.A.Sc., P. Eng.

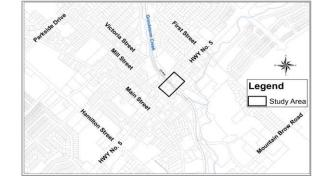
Project Manager, Water & Wastewater Planning Infrastructure Planning & Systems Design City of Hamilton | Public Works Department 77 James Street North, Suite 400 Hamilton, ON L8R 2K3 T: 905.546.2424 ext. 4092 winston.wang@hamilton.ca



Highway 5 Grindstone Creek Bridge Utility Relocation Schedule "B" Class Environmental Study

Project Background

The City of Hamilton has initiated a Schedule 'B' Class Environmental Assessment (EA) study for the Highway 5 Grindstone Creek Utility Relocation and Conceptual design. The purpose of this Class EA is to identify and evaluate the alternative solutions to permit the replacement and potential relocation of existing water, wastewater, hydro and telecommunications utilities to facilitate future bridge replacement activities. This study includes public, First Nations and Aboriginal People, and review agency consultation, evaluation of alternatives, assessment of the impacts of the proposed works, and identification of measures to mitigate any adverse impacts. Upon completion of the study a project File documenting the planning and decision making process followed, will be prepared and made available for public review.



The Study Process

This Study will follow the planning and design process as defined in the *Municipal Engineers Association Municipal Class Environmental Assessment document (October 2000, as amended in 2007 & 2011).*

Public Information Centre (PIC) No. 2

Two (2) PIC sessions will be held in association with this Study. PIC No. 2 will present the evaluation of the alternative solutions and identify recommended solutions and is scheduled for:

| Date: | May 3, 2016 |
|-----------|--------------------------|
| Time: | 6:00 pm to 8:00 pm |
| Location: | Knox Presbyterian Church |
| | 80 Mill Street North, |
| | Waterdown, ON L0R 2H0 |

We would like to hear from you

We are interested in hearing any comments or concerns you may have with respect to this study. Comments received through the course of the study will be considered in selecting the preferred solution. Information will be collected in accordance with the Municipal Freedom of Information and Protection of Privacy Act. With the exception of personal information, all comments will be become part of the public record. If you would like more information or would like to be placed on the Study mailing list, please contact:

Winston Wang, M. A. Sc., P. Eng. Project Manager

Project Manager City of Hamilton 77 James Street North, Suite 400 Hamilton, ON L&R 2K3 Phone: 905-546-2424 ext. 4092 Fax: 905-546-4491 Email: Winston.Wang@hamilton.ca

Please contact the Project Manager regarding disability accomodation requirements.

This Notice Issued April 21 and April 28, 2016.



RESPONSE FORM City of Hamilton Municipal Class Environmental Assessment Study Highway 5 Grindstone Creek Bridge Utility Relocation And Conceptual Design

| 1. | Contact Name: | |
|--------|---|------|
| 2. | Ministry/Agency/Office: | |
| 3. | Address: | |
| | Postal Code | e: |
| | Phone No.: | |
| | Email: | |
| 4. | Please note specific comments and/or con necessary): | |
| | | |
| | | |
| | | |
| | | |
| | | |
| 5. | Do you wish to be notified for continued invinctuding project implementation? Yes _ | |
| Signat | ture | Date |
| Please | e return this form to: | |
| | Winston Wang, M. A. Sc., P. Eng. Project Manager City of Hamilton 77 James Street North, Suite 400 Hamilton, ON L8R 2K3 | |
| | Phone: 905-546-2424 ext. 4092 Fax: 905-546-4491 Email: <u>Winston.Wang@hamilton.ca</u> | |

| From: | Dave Maunder |
|--------------|--|
| To: | he.s@aquaforbeech.com |
| Subject: | FW: Notice of Public Information Centre 2 for Highway 5 Grindstone Bridge Utility Relocation Class EA and Conceptual Design |
| Date: | September-26-16 13:50:33 |
| Attachments: | image001.jpg Notification of PIC 2-signed pdf |

From: Wang, Winston [mailto:Winston.Wang@hamilton.ca]
Sent: Wednesday, April 6, 2016 7:38 AM
To: 'Dave Maunder'
Cc: denich.c@aquaforbeech.com
Subject: FW: Notice of Public Information Centre 2 for Highway 5 Grindstone Bridge Utility Relocation Class EA and Conceptual Design

Hi Dave,

Could you please respond to their comments?

Thanks, Winston

From: Minkin, Dan (MTCS) [mailto:Dan.Minkin@ontario.ca]
Sent: April-05-16 4:22 PM
To: Wang, Winston
Cc: 'Dave Maunder'
Subject: RE: Notice of Public Information Centre 2 for Highway 5 Grindstone Bridge Utility Relocation Class EA and Conceptual Design

Thank you. Please find completed response form attached.

Dan Minkin

Heritage Planner Ministry of Tourism, Culture and Sport Culture Division | Programs and Services Branch | Heritage Program Unit 401 Bay Street, Suite 1700 Toronto, Ontario M7A 0A7 Tel. 416.314.7147 | Fax. 416.314.7175

From: Wang, Winston [mailto:Winston.Wang@hamilton.ca]
Sent: April 5, 2016 3:34 PM
Cc: 'Dave Maunder'
Subject: Notice of Public Information Centre 2 for Highway 5 Grindstone Bridge Utility Relocation Class EA and Conceptual Design

To Whom It May Concern,

As you have been notified earlier, the City of Hamilton has initiated a Schedule 'B' Municipal Class Environmental Assessment (Class EA) study for the Highway 5 Grindstone Creek Bridge Utility Relocation and Conceptual Design. The purpose of this Class EA is to identify and evaluate the alternative solutions to permit the replacement and potential relocation of existing water, wastewater, hydro and telecommunications utilities as part of future bridge replacement activities.

I have enclosed for your information a copy of the second Notice of Public Information Centre (PIC), which will appear in **Flamborough Review** on **April 21 and April 28, 2016**. If you or your office has any comments or input regarding this project, we invite you to complete and return the attached Response Form by **May 6, 2016**.

Thanks,



Winston Wang, M.A.Sc., P. Eng.


Project Manager, Water & Wastewater Planning Infrastructure Planning & Systems Design City of Hamilton | Public Works Department 77 James Street North, Suite 400 Hamilton, ON L8R 2K3 T: 905.546.2424 ext. 4092 winston.wang@hamilton.ca



Highway 5 Grindstone Creek Bridge Utility Relocation Schedule "B" Class Environmental Study

Project Background

The City of Hamilton has initiated a Schedule 'B' Class Environmental Assessment (EA) study for the Highway 5 Grindstone Creek Utility Relocation and Conceptual design. The purpose of this Class EA is to identify and evaluate the alternative solutions to permit the replacement and potential relocation of existing water, wastewater, hydro and telecommunications utilities to facilitate future bridge replacement activities. This study includes public, First Nations and Aboriginal People, and review agency consultation, evaluation of alternatives, assessment of the impacts of the proposed works, and identification of measures to mitigate any adverse impacts. Upon completion of the study a project File documenting the planning and decision making process followed, will be prepared and made available for public review.



The Study Process

This Study will follow the planning and design process as defined in the *Municipal Engineers Association Municipal Class Environmental Assessment document (October 2000, as amended in 2007 & 2011).*

Public Information Centre (PIC) No. 2

Two (2) PIC sessions will be held in association with this Study. PIC No. 2 will present the evaluation of the alternative solutions and identify recommended solutions and is scheduled for:

| Date: | May 3, 2016 |
|-----------|--------------------------|
| Time: | 6:00 pm to 8:00 pm |
| Location: | Knox Presbyterian Church |
| | 80 Mill Street North, |
| | Waterdown, ON L0R 2H0 |

We would like to hear from you

We are interested in hearing any comments or concerns you may have with respect to this study. Comments received through the course of the study will be considered in selecting the preferred solution. Information will be collected in accordance with the Municipal Freedom of Information and Protection of Privacy Act. With the exception of personal information, all comments will be become part of the public record. If you would like more information or would like to be placed on the Study mailing list, please contact:

Winston Wang, M. A. Sc., P. Eng. Project Manager

Project Manager City of Hamilton 77 James Street North, Suite 400 Hamilton, ON L&R 2K3 Phone: 905-546-2424 ext. 4092 Fax: 905-546-4491 Email: Winston.Wang@hamilton.ca

Please contact the Project Manager regarding disability accomodation requirements.

This Notice Issued April 21 and April 28, 2016.



RESPONSE FORM City of Hamilton Municipal Class Environmental Assessment Study Highway 5 Grindstone Creek Bridge Utility Relocation And Conceptual Design

- 1. Contact Name: Dan Minkin
- 2. Ministry/Agency/Office: <u>Ministry of Tourism, Culture and Sport</u>
- 3. Address: 401 Bay Street, Suite 1700

Toronto, ON Postal Code: M7A 0A7

Phone No.: <u>416-314-7147</u>

Email: <u>dan.minkin@ontario.ca</u>

4. Please note specific comments and/or concerns (please attach additional sheets if necessary):

General comments were sent Nov 20, 2016. Currently interested in whether any alternative solutions involve ground disturbance on land with archaeological potential; would require Stage 2 Archaeological <u>Assessment during EA process if so, particularly if preliminary preferred alternative. Also, have the bridge</u> and any other potentially impacted structures been screened for potential cultural heritage value or interest? <u>Would require heritage impact assessment if deemed to have potential.</u>

5. Do you wish to be notified for continued involvement in the project process, up to and including project implementation? Yes <u>No</u>

Signature

Date April 5, 2016

Please return this form to:

Winston Wang, M. A. Sc., P. Eng. Project Manager City of Hamilton 77 James Street North, Suite 400 Hamilton, ON L8R 2K3

 Phone:
 905-546-2424 ext. 4092

 Fax:
 905-546-4491

 Email:
 Winston.Wang@hamilton.ca

| From: | Dave Maunder |
|--------------|--|
| То: | he.s@aquaforbeech.com |
| Subject: | FW: Notice of Public Information Centre 2 for Highway 5 Grindstone Bridge Utility Relocation Class EA and Conceptual Design |
| Date: | September-26-16 13:50:04 |
| Attachments: | image001.jpg |
| Importance: | High |

From: Wang, Winston [mailto:Winston.Wang@hamilton.ca]
Sent: Friday, April 8, 2016 7:57 AM
To: 'Dave Maunder'
Cc: denich.c@aquaforbeech.com
Subject: FW: Notice of Public Information Centre 2 for Highway 5 Grindstone Bridge Utility Relocation Class EA and Conceptual Design
Importance: High

Hi Dave/Chris,

Please see the concerns from NEC below. My understanding is that NEC would like to see both the plan view and cross-section view of all alternatives so that they can make a decision if a Development Permit is required or not. I believe the PIC2 boards are not enough. That's why I have been requested those drawings for quite a while now. Could you provide me with your thoughts on this?

By the way, could you please also send me the PIC1 summary as the City needs to update the Project Website for the public and agencies?

Thanks,

Winston Wang, M. A. Sc., P. Eng. Project Manager, Water & Wastewater Planning Infrastructure Planning & Systems Design Section Hamilton Water, Public Works Department, City of Hamilton 77 James Street North, Suite 400, Hamilton, ON L8R 2K3 Tel: 905-546-2424 Ext. 4092 Fax: 905-546-4491 Email: <u>winston.wang@hamilton.ca</u>

This message is solely for the use of the intended recipient(s) named above and may contain privileged and/or confidential information. If you are not the intended recipient(s) or have received this message in error, please be advised that any retransmission, dissemination, distribution, copying, conversion to hard copies, or other use of this information without the express written permission is strictly prohibited and please delete it from your system. Please think of the environment before printing it. Thank you!

From: Mott, Nancy (MNRF) [mailto:Nancy.Mott@ontario.ca]
Sent: April-07-16 3:35 PM
To: Wang, Winston
Subject: RE: Notice of Public Information Centre 2 for Highway 5 Grindstone Bridge Utility Relocation Class EA and Conceptual Design

Dear Winston:

The subject lands are partly in the Area of Development Control and a Development Permit from the Niagara Escarpment Commission may be required. As so little detailed information has been provided to us, we are unable to determine if the project might be exempt under our Regulation. Is it simply road and utility repair or more than that?

Can you provide a link to your website where we can view the alternative solutions? We need to assess whether the proposed construction is in conflict with the Niagara Escarpment Plan.

Thank you,

Nancy

Nancy Mott, MCIP, RPP Senior Strategic Advisor Niagara Escarpment Commission

Tel: 905-877-8363 Fax: 905-873-7452 Cell: 289-839-0106 Email: <u>nancy.mott@ontario.ca</u> **Please consider the environment before printing this email.**

From: Wang, Winston [mailto:Winston.Wang@hamilton.ca]
Sent: April 5, 2016 3:34 PM
Cc: 'Dave Maunder'
Subject: Notice of Public Information Centre 2 for Highway 5 Grindstone Bridge Utility Relocation Class EA and Conceptual Design

To Whom It May Concern,

As you have been notified earlier, the City of Hamilton has initiated a Schedule 'B' Municipal Class Environmental Assessment (Class EA) study for the Highway 5 Grindstone Creek Bridge Utility Relocation and Conceptual Design. The purpose of this Class EA is to identify and evaluate the alternative solutions to permit the replacement and potential relocation of existing water, wastewater, hydro and telecommunications utilities as part of future bridge replacement activities.

I have enclosed for your information a copy of the second Notice of Public Information Centre (PIC), which will appear in **Flamborough Review** on **April 21 and April 28, 2016**. If you or your office has any comments or input regarding this project, we invite you to complete and return the attached Response Form by **May 6, 2016**.

Thanks,



Eng.

Project Manager, Water & Wastewater Planning Infrastructure Planning & Systems Design City of Hamilton | Public Works Department 77 James Street North, Suite 400 Hamilton, ON L8R 2K3 T: 905.546.2424 ext. 4092 winston.wang@hamilton.ca

| From: | Dave Maunder |
|--------------|--|
| To: | he.s@aquaforbeech.com |
| Subject: | FW: Notice of Public Information Centre 2 for Highway 5 Grindstone Bridge Utility Relocation Class EA and Conceptual Design |
| Date: | September-26-16 13:49:52 |
| Attachments: | image001.jpg |

From: Wang, Winston [mailto:Winston.Wang@hamilton.ca]
Sent: Friday, April 8, 2016 9:03 AM
To: 'Mott, Nancy (MNRF)'
Cc: 'Dave Maunder'
Subject: RE: Notice of Public Information Centre 2 for Highway 5 Grindstone Bridge Utility Relocation Class EA and Conceptual Design

Good Morning Nancy,

Please see the project website for some background information and PIC 1 boards:

https://www.hamilton.ca/city-planning/master-plans-class-eas/highway-5-grindstone-creek-utilityrelocation

This project is to assess the potential utility relocation alternatives away from the current Highway 5 Grindstone Creek Bridge. The utilities on/near the bridge include one 500 mm sewer forcemain, one 250mm gravity sanitary sewer, one 200mm watermain (which is buried under the creek as the City wants to upgrade it to 300mm at the same time), and Union Gas main and Bell ducts. A potential utility bridge may be proposed along existing bridge. Once this relocation has been done, the bridge will be replaced. So, my project is on the relocation part, not the bridge replacement part.

I am still waiting for the drawings from our consultants at Aquafor Beech for all alternatives to show where the potential utility relocation will be looked like and once I have these drawings, I will forward them to you for review and comment.

Regards,

Winston Wang, M. A. Sc., P. Eng.

Project Manager, Water & Wastewater Planning Infrastructure Planning & Systems Design Section Hamilton Water, Public Works Department, City of Hamilton 77 James Street North, Suite 400, Hamilton, ON L8R 2K3 Tel: 905-546-2424 Ext. 4092 Fax: 905-546-4491 Email: <u>winston.wang@hamilton.ca</u>

This message is solely for the use of the intended recipient(s) named above and may contain privileged and/or confidential information. If you are not the intended recipient(s) or have received this message in error, please be advised that any retransmission, dissemination, distribution, copying, conversion to hard copies, or other use of this information without the express written permission is strictly prohibited and please delete it from your system. Please think of the environment before printing it. Thank you!

Sent: April-07-16 3:35 PM
To: Wang, Winston
Subject: RE: Notice of Public Information Centre 2 for Highway 5 Grindstone Bridge Utility Relocation Class EA and Conceptual Design

Dear Winston:

The subject lands are partly in the Area of Development Control and a Development Permit from the Niagara Escarpment Commission may be required. As so little detailed information has been provided to us, we are unable to determine if the project might be exempt under our Regulation. Is it simply road and utility repair or more than that?

Can you provide a link to your website where we can view the alternative solutions? We need to assess whether the proposed construction is in conflict with the Niagara Escarpment Plan.

Thank you,

Nancy

Nancy Mott, MCIP, RPP Senior Strategic Advisor Niagara Escarpment Commission

Tel: 905-877-8363 Fax: 905-873-7452 Cell: 289-839-0106 Email: <u>nancy.mott@ontario.ca</u> **Please consider the environment before printing this email.**

From: Wang, Winston [mailto:Winston.Wang@hamilton.ca]
Sent: April 5, 2016 3:34 PM
Cc: 'Dave Maunder'
Subject: Notice of Public Information Centre 2 for Highway 5 Grindstone Bridge Utility Relocation Class EA and Conceptual Design

To Whom It May Concern,

As you have been notified earlier, the City of Hamilton has initiated a Schedule 'B' Municipal Class Environmental Assessment (Class EA) study for the Highway 5 Grindstone Creek Bridge Utility Relocation and Conceptual Design. The purpose of this Class EA is to identify and evaluate the alternative solutions to permit the replacement and potential relocation of existing water, wastewater, hydro and telecommunications utilities as part of future bridge replacement activities.

I have enclosed for your information a copy of the second Notice of Public Information Centre (PIC), which will appear in **Flamborough Review** on **April 21 and April 28, 2016**. If you or your office has any comments or input regarding this project, we invite you to complete and return the attached Response Form by **May 6, 2016**.

Thanks,



Winston Wang, M.A.Sc., P. Eng.

Project Manager, Water & Wastewater Planning Infrastructure Planning & Systems Design City of Hamilton | Public Works Department 77 James Street North, Suite 400 Hamilton, ON L8R 2K3 T: 905.546.2424 ext. 4092 winston.wang@hamilton.ca

| From: | Dave Maunder |
|--------------|--|
| To: | he.s@aquaforbeech.com |
| Subject: | FW: Notice of Public Information Centre 2 for Highway 5 Grindstone Bridge Utility Relocation Class EA and Conceptual Design |
| Date: | September-26-16 13:49:34 |
| Attachments: | image001.jpg |
| | Bridge 451 Culture Heritage Assessment.pdf |

From: Wang, Winston [mailto:Winston.Wang@hamilton.ca]
Sent: Friday, April 8, 2016 11:09 AM
To: 'Minkin, Dan (MTCS)'
Cc: 'Dave Maunder'
Subject: RE: Notice of Public Information Centre 2 for Highway 5 Grindstone Bridge Utility Relocation Class EA and Conceptual Design

Good Morning Dan,

This is the link to the project website. In this website you can find our PIC1 boards to get a better understanding of the background information. Since the proposed works will not result in some sort of subsurface impacts; therefore, a Stage 2 archaeological assessment would not be completed before the conclusion of this study.

https://www.hamilton.ca/city-planning/master-plans-class-eas/highway-5-grindstone-creek-utilityrelocation

One of the potential alternatives is to build a utility bridge side by side to the south east side. I am not sure if a Stage 2 archaeological assessment is needed to confirm the feasibility of building the utility bridge or the utility bridge is just steel beams welded and put on the land??

Dave: do you have any thoughts or ideas to add in this regard?

As for the potential cultural heritage value, it has been screened and the conclusion is that there is not heritage value with this bridge. Please see the attached file extracted from the City of Hamilton's Bridge Master Plan and hopefully you have already seen this report.

Thanks,

Winston Wang, M. A. Sc., P. Eng. Project Manager, Water & Wastewater Planning Infrastructure Planning & Systems Design Section Hamilton Water, Public Works Department, City of Hamilton 77 James Street North, Suite 400, Hamilton, ON L8R 2K3 Tel: 905-546-2424 Ext. 4092 Fax: 905-546-4491 Email: <u>winston.wang@hamilton.ca</u> From: Minkin, Dan (MTCS) [mailto:Dan.Minkin@ontario.ca]
Sent: April-05-16 4:22 PM
To: Wang, Winston
Cc: 'Dave Maunder'
Subject: RE: Notice of Public Information Centre 2 for Highway 5 Grindstone Bridge Utility Relocation Class EA and Conceptual Design

Thank you. Please find completed response form attached.

Dan Minkin

Heritage Planner Ministry of Tourism, Culture and Sport Culture Division | Programs and Services Branch | Heritage Program Unit 401 Bay Street, Suite 1700 Toronto, Ontario M7A 0A7 Tel. 416.314.7147 | Fax. 416.314.7175

From: Wang, Winston [mailto:Winston.Wang@hamilton.ca]
Sent: April 5, 2016 3:34 PM
Cc: 'Dave Maunder'
Subject: Notice of Public Information Centre 2 for Highway 5 Grindstone Bridge Utility Relocation Class EA and Conceptual Design

To Whom It May Concern,

As you have been notified earlier, the City of Hamilton has initiated a Schedule 'B' Municipal Class Environmental Assessment (Class EA) study for the Highway 5 Grindstone Creek Bridge Utility Relocation and Conceptual Design. The purpose of this Class EA is to identify and evaluate the alternative solutions to permit the replacement and potential relocation of existing water, wastewater, hydro and telecommunications utilities as part of future bridge replacement activities.

I have enclosed for your information a copy of the second Notice of Public Information Centre (PIC), which will appear in **Flamborough Review** on **April 21 and April 28, 2016**. If you or your office has any comments or input regarding this project, we invite you to complete and return the attached Response Form by **May 6, 2016**.

Thanks,



Winston Wang, M.A.Sc., P. Eng. Project Manager, Water & Wastewater Planning Infrastructure Planning & Systems Design City of Hamilton | Public Works Department 77 James Street North, Suite 400 Hamilton, ON L8R 2K3 T: 905.546.2424 ext. 4092 winston.wang@hamilton.ca

L

| | Municipal Heritage Bridges Checklist Part B – Cultural Heritage Assessment | | |
|-----|---|-----|----|
| No. | Description | Yes | No |
| 1 | Does the proposed project involve a bridge construction in or after 1956? | Х | |
| 2 | Does the project involve one of these four bridge types? Rigid frame, precast with concrete deck, culvert or simple support, or steel beam/concrete deck. | x | |
| 3 | Does the bridge or study area contain a parcel of land that is subject of a covenant or agreement between the owner of the property and a conservation body or level of government? | | x |
| 4 | Does the bridge or study area contain a parcel of land that is listed on a register or inventory of heritage properties maintained by the municipality? | | х |
| 5 | Does the bridge or study area contain a parcel of land that is designated under Part IV of the Ontario Heritage Act? | | х |
| 6 | Does the bridge or study area contain a parcel of land that is subject to a notice of intention to designate issued by a municipality? | | х |
| 7 | Does the bridge or study area contain a parcel of land that is located within a designated Heritage Conservation District? | | Х |
| 8 | Does the bridge or study area contain a parcel of land that is subject to a Heritage Conservation District study area by-law? | | х |
| 9 | Does the bridge or study area contain a parcel of land that is included in the MTCS list of provincial heritage properties? | | х |
| 10 | Does the bridge or study area contain a parcel of land that is part of a National Historic Site? | | х |
| 11 | Does the bridge or study area contain a parcel of land that is part of a UNESCO World Heritage Site? | | х |
| 12 | Does the bridge or study area contain a parcel of land that is designated under the Heritage Railway Station Protection Act? | | х |
| 13 | Does the bridge or study area contain a parcel of land that is identified as a Federal Heritage Building by the Federal Heritage Building Review Office? | | х |
| 14 | Does the bridge or study area contain a parcel of land that is the subject of a municipal, provincial or federal commemorative or interpretive plaque that speaks to the Historical significance of the bridge? | | x |
| 15 | Does the bridge or study area contain a parcel of land that is in a Canadian Heritage River watershed? | | х |
| 16 | Will the project impact any structures or sites (not bridges) that are over forty years old, or are important to defining the character of the area or that are considered a landmark in the local community? | | х |
| 17 | Is the bridge or study area adjacent to a known burial site and/or cemetery? | | Х |
| 18 | Is the bridge considered a landmark or have a special association with a community, person or historical event in the local community? | | х |
| 19 | Does the bridge or study area contain or is it part of a cultural heritage landscape? | 1 | Х |

| City of Hamilton/Heritage Bridge Inventory Review | February 2015 |
|---|---------------|
| City of Hamilton | 165000904 |
| Bridge Master Plan Review | |
| Appendix | Page |
| В | 176 of 184 |
| Title | |
| HERITAGE BRIDGE INIVENTORY | |

HERITAGE BRIDGE INVENTORY

Bridge ID: 451

Street Name: HIGHWAY NO. 5 E

Location: 120 metres east of MILL ST S

Built Heritage Inventory Number: 602451

Longitude: -79.890778 Latitude: 43.335168

Former Municipality: Flamborough

Bridge Type: Concrete Number of Spans: 3

Construction Period: Post 1955

Construction Date if known: 1966

Description:

Concrete piers support this multi-span concrete beam structure. There is a simple steel balustrade on the deck. The bridge has a straight horizontal soffit.

CHER Required: No

Completed by: James Sebele

Figure Reference: 2.1

Date of Site Visit: November 27, 2014

Rational for CHER Requirement: Does not satisfy criteria provided in Part B of MCEA Checklist.



| City of Hamilton/Heritage Bridge Inventory Review | February 2015 |
|---|---------------|
| City of Hamilton | 165000904 |
| Bridge Master Plan Review | |
| Appendix | Page |
| В | 175 of 184 |
| Title | |
| | |

HERITAGE BRIDGE INVENTORY



| From: | Mott, Nancy (MNRF) |
|--------------|--|
| То: | Wang, Winston |
| Subject: | RE: Notice of Public Information Centre 2 for Highway 5 Grindstone Bridge Utility Relocation Class EA and Conceptual Design |
| Date: | April-08-16 15:02:09 |
| Attachments: | image001.jpg |
| | waterdown study area dc oct30 15.pdf |
| | waterdown study area oct30 15.pdf |

Message I sent incomplete. Here is the full message:

As you can see from the attached maps, part of the study is within the Urban Area. Under our regulation (O.Reg. 828), "the maintenance, repair or renewal of sewers, pipes, mains, cables including fiber optic cables, wire or other apparatus connected with public utilities, including equipment shelters and lockers and the breaking open of any municipal road or highway or other land for this purpose" and "the construction or installation of sewers, pipes, mains, cables including fiber optic cables, wire or other apparatus connected with public utilities, including equipment shelters and lockers in an area designated as Urban Area in the Niagara Escarpment Plan" are exempt from development control. However, part of the subject lands are in the Escarpment Natural Area where only *essential* transportation and utility facilities are permitted.

Is Highway 5 still under MTO jurisdiction or is it under the City's jurisdiction? If under MTO control, then no Development Permit would be required.

Regardless, we would be interested in more specific information about the location or re-location of the infrastructure to determine any effect in the NEP area.

Thank you,

Nancy

Nancy Mott, MCIP, RPP Senior Strategic Advisor Niagara Escarpment Commission

Tel: 905-877-8363 Fax: 905-873-7452 Cell: 289-839-0106 Email: nancy.mott@ontario.ca **Please consider the environment before printing this email.**

From: Wang, Winston [mailto:Winston.Wang@hamilton.ca]
Sent: April 8, 2016 9:03 AM
To: Mott, Nancy (MNRF)
Cc: 'Dave Maunder'
Subject: RE: Notice of Public Information Centre 2 for Highway 5 Grindstone Bridge Utility Relocation Class EA and Conceptual Design

Good Morning Nancy,

Please see the project website for some background information and PIC 1 boards:

https://www.hamilton.ca/city-planning/master-plans-class-eas/highway-5-grindstone-creek-utility-relocation

This project is to assess the potential utility relocation alternatives away from the current Highway 5 Grindstone Creek Bridge. The utilities on/near the bridge include one 500 mm sewer forcemain, one 250mm gravity sanitary sewer, one 200mm watermain (which is buried under the creek as the City wants to upgrade it to 300mm at the same time), and Union Gas main and Bell ducts. A potential utility bridge may be proposed along existing bridge. Once this relocation has been done, the bridge will be replaced. So, my project is on the relocation part, not the bridge replacement part.

I am still waiting for the drawings from our consultants at Aquafor Beech for all alternatives to show where the potential utility relocation will be looked like and once I have these drawings, I will forward them to you for review and comment.

Regards,

Winston Wang, M. A. Sc., P. Eng. Project Manager, Water & Wastewater Planning Infrastructure Planning & Systems Design Section Hamilton Water, Public Works Department, City of Hamilton 77 James Street North, Suite 400, Hamilton, ON L8R 2K3 Tel: 905-546-2424 Ext. 4092 Fax: 905-546-4491 Email: winston.wang@hamilton.ca

This message is solely for the use of the intended recipient(s) named above and may contain privileged and/or confidential information. If you are not the intended recipient(s) or have received this message in error, please be advised that any retransmission, dissemination, distribution, copying, conversion to hard copies, or other use of this information without the express written permission is strictly prohibited and please delete it from your system. Please think of the environment before printing it. Thank you!

From: Mott, Nancy (MNRF) [mailto:Nancy.Mott@ontario.ca]
Sent: April-07-16 3:35 PM
To: Wang, Winston
Subject: RE: Notice of Public Information Centre 2 for Highway 5 Grindstone Bridge Utility Relocation Class EA and Conceptual Design

Dear Winston:

The subject lands are partly in the Area of Development Control and a Development Permit from the Niagara Escarpment Commission may be required. As so little detailed information has been provided to us, we are unable to determine if the project might be exempt under our Regulation. Is it simply road and utility repair or more than that?

Can you provide a link to your website where we can view the alternative solutions? We need to assess whether the proposed construction is in conflict with the Niagara Escarpment Plan. Thank you,

Nancy

Nancy Mott, MCIP, RPP Senior Strategic Advisor Niagara Escarpment Commission

Tel: 905-877-8363 Fax: 905-873-7452 Cell: 289-839-0106 Email: <u>nancy.mott@ontario.ca</u> **Please consider the environment before printing this email.**

From: Wang, Winston [mailto:Winston.Wang@hamilton.ca]
Sent: April 5, 2016 3:34 PM
Cc: 'Dave Maunder'
Subject: Notice of Public Information Centre 2 for Highway 5 Grindstone Bridge Utility Relocation Class EA and Conceptual Design

To Whom It May Concern,

As you have been notified earlier, the City of Hamilton has initiated a Schedule 'B' Municipal Class Environmental Assessment (Class EA) study for the Highway 5 Grindstone Creek Bridge Utility Relocation and Conceptual Design. The purpose of this Class EA is to identify and evaluate the alternative solutions to permit the replacement and potential relocation of existing water, wastewater, hydro and telecommunications utilities as part of future bridge replacement activities.

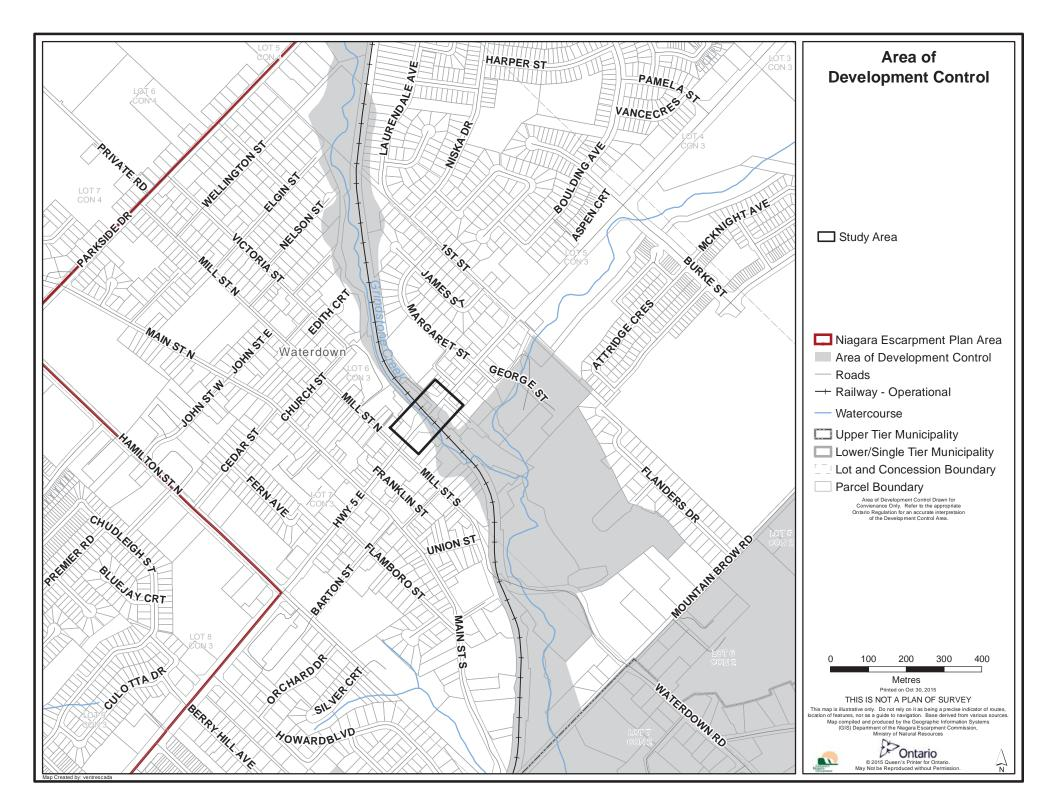
I have enclosed for your information a copy of the second Notice of Public Information Centre (PIC), which will appear in **Flamborough Review** on **April 21 and April 28, 2016**. If you or your office has any comments or input regarding this project, we invite you to complete and return the attached Response Form by **May 6, 2016**.

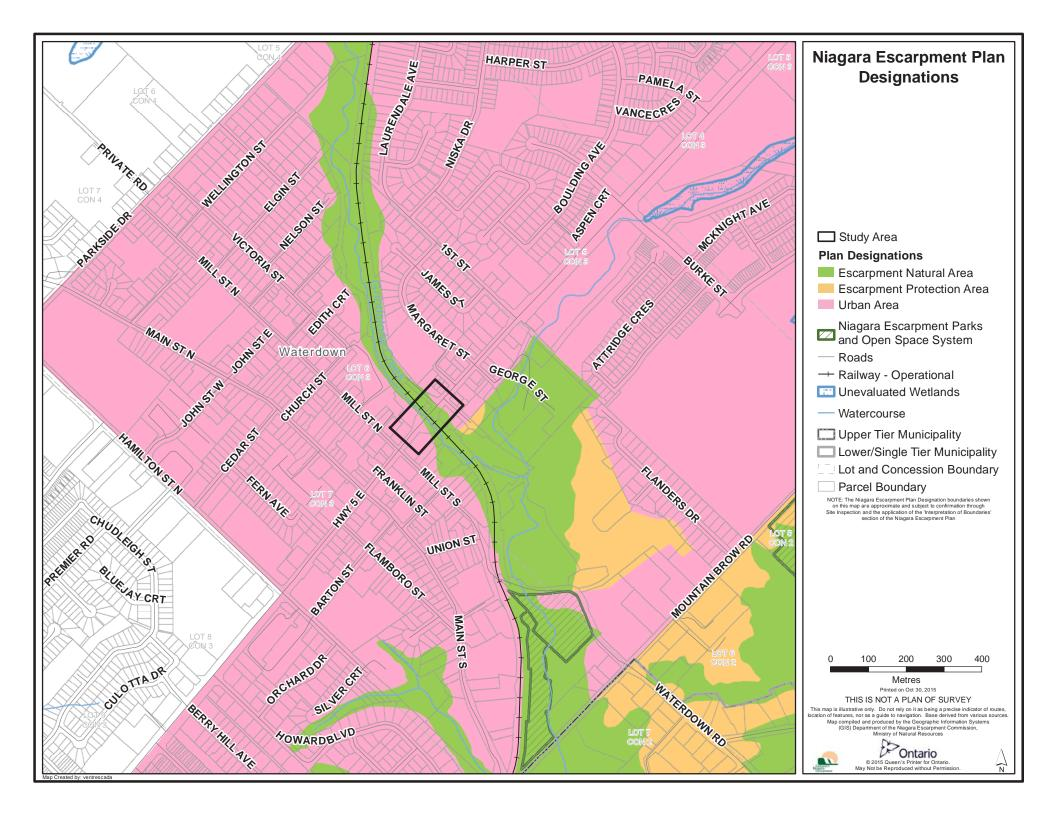
Thanks,



Winston Wang, M.A.Sc., P. Eng.

Project Manager, Water & Wastewater Planning Infrastructure Planning & Systems Design City of Hamilton | Public Works Department 77 James Street North, Suite 400 Hamilton, ON L8R 2K3 T: 905.546.2424 ext. 4092 winston.wang@hamilton.ca





| From: | Wang, Winston |
|--------------|--|
| To: | "Dave Maunder" |
| Subject: | FW: Project Update Regarding Grindstone Creek Bridge Utility Relocation Class EA - Alternatives and Preferred Solution |
| Date: | August-22-16 14:07:11 |
| Attachments: | image001.jpg |

FYI.....please put it in EA Report Appendix.

Winston Wang, M. A. Sc., P. Eng.

Project Manager, Water & Wastewater Planning
Infrastructure Planning & Systems Design Section
Hamilton Water, Public Works Department, City of Hamilton
77 James Street North, Suite 400, Hamilton, ON L8R 2K3
Tel: 905-546-2424 Ext. 4092 Fax: 905-546-4491 Email: <u>winston.wang@hamilton.ca</u>

This message is solely for the use of the intended recipient(s) named above and may contain privileged and/or confidential information. If you are not the intended recipient(s) or have received this message in error, please be advised that any retransmission, dissemination, distribution, copying, conversion to hard copies, or other use of this information without the express written permission is strictly prohibited and please delete it from your system. Please think of the environment before printing it. Thank you!

From: Partridge, Judi
Sent: April-18-16 12:58 PM
To: Wang, Winston
Cc: Judi Partridge; Partridge, Judi
Subject: RE: Project Update Regarding Grindstone Creek Bridge Utility Relocation Class EA - Alternatives and Preferred Solution

Hello Winston, as per our phone conversation, please find an alternate time for this meeting as Councillor Partridge is committed to an event in her ward – thanks very much!

Councillor Judi Partridge Ward 15 East Flamborough Waterdown, Carlisle, Millgrove West to Sydenham Rd ~ North to Conc. 14 City of Hamilton 905-546-2713 Admin Alison Morrison 905-546-3944 www.hamilton.ca www.judipartridge.ca

The city of Hamilton Lobbyist Registry is now in effect. Anyone who does not live or own a business in the Ward Councillors riding who wishes to communicate with that Councillor must first register as a Lobbyist. More information: <u>www.hamilton.ca/lobbyistregistry</u>

From: Wang, Winston
Sent: April-18-16 11:24 AM
To: Partridge, Judi
Subject: Project Update Regarding Grindstone Creek Bridge Utility Relocation Class EA - Alternatives and Preferred Solution

Good Morning Councillor Partridge,

We would like to approach you before the Public Information Centre (PIC) 2 for my project "Highway 5 Grindstone Creek Bridge Utility Relocation Class Environmental Assessment and Conceptual Design". We are planning to meet with you on **April 21, 2016 at 10am to 11:30am**, along with our Director Mark Bainbridge and Manager Udo Ehrenberg for updating you about the potential alternatives of utility relocation, and the preferred solution.

So we are wondering if you are available at this time? Or if other dates or times are better? If you are available, what is the meeting location?

I will follow up with your assistant regarding this meeting, even though it is short-noticed.

Regards,



Winston Wang, M.A.Sc., P. Eng.

Project Manager, Water & Wastewater Planning Infrastructure Planning & Systems Design City of Hamilton | Public Works Department 77 James Street North, Suite 400 Hamilton, ON L8R 2K3 T: 905.546.2424 ext. 4092 winston.wang@hamilton.ca

| From: | Morrison, Alison |
|--------------|---|
| To: | "Barb Rusnak" |
| Cc: | Wang, Winston |
| Subject: | RE: PIC#2 Notification for Grindstone Utility Relocation Class EA |
| Date: | April-22-16 08:38:28 |
| Attachments: | image001.jpg |

Thanks Barb, just wanted to ensure that you know about it!

Alison Morrison

Administrative Assistant Councillor Judi Partridge Ward 15 Flamborough 905-546-3944

The Lobbyist Registry is effective August 1st 2015. Anyone who does not live or own a business in the Ward Councillor's riding who wishes to communicate with that Councillor must first register as a Lobbyist. More information: www.hamilton.ca/lobbyistregistry

From: Barb Rusnak [mailto:info@waterdownbia.ca]
Sent: April-21-16 8:32 PM
To: Morrison, Alison
Subject: RE: PIC#2 Notification for Grindstone Utility Relocation Class EA

Hi Alison

I will be returning from Florida on the evening of May 3, but will follow up with the City re the study Thank you for forwarding the information. Barb

From: Morrison, Alison [mailto:Alison.Morrison@hamilton.ca]
Sent: Thursday, April 21, 2016 12:40 PM
To: 'Barb Rusnak' <<u>info@waterdownbia.ca</u>>
Subject: FW: PIC#2 Notification for Grindstone Utility Relocation Class EA
Importance: High

Hi Barb - FYI

Alison Morrison Administrative Assistant Councillor Judi Partridge Ward 15 Flamborough 905-546-3944 The Lobbyist Registry is effective August 1st 2015. Anyone who does not live or own a business in the Ward Councillor's riding who wishes to communicate with that Councillor must first register as a Lobbyist. More information: www.hamilton.ca/lobbyistregistry

From: Wang, Winston Sent: April-21-16 11:51 AM To: Morrison, Alison Subject: PIC#2 Notification for Grindstone Utility Relocation Class EA Importance: High

Hi Alison,

As per discussion, please forward this PIC2 notification to her to see if she is interested in attending our PIC#2. Please forward it to Waterdown BIA Chair.

Thanks,



Winston Wang, M.A.Sc., P. Eng.

Project Manager, Water & Wastewater Planning Infrastructure Planning & Systems Design City of Hamilton | Public Works Department 77 James Street North, Suite 400 Hamilton, ON L8R 2K3 T: 905.546.2424 ext. 4092 winston.wang@hamilton.ca

| Wang, Winston |
|-----------------------------------|
| "Dave Maunder" |
| denich.c@aquaforbeech.com |
| FW: Grindstone EA Newspaper Ad #2 |
| April-29-16 11:40:53 |
| 20160429103849.pdf |
| |

FYI.....another ad for our PIC2.....

Winston Wang, M. A. Sc., P. Eng.

Project Manager, Water & Wastewater Planning Infrastructure Planning & Systems Design Section Hamilton Water, Public Works Department, City of Hamilton 77 James Street North, Suite 400, Hamilton, ON L8R 2K3 Tel: 905-546-2424 Ext. 4092 Fax: 905-546-4491 Email: <u>winston.wang@hamilton.ca</u>

This message is solely for the use of the intended recipient(s) named above and may contain privileged and/or confidential information. If you are not the intended recipient(s) or have received this message in error, please be advised that any retransmission, dissemination, distribution, copying, conversion to hard copies, or other use of this information without the express written permission is strictly prohibited and please delete it from your system. Please think of the environment before printing it. Thank you!

From: Wang, Winston Sent: April-29-16 10:39 AM To: Wang, Winston Subject:

PINK DAY



Julia Lovett · Review

Grade 8 students at Spencer Valley Elementary School gave a presentation on anti-bullying to their schoolmates during Pink Shirt Day on Wed., April 13. During the assembly, the class shared a video and read stories from bully victims about their experiences. The students said that hearing the stories changed their views and they will be more proactive in helping others.

CITY IN MOTION

Hamilton's Transportation Master Plan Notice of Public Information Centre #4 (PIC)

The City of Hamilton Is undertaking a review and update of the citywide Transportation Master Plan (TMP) in accordance with the Municipal Class Environmental Assessment (as amended 2011) process.

When?

On **Tuesday, April 26th 2016** two (2) identical sessions will be held communicating the project materials.

Where?

City Hall Council Chambers (mezzanine level) 70 Main Street West

What will we be talking about?

- Highlights and findings of ongoing work
- Sharing what has been heard from the public
- Continued public engagement
- Getting your feedback on the study
 direction

Hamilton

Stay up-to-date

www.hamilton.ca/TMP

Session 1

Part 1: 2:00pm-3:30pm Display Boards Review

Part 2: 3:30-4:00pm Presentation

Session 2

Part 1: 6:00pm-7:30pm Display Boards Review

Part 2: 7:30-8:00pm Presentation

Contact:

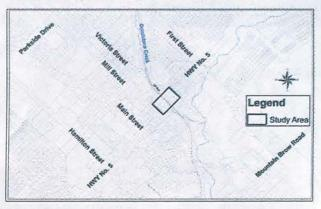
Steve Molloy Project Manager City of Hamilton T: (905) 546-2424 x2975 E: tplanning@hamilton.ca



Utility Relocation Schedule "B" Class Environmental Assessment

Project Background

The City of Hamilton has initiated a Schedule 'B' Class Environmental Assessment (EA) study for the Highway 5 Grindstone Creek Utility Relocation and Conceptual design. The purpose of this Class EA is to identify and evaluate the alternative solutions to permit the replacement and potential relocation of existing water, wastewater, hydro and telecommunications utilities to facilitate future bridge replacement activities. This study includes public, First Nations and Aboriginal People, and review agency consultation, evaluation of alternatives, assessment of the impacts of the proposed works, and identification of measures to mitigate any adverse impacts. Upon completion of the study a project File documenting the planning and decision making process followed, will be prepared and made available for public review.



The Study Process

This Study will follow the planning and design process as defined in the Municipal Engineers Association Municipal Class Environmental Assessment document (October 2000, as amended in 2007 & 2011).

Public Information Centre (PIC) No. 2

Two (2) PIC sessions will be held in association with this Study. PIC No. 2 will present the evaluation of the alternative solutions and identify recommended solutions and is scheduled for:

| Date: | May 3, 2016 |
|-----------|--------------------------|
| Time: | 6:00 pm to 8:00 pm |
| nme: | Knox Presbyterian Church |
| Location: | 80 Mill Street North, |
| | Waterdown, ON LOR 2H0 |
| | |

We would like to hear from you

We are interested in hearing any comments or concerns you may have with respect to this study. Comments received through the course of the study will be considered in selecting the preferred solution. Information will be collected in accordance with the Municipal Freedom of Information and Protection of Privacy Act. With the exception of personal information, all comments will be become part of the public record. If you would like more information or would like to be placed on the Study mailing list, please contact:

Winston Wang, M. A. Sc., P. Eng.

Project Manager City of Hamilton 77 James Street North, Suite 400 Hamilton, ON L8R 2K3 Phone: 905-546-2424 ext. 4092 Fax: 905-546-4491 Email: Winston.Wang@hamilton.ca

Please contact the Project Manager regarding disability accommodation requirements.

This Notice Issued April 21, and April 28, 2016

Utility Relocation Schedule "B" Class Environmental Assessment

Project Background

www.flamboroughreview.com | FLAMBOROUGH REVIEW | Thursday, April 28, 2016 | 16

The City of Hamilton has initiated a Schedule 'B' Class Environmental Assessment (EA) study for the Highway 5 Grindstone Creek Utility Relocation and Conceptual design. The purpose of this Class EA is to identify and evaluate the alternative solutions to permit the replacement and potential relocation of existing water, wastewater, hydro and telecommunications utilities to facilitate future bridge replacement activities. This study includes public, First Nations and Aboriginal People, and review agency consultation, evaluation of alternatives, assessment of the impacts of the proposed works, and identification of measures to mitigate any adverse impacts. Upon completion of the study a project File documenting the planning and decision making process followed, will be prepared and made available for public review.



The Study Process

This Study will follow the planning and design process as defined in the Municipal Engineers Association Municipal Class Environmental Assessment document (October 2000, as amended in 2007 & 2011).

Public Information Centre (PIC) No. 2

Two (2) PIC sessions will be held in association with this Study. PIC No. 2 will present the evaluation of the alternative solutions and identify recommended solutions and is scheduled for:

| Date: Time: | May 3, 2016 6:00 pm to 8:00 pm |
|----------------|---|
| Location: | Knox Presbyterian Church 80 Mill Street North, |
| | Waterdown, ON LOR 2H0 |

We would like to hear from you

We are interested in hearing any comments or concerns you may have with respect to this study. Comments received through the course of the study will be considered in selecting the preferred solution. Information will be collected in accordance with the Municipal Freedom of Information and Protection of Privacy Act. With the exception of personal information, all comments will be become part of the public record. If you would like more information or would like to be placed on the Study mailing list, please contact:

Winston Wang, M. A. Sc., P. Eng.

Project Manager City of Hamilton 77 James Street North, Suite 400 Hamilton, ON L8R 2K3 Phone: 905-546-2424 ext. 4092 Fax: 905-546-4491 Email: Winston.Wang@hamilton.ca

Please contact the Project Manager regarding disability accommodation requirements.

This Notice Issued April 21, and April 28, 2016

Fraudsters continue to target seniors

by Laura Lennie METROLAND WEST MEDIA GROUP

While crimes against seniors are down overall, fraud-related incidents continue to rise, according to the latest Hamilton police statistics.

services board April 21 shows there were 555 crimes against seniors - defined as 60 and older in 2015. That's down from 588 incidents in 2014. wire transfer services.

But there were 82 fraud-related crimes last sulted in 15 of the 29 charges laid last year by the problem. crimes against seniors unit.

like the grandparent scam remain a concern in

Hamilton.

The scam, believed to be run out of Quebec, typically entails con artists posing as grandchildren to get seniors to send money to help them out of an alleged legal jam, like a car accident, while out of town. The con artists use open-end-An annual report presented to the police ed questions, tricking seniors into divulging information such as the names of their grandchildren. Money is then requested and sent through

Dunbar said the recent Canada Revenue year compared to 62 in 2014. The incidents re- Agency and immigration scams also are a major

The CRA scam involves individuals claiming Det. Sgt. Dave Dunbar told the board schemes to be representatives from the Canada Revenue see Awareness pg. 18



| April 30, 2016 | Ancaster Public Works Yard 501 Shaver Rd., Ancaster | COMPOST ONLY 8 am – 12 pm |
|----------------|---|-------------------------------------|
| April 30, 2016 | Dundas Public Works Yard 189 King St. East, Dundas | COMPOST & WOODCHIPS 8 am – 12 pm |
| May 7, 2016 | Joe Sams Leisure Park 752 Centre Rd., Waterdown | COMPOST & WOODCHIPS 8 am – 12 pm |
| May 7, 2016 | Rymal Road Public Works Yard 308 Rymal Rd. East, Hamilton | COMPOST & WOODCHIPS 8 am – 12 pm |
| May 14, 2016 | Rennie/Brampton Public Works Yard 2200 Brampton St., Hamilton | COMPOST & WOODCHIPS 8 am – 12 pm |
| May 14, 2016 | Jones Road Public Works Yard 349 Jones Rd., Stoney Creek | COMPOST & WOODCHIPS 8 am – 12 pm |

The compost and woodchips are for residential use only. They are NOT available for commercial use.

Residents are encouraged to bring a monetary donation in support of the United Way.



United Way Burlington & **Greater Hamilton** waybh.ca

Hamilton

www.hamilton.ca/waste info@hamilton.ca (905) 546-CITY (2489)

Hamilton

| From: | Dave Maunder |
|--------------|---|
| To: | he.s@aquaforbeech.com |
| Subject: | FW: Highway 5 Grindstone Bridge Utility Relocation Class EA - Preferred Alternative |
| Date: | September-26-16 15:41:34 |
| Attachments: | image001.jpg |
| | Grindstone plan V2.pdf |
| | Grindstone sections.pdf |

From: Wang, Winston [mailto:Winston.Wang@hamilton.ca]
Sent: Tuesday, May 10, 2016 3:18 PM
To: 'Mott, Nancy (MNRF)'
Cc: 'Dave Maunder'
Subject: Highway 5 Grindstone Bridge Utility Relocation Class EA - Preferred Alternative

Good Afternoon Nancy,

FYI.....attached is the preferred alternative for Highway 5 Grindstone Creek Bridge Utility Relocation. The City had 2 Public Information Centres (PIC's) already and is now in the process of gathering inputs and comments for the Class EA report writing. So, if you have any other questions or concerns, please let us know.

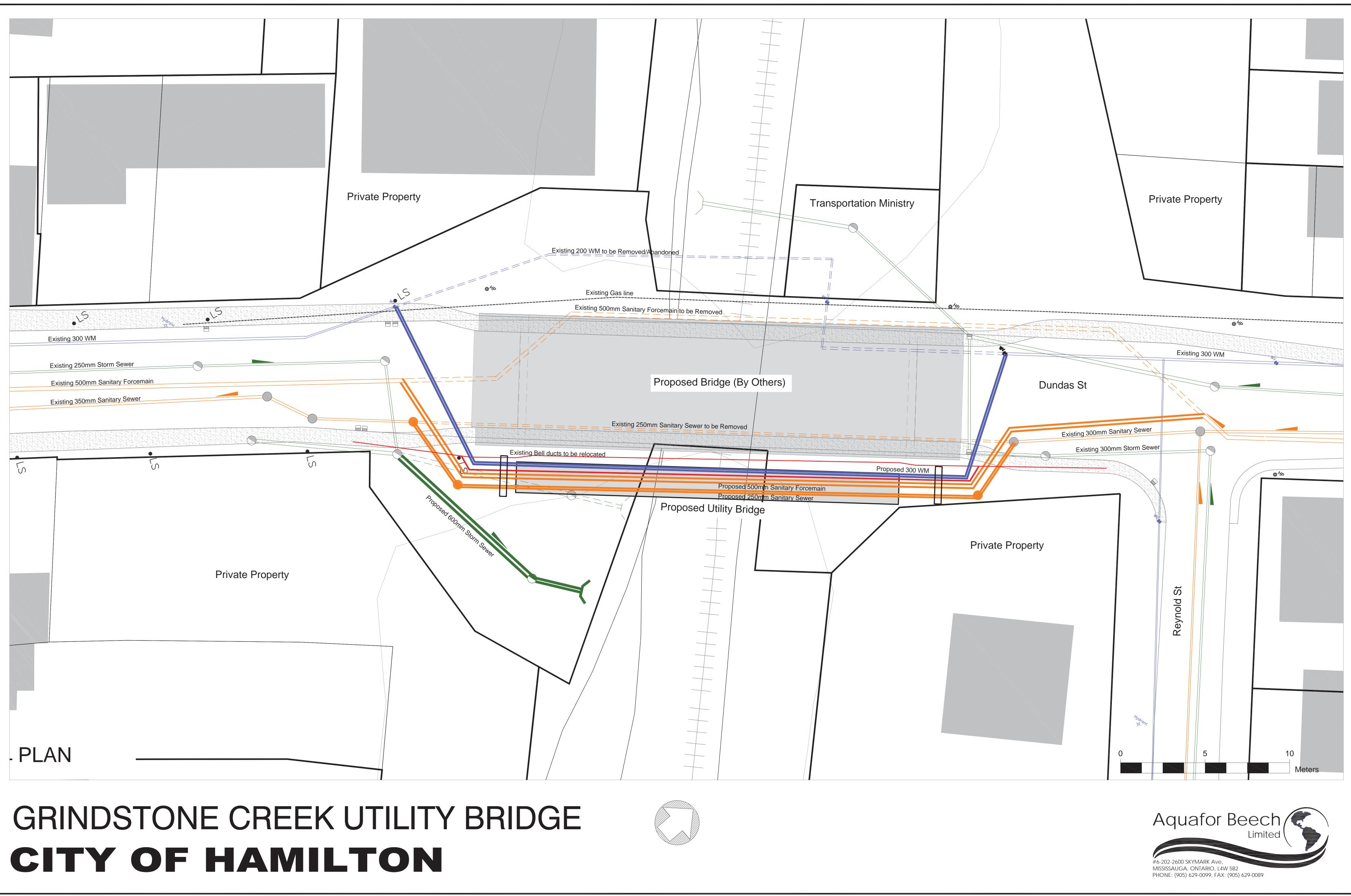
By the way, it is a fact that highway #5 belongs to the Ministry of Transportation of Ontario.

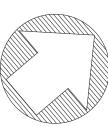
Thanks,



Winston Wang, M.A.Sc., P. Eng.

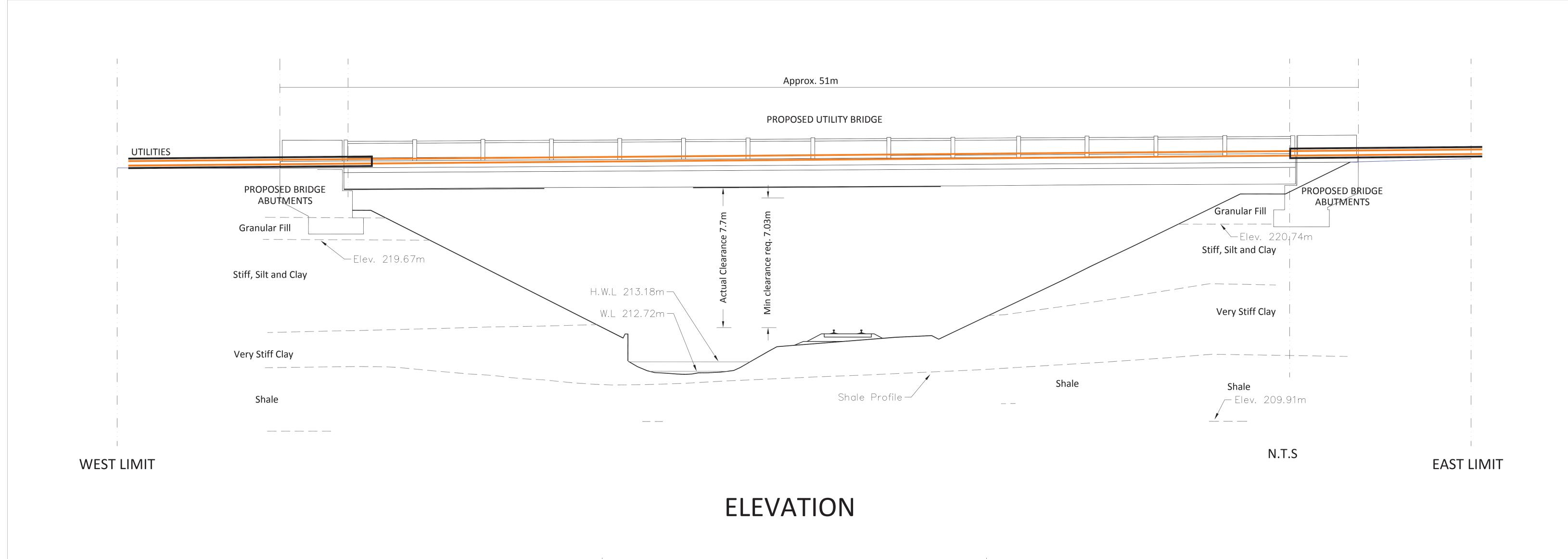
Project Manager, Water & Wastewater Planning Infrastructure Planning & Systems Design City of Hamilton | Public Works Department 77 James Street North, Suite 400 Hamilton, ON L8R 2K3 T: 905.546.2424 ext. 4092 winston.wang@hamilton.ca



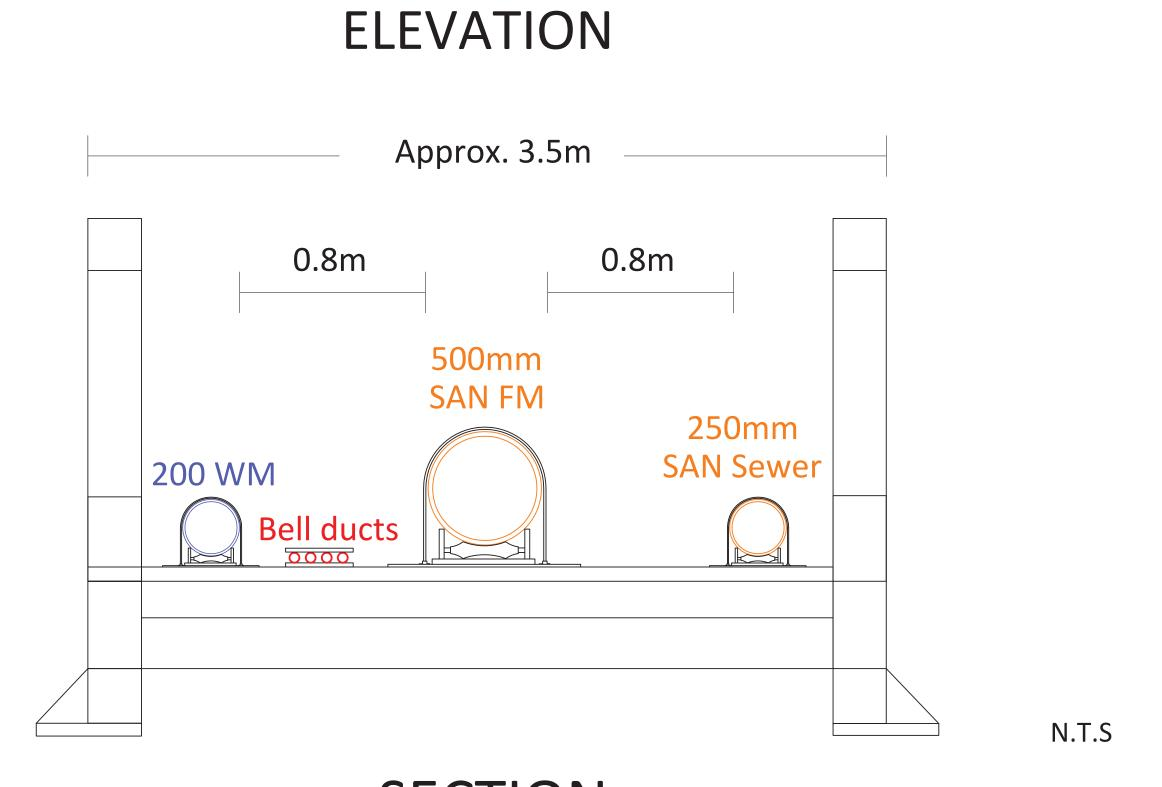


GRINDSTONE CREEK UTILITY BRIDGE CITY OF HAMILTON

SECTION AND ELEVATION



SECTION





| From: | Mott, Nancy (MNRF) |
|--------------|---|
| To: | Wang, Winston |
| Cc: | <u>"Dave Maunder"; Kilian, Martin (MNRF)</u> |
| Subject: | RE: Highway 5 Grindstone Bridge Utility Relocation Class EA - Preferred Alternative |
| Date: | May-12-16 09:39:44 |
| Attachments: | image001.jpg |

Hello:

Thank you for the update. If the proposed works would be undertaken by or on behalf of MTO, then a Development Permit would not likely be required. We request however that prior to construction, you apply for a Development Permit and we can issue a formal Exemption for your records.

Best regards,

Nancy

Nancy Mott, MCIP, RPP Senior Strategic Advisor Niagara Escarpment Commission

Tel: 905-877-8363 Fax: 905-873-7452 Cell: 289-839-0106 Email: nancy.mott@ontario.ca **Please consider the environment before printing this email.**

From: Wang, Winston [mailto:Winston.Wang@hamilton.ca]
Sent: May 10, 2016 3:18 PM
To: Mott, Nancy (MNRF)
Cc: 'Dave Maunder'
Subject: Highway 5 Grindstone Bridge Utility Relocation Class EA - Preferred Alternative

Good Afternoon Nancy,

FYI.....attached is the preferred alternative for Highway 5 Grindstone Creek Bridge Utility Relocation. The City had 2 Public Information Centres (PIC's) already and is now in the process of gathering inputs and comments for the Class EA report writing. So, if you have any other questions or concerns, please let us know.

By the way, it is a fact that highway #5 belongs to the Ministry of Transportation of Ontario.

Thanks,



Winston Wang, M.A.Sc., P. Eng.

Project Manager, Water & Wastewater Planning Infrastructure Planning & Systems Design City of Hamilton | Public Works Department 77 James Street North, Suite 400 Hamilton, ON L8R 2K3 T: 905.546.2424 ext. 4092 winston.wang@hamilton.ca

| From: | Katie Jane Harris |
|--------------|--|
| То: | Wang, Winston |
| Cc: | Dave Maunder (maunder.d@aquaforbeech.com) |
| Subject: | Highway 5 Grindstone Creek Bridge Utility Relocation and Conceptual Design |
| Date: | June-14-16 17:19:26 |
| Attachments: | June 14, 2016 comments (2).pdf |

Good Afternoon,

Please see attached, Conservation Halton's comments regarding the Schedule 'B' EA for the Highway 5 Bridge in Waterdown and its proposed utility relocation.

If you have any questions, please do not hesitate to ask. Best Regards, Katie Jane

Katie Jane Harris, B.E.S. Environmental Planner

Conservation Halton 2596 Britannia Road West, Burlington, ON L7P 0G3 905.336.1158 ext. 2231 | Fax 905.336.7014 | kjharris@hrca.on.ca conservationhalton.ca

Thank you for thinking about the environment before printing this e-mail. If you are not an intended recipient, you must not disclose, copy, or distribute its contents or use them in any way. Please advise the sender immediately and delete this e-mail.



905.336.1158 Fax: 905.336.7014 2596 Britannia Road West Burlington, Ontario L7P 0G3 conservationhalton.ca

Protecting the Natural Environment from Lake to Escarpment

June 14, 2016

Mr. Winston Wang, M. A. Sc. P. Eng. Water & Wastewater Planning City of Hamilton 71 Main Street West Hamilton, ON L8P 4Y5

BY MAIL AND BY EMAIL

Dear. Mr. Wang:

Re: Schedule 'B' Municipal Class Environmental Assessment (EA) Highway 5 Grindstone Creek Bridge Utility Relocation and Conceptual Design Conservation Halton File: MPR 686

Conservation Halton's initial comments provided on November 2, 2015 noted that development within Conservation Halton's regulated area can be restricted and, in some cases, not permitted subject to Conservation Halton's regulatory policies as approved by the Board of Directors. Pursuant to Policy 3.51, Public Infrastructure, it is recognized that certain utilities and services such as watermains, storm and sanitary sewers, natural gas or oil pipelines, hydro and communication corridors, footpaths/trails and transportation links will, from time to time, be required to cross hazardous lands, valleylands, wetlands or shorelines. As such, it must be demonstrated through the EA process that there are no reasonable alternatives.

Staff have reviewed the Public Information Centre #2 Utility Relocation Schedule "B" Class Environmental Assessment Boards, prepared by Aquafor Beech, dated May 3, 2016, as well as the Bridge 451 – Highway 5 East, 120m east of Mill Street South, Ecological Characterization & Natural Heritage Assessment, prepared by Dougan and Associates, dated September 2015, received May 10, 2015 and offer the following comments.

It is understood that the draft EA will be provided for review. The draft EA is to include technical study/studies in order to assess presented alternatives prior to selecting a preferred alternative.

Regulatory Comments under Ontario Regulation 162/06

Staff note that only limited information has been presented at this time, however please see the following comments as they pertain to Conservation Halton's regulatory requirements.

- 1) Staff note that a geotechnical assessment (study) is required for all alternatives to address slope stability and constructability.
- 2) In alternatives where a utility bridge is proposed, the span of the utility bridge is to be based on a geotechnical analysis of slope stability. This will impact bridge span and cost of construction, which may influence the evaluation matrix. The assessment is to consider the proposed utility bridge and future bridge reconstruction. Bridge abutments are to be placed outside of the slope hazard. If this is not feasible, the span is to be maximized to extent possible. Please ensure to provide supporting analysis in the draft EA.
- 3) As discussed in the pre-consultation held on May 10, 2016, the draft EA is to include drawing(s) outlining top of bank, floodplain, and stable slope line (based on input from qualified Professional Geotechnical Engineer).
- 4) Please explain how risks such as spills (pollution) have been considered in the review. The only impact listed is during construction i.e. "construction risks (e.g. deep tunnels)."
- 5) *PIC Boards, pg.* 7: Please note that the condition of the riparian habitat in the vicinity of Bridge 451 is dense and offers excellent thermal mitigation and cover. Conservation Halton staff recommends minimizing any disturbance to the valley and riparian vegetation. The rating in the Evaluation of Alternatives table of "impact on existing vegetation" should be partly based on the estimated area of disturbance as well as any increased public access to the valley system which could degrade the riparian area.
- 6) *PIC Board, pg. 10, Alternative #2*: Verification is required to confirm there is no impact to hydraulics (conveyance and Regulatory flood elevations) at the EA stage.
- 7) *PIC Boards, pg. 10, Alternative #2*: When evaluating the options in the EA please quantify any intrusion into the valley that is required/possible. Additional concerns that should be discuss for each option in the EA include appropriate erosion and sediment control measures, how future maintenance could impact the creek, and staging of the proposed work.

This option increases the number of valley crossings (two bridges) which is not desirable from an aquatic ecology perspective. One piece of infrastructure typically limits the potential area of impact.

8) *PIC Boards, pg. 11, Alternative #3*: The methods proposed to relocate the forcemain and watermain subsurface will need to be clearly stated in the EA and evaluated for potential impacts to the aquatic ecosystem. Any environmental mitigation methods recommended should also be defined.

This option increases the amount of infrastructure in the valley bottom which is not desirable from an aquatic ecology perspective. One piece of infrastructure typically limits the potential area of impact.

- 9) *PIC Boards, pg. 11, Alternative #3*: This alternative may require input from Fluvial Geomorphologist to support any utility crossing under Grindstone Creek, depending on depth of crossings considered.
- 10) *PIC Boards, pg. 12*: 'Impact on Erosion & Flooding' is ranked the same for all alternatives. Ranking should take into consideration:
 - i. Likely relocation of existing storm sewer outfall for Alternative #2; and
 - ii. Potential creek crossing of partial or all utilities for Alternative #3.
- 11) *PIC Boards, pg. 12*: The ranking of the alternatives based on impact on fish and aquatic habitat is expected to change based on the detailed evaluation in the EA. The factors to consider include:
 - Number of separate valley crossings;
 - Area of riparian disturbance;
 - Potential impacts due to accessing the utilities to complete future work;
 - Frequency and potential impact (valley or riparian area disturbance) of maintenance and emergency works;
 - Public access to the valley; and,
 - Mitigation measures recommended and the ease of their implementation.
- 12) *PIC Boards, page 13*: "Ease of Approvals/Potential for delays" is ranked the same for all alternatives. The basis is unclear. Ranking should take into consideration geotechnical requirements associated with each alternative.

Advisory Comments under Hamilton/CH Memorandum of Agreement

- 11) It is noted that a temporary redirection of traffic will be required as part of the proposed alternatives. Staff note with the relocation of traffic to a less urbanized road, there may be the potential for increased wildlife/vehicle collisions. Staff recommend that if mitigation measures are feasible to be implemented to reduce potential indirect impacts to the natural environment, they are considered.
- 12) *PIC Boards, pg. 7*: The Natural Heritage Assessment should also highlight that the bridge is located within the Grindstone Valley Environmentally Significant Area (ESA).
- 13) *PIC Boards, pg.* 7: Based on the review of the Ecological Characterization & Natural Heritage Assessment, staff recommend that bat habitat be assessed as per the Bat and Bat Habitat Surveys of Treed Habitats developed by Guelph District in May 2016.

- 14) *PIC Boards, pg.* 7: Based on the review of the Ecological Characterization & Natural Heritage Assessment, staff would like to know whether the bridge was assessed for nests such as those of cliff swallows?
- 15) Staff advise that mitigation measures to limit the spread of invasive species should be considered during the construction period.

Future Bridge 451 Replacement

Conservation Halton is of the understanding that in the future, the Highway 5 bridge that crosses Grindstone Creek in this location will be replaced. It is expected that at that time, the bridge replacement will be classified as a Schedule A+ EA.

As part of the current Schedule B EA, a geotechnical assessment is required for all alternatives to address slope stability and constructability. It is strongly recommended that during this geotechnical investigation, the future bridge replacement is incorporated into the geotechnical analysis to ensure that a like-for-like replacement is an acceptable approach and will not cause future risk to the structure and/or the public (i.e. stability, flooding, etc.).

Similarly, environmental characterization for this EA should evaluate the bridge and immediate vicinity, as the future bridge replacement has the potential to disturb wildlife using it as a nesting/roosting site, and access for replacement may also disturb habitat/vegetation that is sensitive to the future activities.

Conclusion

In summary, Conservation Halton looks forward to reviewing the Draft EA.

Staff trust the above is of assistance and would be pleased to meet with the Town to discuss our comments, should that be required.

Best Regards,

tate funettand

Katie Jane Harris Environmental Planner

cc: Dave Maunder, Aquafor Beech, via email

Good Afternoon Katie Jane,

The following are the responses to address those concerns raised in Conservation Halton's letter for my project: <u>Highway 5 Grindstone Creek Bridge Utility Relocation and Conceptual Design</u>.

- 1) We do not feel that a geotechnical study is required at the EA stage. We will make note of the requirement and ensure the geotechnical study is completed prior to, or as part of the detail design. The sizing, depth and type of abutments will take into consideration the items noted in HCA's letter.
- 2) See 1) above
- 3) We have requested the flood lines and top of bank. As noted above, the requirement for a stable slope line will be noted in the EA, as will a description as to the type of assessment required.
- 4) We will address in the EA
- 5) Will consider comment
- 6) Will consider comment, based on discussion in meeting the Regional level is well below the bottom of the proposed bridge.
- 7) Will consider comment in EA
- 8) Will consider comment in EA
- 9) Alternative 3 is not being brought forward as the preferred alternative
- 10) Will consider comment in EA
- 11) Factors provided seem too complex for this project but will consider the comment
- 12) See 1), 2) and 3) above
- 13) Advisory comments will be reviewed and incorporated as appropriate

Thanks and have a wonderful day!

Winston Wang, M. A. Sc., P. Eng.

Project Manager, Water & Wastewater Planning

Infrastructure Planning & Systems Design Section

Hamilton Water, Public Works Department, City of Hamilton

77 James Street North, Suite 400, Hamilton, ON L8R 2K3

Tel: 905-546-2424 Ext. 4092 Fax: 905-546-4491 Email: winston.wang@hamilton.ca

This message is solely for the use of the intended recipient(s) named above and may contain privileged and/or confidential information. If you are not the intended recipient(s) or have received this message in error, please be advised that any retransmission, dissemination, distribution, copying, conversion to hard copies, or other use of this information without the express written permission is strictly prohibited and please delete it from your system. Please think of the environment before printing it. Thank you!

From: Katie Jane Harris [mailto:kjharris@hrca.on.ca] Sent: June-14-16 5:19 PM To: Wang, Winston **Cc:** Dave Maunder (maunder.d@aquaforbeech.com) **Subject:** Highway 5 Grindstone Creek Bridge Utility Relocation and Conceptual Design

Good Afternoon,

Please see attached, Conservation Halton's comments regarding the Schedule 'B' EA for the Highway 5 Bridge in Waterdown and its proposed utility relocation.

If you have any questions, please do not hesitate to ask. Best Regards, Katie Jane

Katie Jane Harris, B.E.S. Environmental Planner

Conservation Halton 2596 Britannia Road West, Burlington, ON L7P 0G3 905.336.1158 ext. 2231 | Fax 905.336.7014 | kjharris@hrca.on.ca conservationhalton.ca

Thank you for thinking about the environment before printing this e-mail. If you are not an intended recipient, you must not disclose, copy, or distribute its contents or use them in any way. Please advise the sender immediately and delete this e-mail.

| From: | Dave Maunder |
|----------|--|
| To: | he.s@aquaforbeech.com |
| Subject: | FW: Highway 5 Grindstone Creek Bridge Utility Relocation and Conceptual Design |
| Date: | September-26-16 14:06:17 |

From: Katie Jane Harris [mailto:kjharris@hrca.on.ca]
Sent: Wednesday, July 6, 2016 12:27 PM
To: Wang, Winston
Cc: 'Dave Maunder (maunder.d@aquaforbeech.com)'
Subject: RE: Highway 5 Grindstone Creek Bridge Utility Relocation and Conceptual Design

Good Afternoon Winston,

The technical review team have had an opportunity to review the concise response provided by the City relating to our comment letter dated June 14, 2016 and offer the following:

Should the City choose to defer a geotechnical study to detailed design:

- Conservation Halton is of the opinion that it is in the City's best interest to complete a Geotechnical Study at the Environmental Assessment stage, in order to confirm the preferred alternative and understand the requirements for the bridge span as well as the costs associated with construction. A similar/like-for-like span may not be appropriate;
- Based on information provided to date, Conservation Halton cannot advise whether or not we will be in a position to issue a permit for the proposed works;
- Conservation Halton needs a commitment that comments will be addressed appropriately at detailed design, with the understanding that modifications to select the preferred alternative and/or design may be required based on the outcome(s) of the Geotechnical Study in order to meet Regulatory requirements. (This may or may not lead to re-opening of the EA.)

Similarly, while a good deal of the City's responses noted that the comment "would be considered in the EA", staff would like to reiterate that all environmental factors (both terrestrial and aquatic) as well as hazards should be properly assessed prior to selecting a preferred approach.

With that in mind, a staking of the physical top of bank will be required in associated with the geotechnical assessment – a reference point is required to identify where the stable top of bank is in relation to the physical, and as per CH policy, "physical top of bank will be established in the field in conjunction with Conservation Halton staff". When the City is ready, please contact me and I will attend on site with the City's retained Ontario Land Surveyor to complete that task.

I trust the above provides the direction the City was seeking. If you have any questions, please do not hesitate to contact me. Best Regards, Katie Jane

Katie Jane Harris, B.E.S.

From: Wang, Winston [mailto:Winston.Wang@hamilton.ca]
Sent: July-06-16 9:46 AM
To: Katie Jane Harris
Cc: 'Dave Maunder (maunder.d@aquaforbeech.com)'
Subject: RE: Highway 5 Grindstone Creek Bridge Utility Relocation and Conceptual Design

Good Morning Katie Jane,

Please confirm item 1) below regarding the need for a geotechnical study as both the City and Aquafor Beech Ltd are in the opinion that this should be "completed prior to, or as a component of the detailed design".

Thank you,

Winston Wang, M. A. Sc., P. Eng. Project Manager, Water & Wastewater Planning Infrastructure Planning & Systems Design Section Hamilton Water, Public Works Department, City of Hamilton 77 James Street North, Suite 400, Hamilton, ON L8R 2K3 Tel: 905-546-2424 Ext. 4092 Fax: 905-546-4491 Email: winston.wang@hamilton.ca

This message is solely for the use of the intended recipient(s) named above and may contain privileged and/or confidential information. If you are not the intended recipient(s) or have received this message in error, please be advised that any retransmission, dissemination, distribution, copying, conversion to hard copies, or other use of this information without the express written permission is strictly prohibited and please delete it from your system. Please think of the environment before printing it. Thank you!

From: Wang, Winston
Sent: June-20-16 1:35 PM
To: 'Katie Jane Harris'
Cc: Dave Maunder (maunder.d@aquaforbeech.com)
Subject: RE: Highway 5 Grindstone Creek Bridge Utility Relocation and Conceptual Design

Good Afternoon Katie Jane,

The following are the responses to address those concerns raised in Conservation Halton's letter for my project: <u>Highway 5 Grindstone Creek Bridge Utility Relocation and Conceptual Design</u>.

- We do not feel that a geotechnical study is required at the EA stage. We will make note of the requirement and ensure the geotechnical study is completed prior to, or as part of the detail design. The sizing, depth and type of abutments will take into consideration the items noted in HCA's letter.
- 2) See 1) above
- 3) We have requested the flood lines and top of bank. As noted above, the requirement for a

stable slope line will be noted in the EA, as will a description as to the type of assessment required.

- 4) We will address in the EA
- 5) Will consider comment
- 6) Will consider comment, based on discussion in meeting the Regional level is well below the bottom of the proposed bridge.
- 7) Will consider comment in EA
- 8) Will consider comment in EA
- 9) Alternative 3 is not being brought forward as the preferred alternative
- 10) Will consider comment in EA
- 11) Factors provided seem too complex for this project but will consider the comment
- 12) See 1), 2) and 3) above
- 13) Advisory comments will be reviewed and incorporated as appropriate

Thanks and have a wonderful day!

Winston Wang, M. A. Sc., P. Eng.

Project Manager, Water & Wastewater Planning
Infrastructure Planning & Systems Design Section
Hamilton Water, Public Works Department, City of Hamilton
77 James Street North, Suite 400, Hamilton, ON L8R 2K3
Tel: 905-546-2424 Ext. 4092 Fax: 905-546-4491 Email: <u>winston.wang@hamilton.ca</u>

This message is solely for the use of the intended recipient(s) named above and may contain privileged and/or confidential information. If you are not the intended recipient(s) or have received this message in error, please be advised that any retransmission, dissemination, distribution, copying, conversion to hard copies, or other use of this information without the express written permission is strictly prohibited and please delete it from your system. Please think of the environment before printing it. Thank you!

From: Katie Jane Harris [mailto:kjharris@hrca.on.ca]
Sent: June-14-16 5:19 PM
To: Wang, Winston
Cc: Dave Maunder (maunder.d@aquaforbeech.com)
Subject: Highway 5 Grindstone Creek Bridge Utility Relocation and Conceptual Design

Good Afternoon,

Please see attached, Conservation Halton's comments regarding the Schedule 'B' EA for the Highway 5 Bridge in Waterdown and its proposed utility relocation.

If you have any questions, please do not hesitate to ask. Best Regards, Katie Jane

Katie Jane Harris, B.E.S. Environmental Planner

Conservation Halton 2596 Britannia Road West, Burlington, ON L7P 0G3 905.336.1158 ext. 2231 | Fax 905.336.7014 | <u>kjharris@hrca.on.ca</u> conservationhalton.ca

| From: | Wang, Winston |
|----------|-----------------------|
| To: | "Dave Maunder" |
| Subject: | FW: PIC _ Envelopes |
| Date: | August-22-16 14:02:14 |

Dave: could you please prepare the image of the envelope, which was sent door-to-door to residents within 200 m radius around the bridge, as an example of notification in the **EA Report Appendix**?

Winston Wang, M. A. Sc., P. Eng.

Project Manager, Water & Wastewater Planning Infrastructure Planning & Systems Design Section Hamilton Water, Public Works Department, City of Hamilton 77 James Street North, Suite 400, Hamilton, ON L8R 2K3 Tel: 905-546-2424 Ext. 4092 Fax: 905-546-4491 Email: <u>winston.wang@hamilton.ca</u>

This message is solely for the use of the intended recipient(s) named above and may contain privileged and/or confidential information. If you are not the intended recipient(s) or have received this message in error, please be advised that any retransmission, dissemination, distribution, copying, conversion to hard copies, or other use of this information without the express written permission is strictly prohibited and please delete it from your system. Please think of the environment before printing it. Thank you!

From: Dave Maunder [mailto:maunder.d@aquaforbeech.com] Sent: April-20-16 3:00 PM To: Wang, Winston Cc: denich.c@aquaforbeech.com Subject: RE: PIC _ Envelopes

Thanks

From: Wang, Winston [mailto:Winston.Wang@hamilton.ca]
Sent: April-20-16 2:58 PM
To: 'Dave Maunder'
Cc: denich.c@aquaforbeech.com
Subject: RE: PIC _ Envelopes

Sounds good; but with Sharon's suggestion to put their names, along with the addresses, the owners/tenants will be more likely to open them. So I will try to get those names with each address for you tomorrow.

From: Dave Maunder [mailto:maunder.d@aquaforbeech.com] Sent: April-20-16 2:49 PM To: Wang, Winston Cc: denich.c@aquaforbeech.com Subject: PIC _ Envelopes

Winston, for the hand delivered notices I would put the City logo on the front of the envelope with the following;

Public Open House Grindstone Creek Bridge Utility Bridge May 3,2016 Please refer to contents inside Please confirm acceptance. We will then prepare s





Highway 5 – Grindstone Creek Bridge Utility Relocation Class Environmental Assessment and Conceptual Design

Appendix D – 16

Public Information Centre #2

Public Communications

April 2016

| From: | |
|--------------|---|
| То: | Wang, Winston |
| Subject: | RE: Notice of Public Information Centre 2 for Highway 5 Grindstone Bridge Utility Relocation Class EA and Conceptual Design |
| Date: | April-08-16 17:10:17 |
| Attachments: | image001.jpg |
| | Notification of PIC 2-signed.pdf |

Hi Winston,

Completed form attached. Thanks,

From: Wang, Winston [mailto:Winston.Wang@hamilton.ca]
Sent: April-05-16 3:34 PM
Cc: 'Dave Maunder' <maunder.d@aquaforbeech.com>
Subject: Notice of Public Information Centre 2 for Highway 5 Grindstone Bridge Utility Relocation Class EA and Conceptual Design

To Whom It May Concern,

As you have been notified earlier, the City of Hamilton has initiated a Schedule 'B' Municipal Class Environmental Assessment (Class EA) study for the Highway 5 Grindstone Creek Bridge Utility Relocation and Conceptual Design. The purpose of this Class EA is to identify and evaluate the alternative solutions to permit the replacement and potential relocation of existing water, wastewater, hydro and telecommunications utilities as part of future bridge replacement activities.

I have enclosed for your information a copy of the second Notice of Public Information Centre (PIC), which will appear in **Flamborough Review** on **April 21 and April 28, 2016**. If you or your office has any comments or input regarding this project, we invite you to complete and return the attached Response Form by **May 6, 2016**.

Thanks,



Winston Wang, M.A.Sc., P. Eng. Project Manager, Water & Wastewater Planning


Infrastructure Planning & Systems Design City of Hamilton | Public Works Department 77 James Street North, Suite 400 Hamilton, ON L8R 2K3 T: 905.546.2424 ext. 4092



Highway 5 Grindstone Creek Bridge Utility Relocation Schedule "B" Class Environmental Study

Project Background

The City of Hamilton has initiated a Schedule 'B' Class Environmental Assessment (EA) study for the Highway 5 Grindstone Creek Utility Relocation and Conceptual design. The purpose of this Class EA is to identify and evaluate the alternative solutions to permit the replacement and potential relocation of existing water, wastewater, hydro and telecommunications utilities to facilitate future bridge replacement activities. This study includes public, First Nations and Aboriginal People, and review agency consultation, evaluation of alternatives, assessment of the impacts of the proposed works, and identification of measures to mitigate any adverse impacts. Upon completion of the study a project File documenting the planning and decision making process followed, will be prepared and made available for public review.



The Study Process

This Study will follow the planning and design process as defined in the *Municipal Engineers Association Municipal Class Environmental Assessment document (October 2000, as amended in 2007 & 2011).*

Public Information Centre (PIC) No. 2

Two (2) PIC sessions will be held in association with this Study. PIC No. 2 will present the evaluation of the alternative solutions and identify recommended solutions and is scheduled for:

| Date: | May 3, 2016 |
|-----------|--------------------------|
| Time: | 6:00 pm to 8:00 pm |
| Location: | Knox Presbyterian Church |
| | 80 Mill Street North, |
| | Waterdown, ON L0R 2H0 |

We would like to hear from you

We are interested in hearing any comments or concerns you may have with respect to this study. Comments received through the course of the study will be considered in selecting the preferred solution. Information will be collected in accordance with the Municipal Freedom of Information and Protection of Privacy Act. With the exception of personal information, all comments will be become part of the public record. If you would like more information or would like to be placed on the Study mailing list, please contact:

Winston Wang, M. A. Sc., P. Eng. Project Manager

City of Hamilton 77 James Street North, Suite 400 Hamilton, ON L8R 2K3 Phone: 905-546-2424 ext. 4092 Fax: 905-546-4491 Email: Winston.Wang@hamilton.ca

Please contact the Project Manager regarding disability accomodation requirements.

This Notice Issued April 21 and April 28, 2016.



RESPONSE FORM City of Hamilton Municipal Class Environmental Assessment Study Highway 5 Grindstone Creek Bridge Utility Relocation And Conceptual Design

| 1. | Contact Name: | |
|----|-------------------------|--------------|
| 2. | Ministry/Agency/Office: | |
| 3. | Address: | |
| | Waterdown | Postal Code: |
| | Phone No.: | |
| | Email: | |

4. Please note specific comments and/or concerns (please attach additional sheets if necessary):

I understand that the bridge replacement will not occur until such time as the other

road improvements in Waterdown have been completed (i.e. N-S and E-W corridors)

Based on the information provided on the City website, the projected construction

completion dates range up to 2020 and "unknown". Can you please confirm

whether the Dundas Street bridge replacement can be delayed until 2020 or longer?

5. Do you wish to be notified for continued involvement in the project process, up to and including project implementation? Yes X No

Signature

Date April 8th, 2016

Please return this form to:

Winston Wang, M. A. Sc., P. Eng. Project Manager City of Hamilton 77 James Street North, Suite 400 Hamilton, ON L8R 2K3

 Phone:
 905-546-2424 ext. 4092

 Fax:
 905-546-4491

 Email:
 Winston.Wang@hamilton.ca

| From: | |
|--------------|-----------------------|
| To: | Wang, Winston |
| Subject: | May 3rd - Knox Church |
| Date: | April-12-16 10:44:46 |
| Attachments: | <u>001.jpg</u> |
| | |

Please accept our registration.

| Har | milton RESPONSE FORM City of Hamilton Municipal Class Environmental Assessment Study Highway 5 Grindstone Creek Bridge Utility Relocation And Conceptual Design |
|-------|---|
| 1. | Contact Name: |
| 2. | Ministry/Agency/Office: |
| 3. | Address: |
| | WATERDOWN Postal Code: |
| | Phone No.: |
| | Email: |
| 4. | Please note specific comments and/or concerns (please attach additional sheets if necessary): |
| | |
| | |
| | |
| | |
| | |
| 5. | Do you wish to be notified for continued involvement in the project process, up to and including project implementation? Yes No |
| Signa | Date ARIL 5/2016 |
| Pleas | se return this form to: |
| | Winston Wang, M. A. Sc., P. Eng. Project Manager City of Hamilton 77 James Street North, Suite 400 Hamilton, ON L8R 2K3 |
| | Phone: 905-546-2424 ext. 4092 Fax: 905-546-4491 Email: <u>Winston.Wang@hamilton.ca</u> |

Thank you for your participation in this study.

| From: | |
|----------|---|
| To: | Wang, Winston |
| Subject: | Re: Hwy 5 Grindstone Creek Bridge Utility Relocation, sch B class env study |
| Date: | April-27-16 11:20:57 |

Thank you for the speedy response

Sent from my iPad

> On Apr 27, 2016, at 10:52 AM, Wang, Winston < Winston.Wang@hamilton.ca> wrote:

> > Hi

>

> Yes, the previous PIC display boards are available at the following link to the project information. The latest PIC boards will be uploaded after May 3. In addition, we will put you on the Study Mailing List

>

> https://www.hamilton.ca/city-planning/master-plans-class-eas/highway-5-grindstone-creek-utility-relocation

> If you have any further questions, please let me know.

>

> Regards,

>

> Winston Wang, M. A. Sc., P. Eng.

> Project Manager, Water & Wastewater Planning

> Infrastructure Planning & Systems Design Section

> Hamilton Water, Public Works Department, City of Hamilton

> 77 James Street North, Suite 400, Hamilton, ON L8R 2K3

> Tel: 905-546-2424 Ext. 4092 Fax: 905-546-4491 Email: winston.wang@hamilton.ca

>

> This message is solely for the use of the intended recipient(s) named above and may contain privileged and/or confidential information. If you are not the intended recipient(s) or have received this message in error, please be advised that any retransmission, dissemination, distribution, copying, conversion to hard copies, or other use of this information without the express written permission is strictly prohibited and please delete it from your system. Please think of the environment before printing it. Thank you!

>

>

> ----- Original Message-----

> From:

> Sent: April-27-16 10:42 AM

> To: Wang, Winston

> Subject: Hwy 5 Grindstone Creek Bridge Utility Relocation, sch B class env study

>

> Dear sir

>

> Re notice of Public Open House May 3, 2016 - April 21, 2016

>

> We will be out of the country that day, will information being presented be available for review on a website?


>

> Please place us on the Study Mailing List

>

> > > >

>



> Sent from my iPad