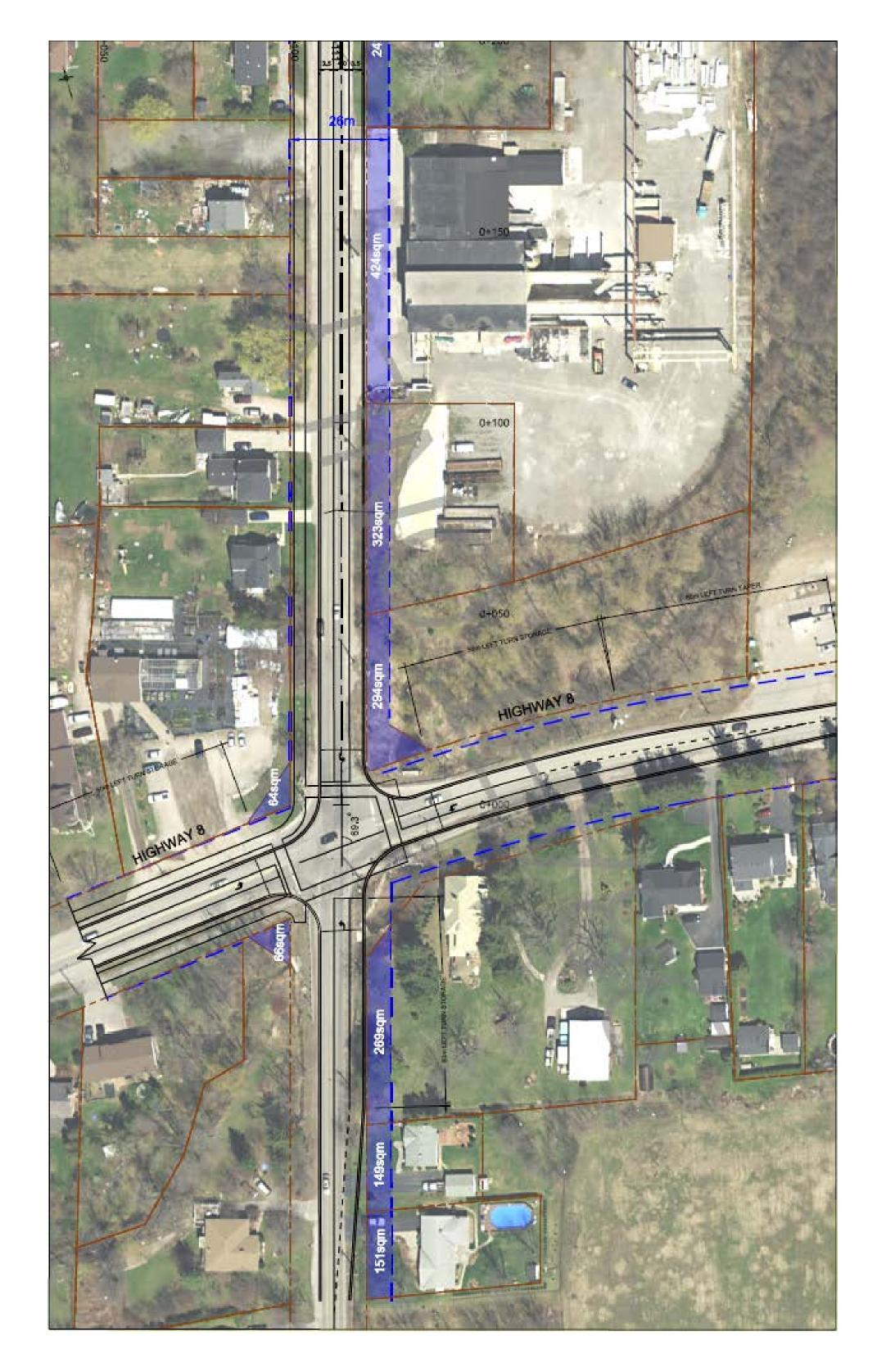
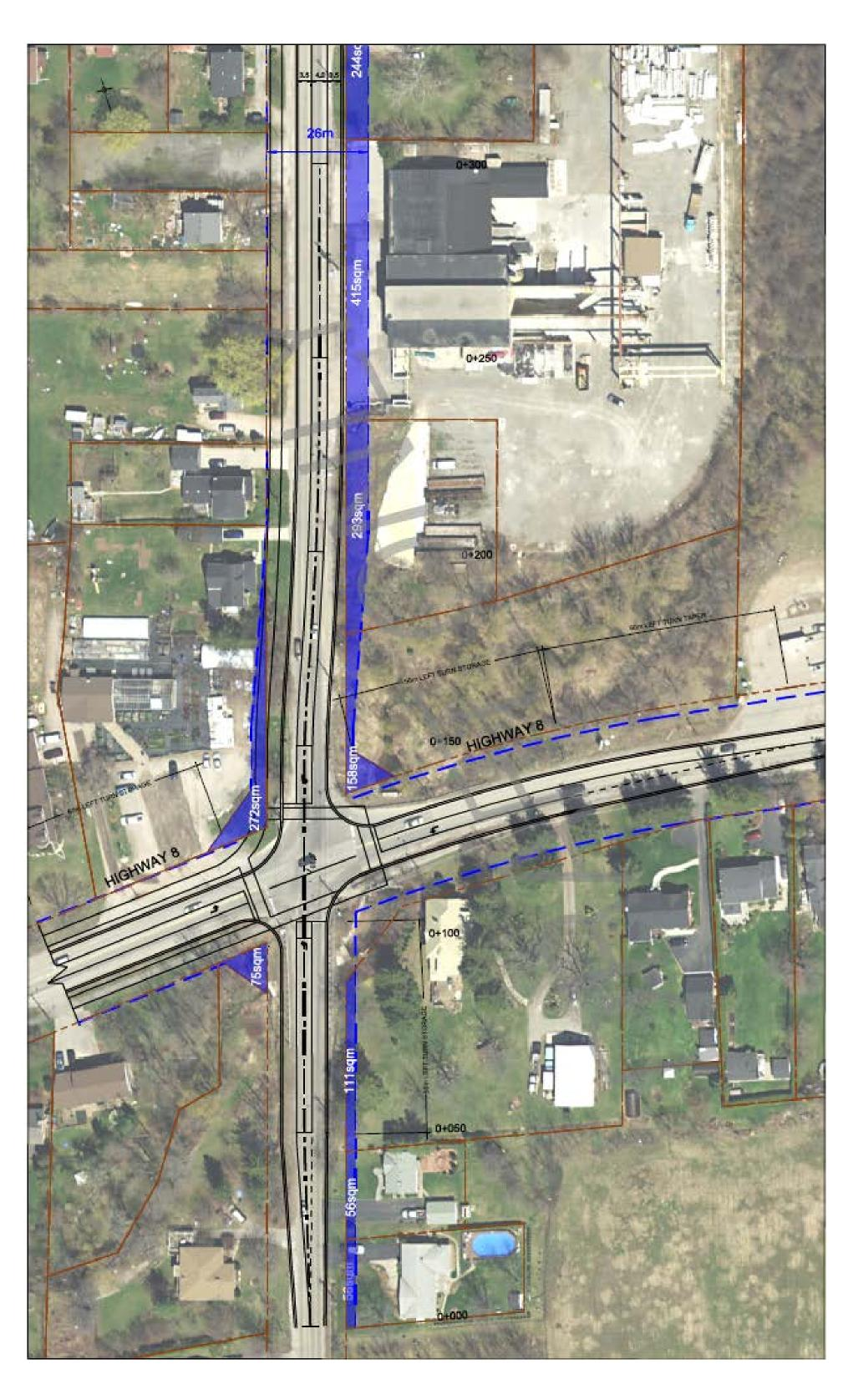
## Fifty Road and Highway 8 Intersection Options

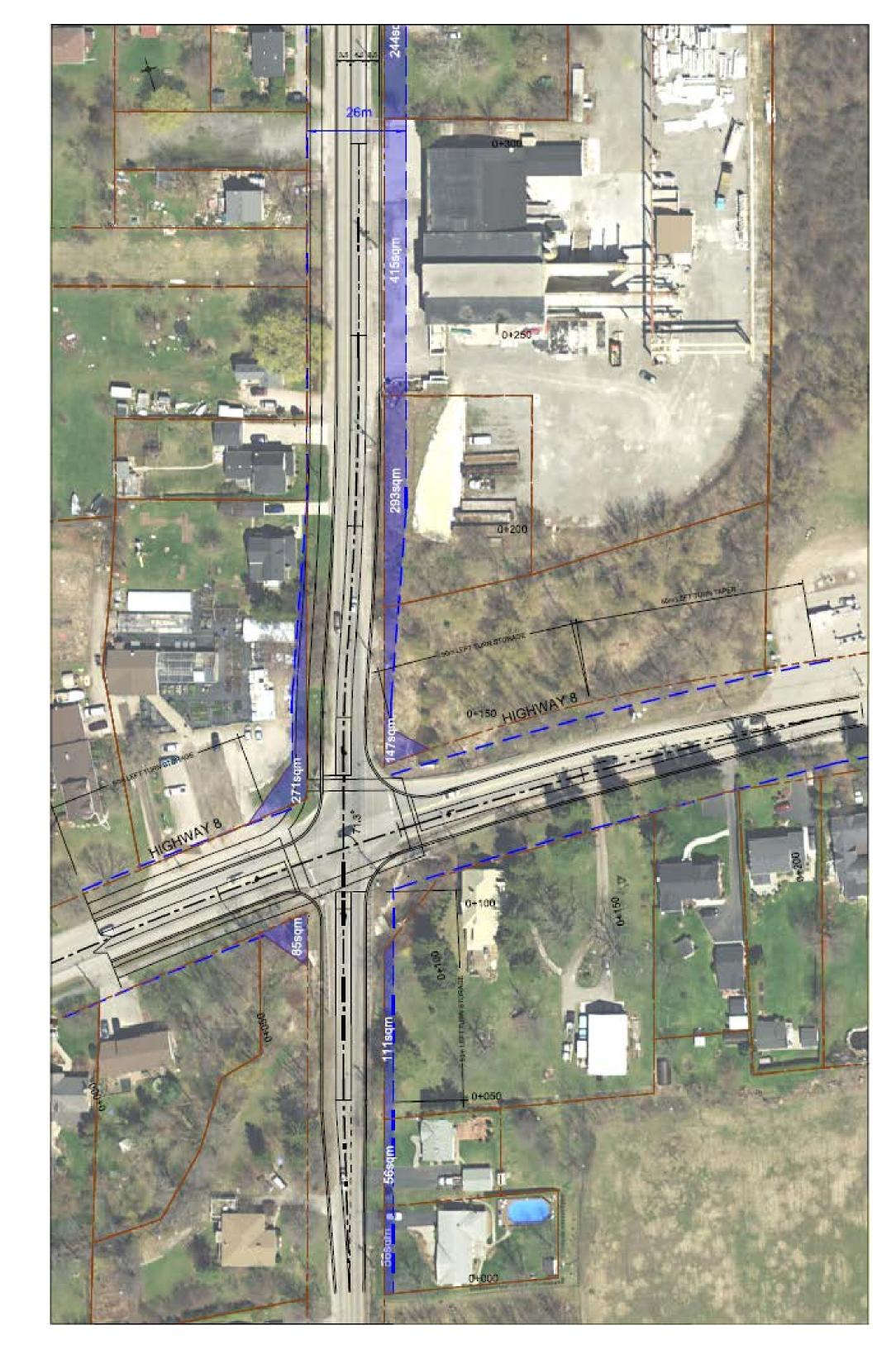
Date: June 17th, 2021



Alternative 1 (excerpt) - Shifting to the East



Alternative 2 (excerpt) - Shifted 4 m to the West



Alternative 3 (excerpt) - Shifting 4 m to the West and Shifting to the South



**Municipal Class Environmental Assessment** 

Fifty Road and Highway 8 Intersection Evaluation			on Street and Fifty Road Phase 3 & 4 CN Rail Crossing Phase 1 & 2 Date: June 17 <sup>th</sup> , 2021	
Category and Criteria	Alternative 1: Shifting to the East	Alternative 2: Shifted 4 m to the West	Alternative 3: Shifting 4 m to the West and Shifting to the South	
	<ul> <li>Minor impact on wetlands on the northeast quadrant</li> <li>Minor impact on wetlands on the southwest quadrant</li> </ul>	Lower impact on wetlands than Alternative 1	<ul> <li>Lower impact on wetlands than Alternative 1 and 2</li> </ul>	

 Impacts to properties in all three quadrants: Impacts to properties in all four quadrants northeast, southeast, southwest One property impacted northwest corner of Highway Impacts to properties in all four quadrants One property impacted northwest corner of Social/ 8 and Barton Street Total property impact: 6242 sqm Cultural

Highway 8 and Barton Street Total property impact: 6244 sqm Total property impact: 6443 sqm

**Environment** 

 Mid-high cost due to property impacts High cost due to potential culvert extension Mid-high cost due to property impacts **Financial** 

 Intersection skew angle: 69.3 degrees Improved intersection skew angle: 71.3 degrees Intersection skew angle: 69.3 degrees **Engineering** -

**Transportation**  An extension of existing culvert couth of Highway 8 Culvert extension may not be required Culvert extension may not be required

may be required Engineering – Other

**Growth Management Division** Planning and Economic Development Department **PREFERRED LEAST** MORE MOST www.hamilton.ca Hamilton **ALTERNATIVE PREFERRED** PREFERRED **PREFERRED** 

## Fifty Road and Highway 8 Preferred Intersection

Date: June 17<sup>th</sup>, 2021

The alternative alignments for the Fifty Road and Highway 8 intersection was analyzed based on natural and social environment and financial and engineering considerations. Alternative 3 (Shifting 4 m to the West and Shifting to the South) was selected as the preliminary preferred alignment due to a number of advantages compared to the other alternatives.

A summary of the key impacts and benefits of Alternative 3 is provided below:



Improved Intersection Skew Angle



Extension of the existing culvert (south of Highway 8, along Fifty Road) may not be required

The roll plan of the preferred alignment is located on the project website - engage.hamilton.ca/bartonfiftyea