DRAFT Rural Hamilton Official Plan Amendment No.

The following text, together with Appendix "A" – Appendix "M" inclusive, attached hereto, constitutes Official Plan Amendment No. ____ to the Rural Hamilton Official Plan.

1.0 Purpose and Effect:

The purpose and effect of this Amendment is to implement an expansion of the City of Hamilton's Urban Boundary and to establish site specific policy for the White Church Urban Expansion Area.

2.0 Location:

The lands affected by this Amendment are currently shown as "Agriculture", "Rural" and "Open Space" on all Schedules of the Rural Hamilton Official Plan and are bounded by Airport Road East to the North, Miles Road to the East, White Church Road East to the South and Upper James Street to the West.

3.0 Basis:

The basis for permitting this Amendment is:

- The proposed Urban Boundary Expansion Area, consistent with the Provincial Planning Statement, and in conformity with the City's Draft Framework for Processing and Evaluating Urban Boundary Expansion Applications reflects the results of a complete and comprehensive assessment of the implications of the proposal against municipal land use priorities;
- The proposed Urban Boundary Expansion Area supports an appropriate range and mix of land uses to accommodate the City's projected population growth and allow for the creation of a complete community; and,
- The proposed Urban Boundary Expansion Area is compatible with the planned and existing development in the immediate area.

4.0 Actual Changes:

4.1 Map

- 4.1.1 That Volume 1: Schedule B Natural Heritage System of the UHOP is modified to remove the subject property from the Rural Boundary as Illustrated in Appendix A.
- 4.1.2 That Volume 1: Schedule B-1 Detailed NH Features Life Science ANSI of the RHOP is modified to remove the subject property from the Rural Boundary as Illustrated in Appendix B.
- 4.1.3 That Volume 1: Schedule B-2 Detailed NH Features Significant Woodlands of the RHOP is modified to remove the subject property from the Rural Boundary as Illustrated in Appendix C.
- 4.1.4 That Volume 1: Schedule B-3 Detailed NH Features Alvar and Tallgrass Prairie of the RHOP is modified to remove the subject property from the Rural Boundary as Illustrated in Appendix D.

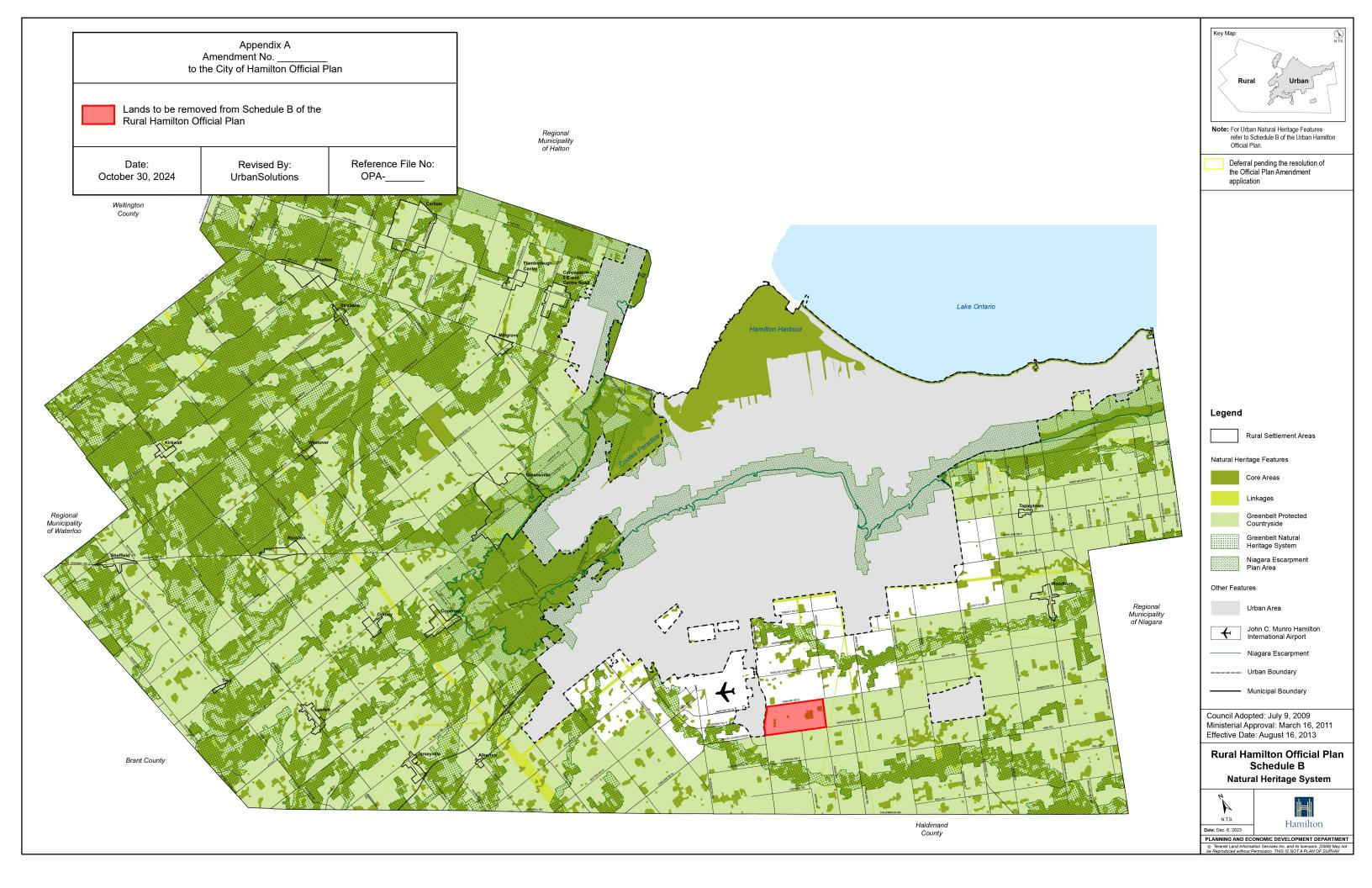
- 4.1.5 That Volume 1: Schedule B-4 Detailed NH Features Wetlands of the RHOP is modified to remove the subject property from the Rural Boundary as Illustrated in Appendix E.
- 4.1.6 That Volume 1: Schedule B-5 Detailed NH Features Lakes and Littoral Zones of the RHOP is modified to remove the subject property from the Rural Boundary as Illustrated in Appendix F.
- 4.1.7 That Volume 1: Schedule B-6 Detailed NH Features Environmentally Significant Areas of the RHOP is modified to remove the subject property from the Rural Boundary as Illustrated in Appendix G.
- 4.1.8 That Volume 1: Schedule B-7 Detailed NH Features Local Natural Area Earth Science ANSI of the RHOP is modified to remove the subject property from the Rural Boundary as Illustrated in Appendix H.
- 4.1.9 That Volume 1: Schedule B-8 Detailed NH Features Streams of the RHOP is modified to remove the subject property from the Rural Boundary as Illustrated in Appendix I.
- 4.1.10 That Volume 1: Schedule C Rural Functional Road Classification of the RHOP is modified to remove the subject property from the Rural Boundary as Illustrated in Appendix J.
- 4.1.11 That Volume Schedule D Rural Land Use Designations of the RHOP is amended to remove the subject property from the Rural Boundary as illustrated in Appendix K.
- 4.1.12 That Volume 1: Schedule F Airport Influence Area of the RHOP is amended to remove the subject property from the Rural Boundary as illustrated in Appendix L.
- 4.1.13 That Volume 1: Schedule G Source Protection Vulnerable Areas of the RHOP is amended to remove the subject property from the Rural Boundary as illustrated in Appendix M.

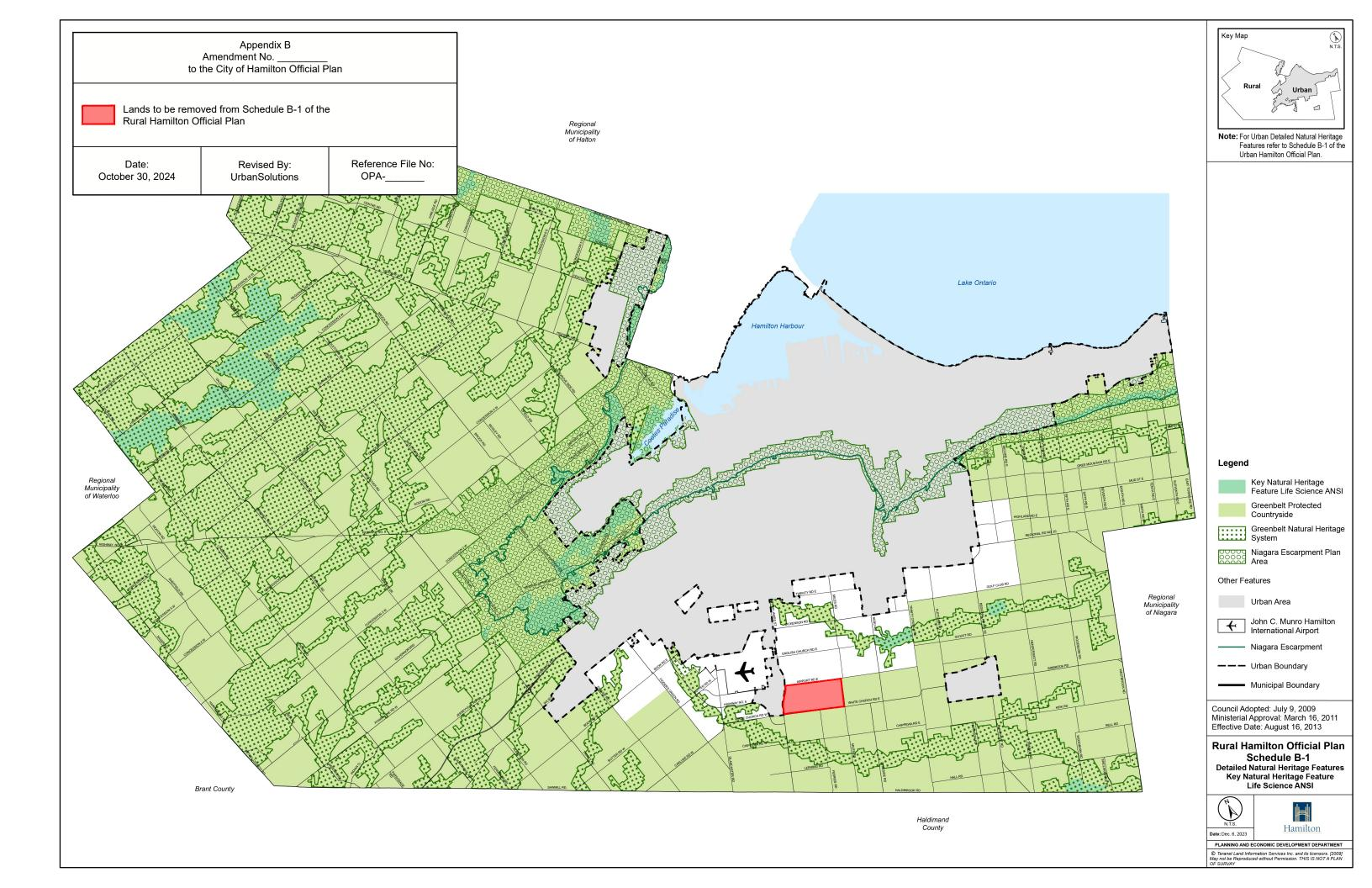
5.0 Implementation:

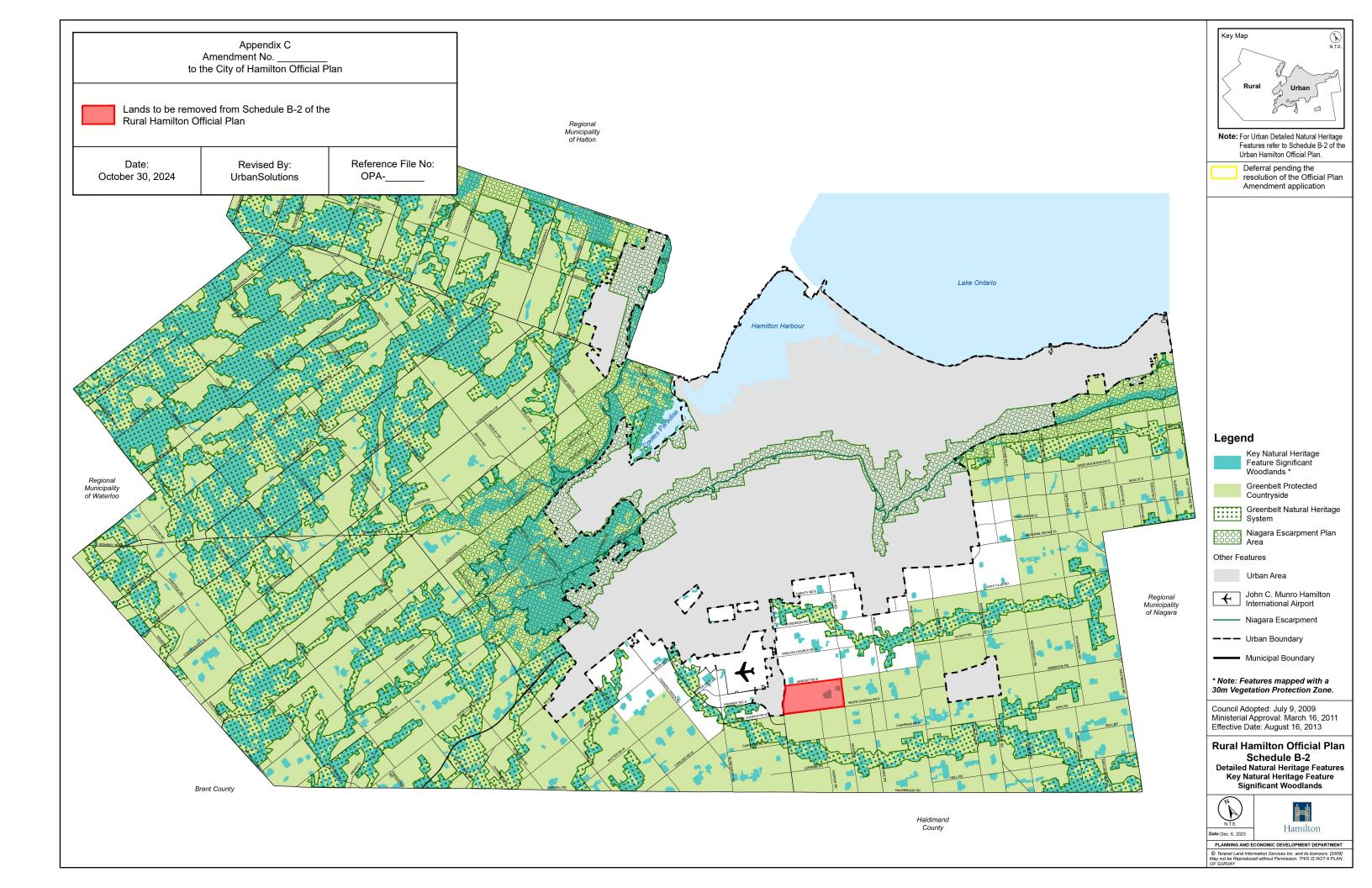
Mayor


The policy framework established by this amendment and an implementing Official Plan Amendment t establish a Secondary Plan for the White Church Urban Expansion Area will give effect to this Amendment	
This Official Plan Amendment is Schedule "2025.	1" to By-Law No, passed on the day of
 A. Horwath	A. Holland

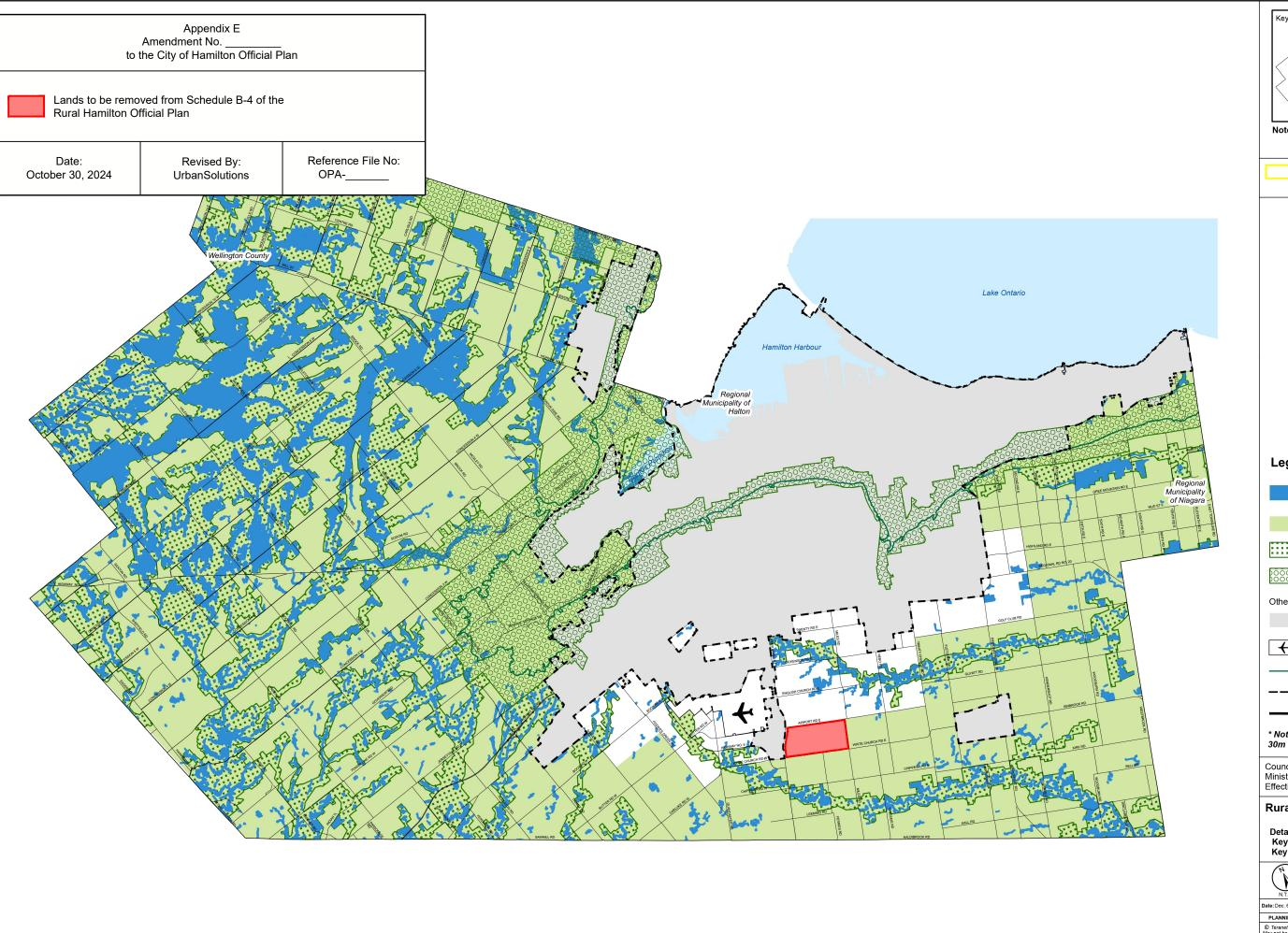
Clerk

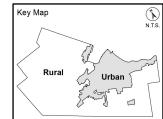












Note: For Urban Detailed Natural Heritage Features refer to Schedule B-4 of the Urban Hamilton Official Plan.



Deferral pending the resolution of the Official Plan Amendment application

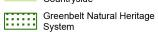
Legend

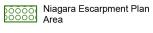


Key Natural Heritage and Key Hydrologic Feature Wetlands *



Greenbelt Protected Countryside







Urban Area



John C. Munro Hamilton
International Airport

Niagara Escarpment

——— Urban Boundary



* Note: Features mapped with a 30m Vegetation Protection Zone.

Council Adopted: July 9, 2009 Ministerial Approval: March 16, 2011 Effective Date: August 16, 2013

Rural Hamilton Official Plan Schedule B-4

Detailed Natural Heritage Features Key Natural Heritage Feature and Key Hydrologic Feature Wetlands





Date: Dec. 6, 2023

PLANNING AND ECONOMIC DEVELOPMENT DEPARTMENT © Teranet Land Information Services Inc. and its licensors. [2009] May not be Reproduced without Permission. THIS IS NOT A PLAN

